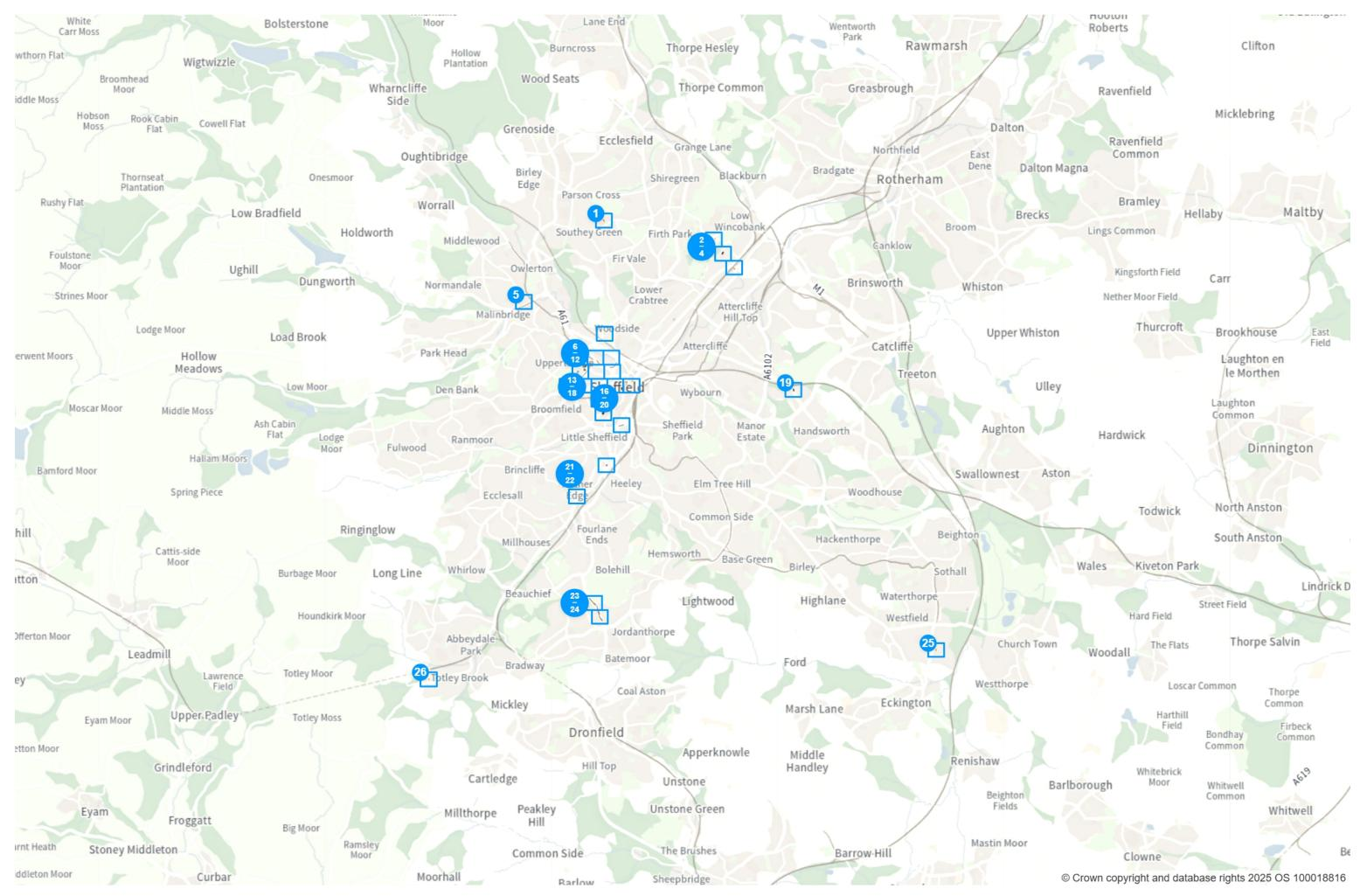
Sheffield: TRO 26



Static Order Guide

Map page indicator

Shows current map number against total and indicates if the legend is split over multiple pages eg. 2a, 2b, 2c

Change type

Indicates whether restrictions have been Added, Modified or Removed

Coloured spots

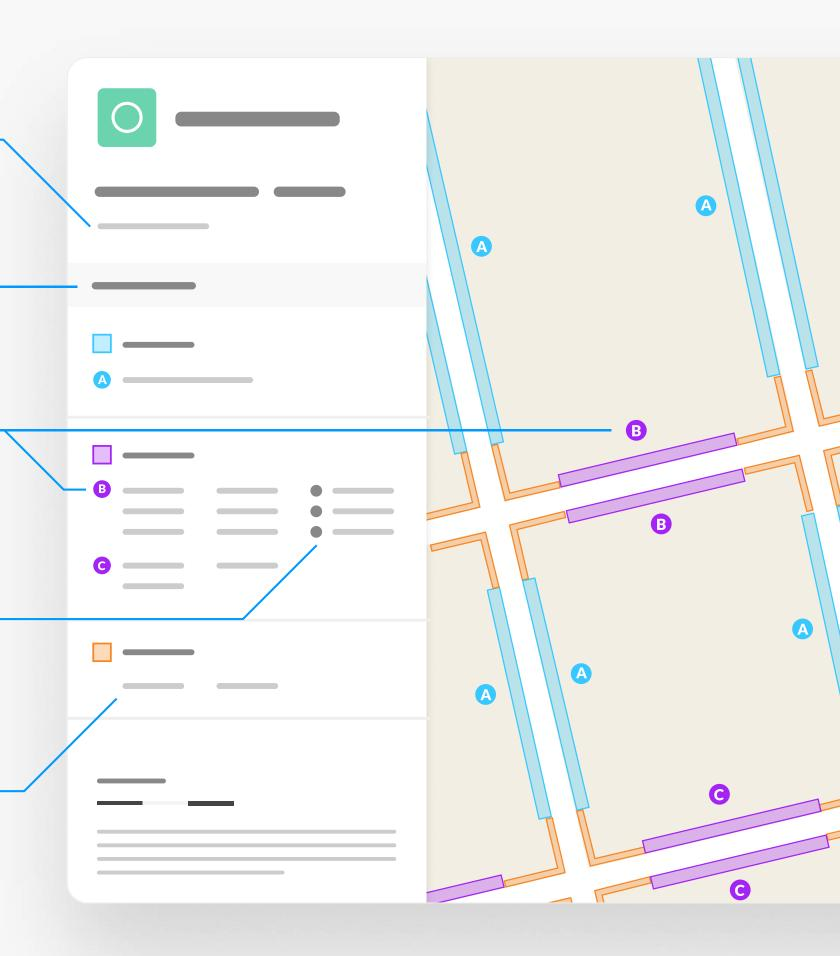
Restrictions with different attributes are marked with a lettered spot

Restriction icons

- ▶ Up to 🛱 Fuel surcharge 🗈 Event day 🛈 Emissions pricing

Restriction durations

Where no months or days are specified, restrictions apply all year and all week





Map 1 of 26

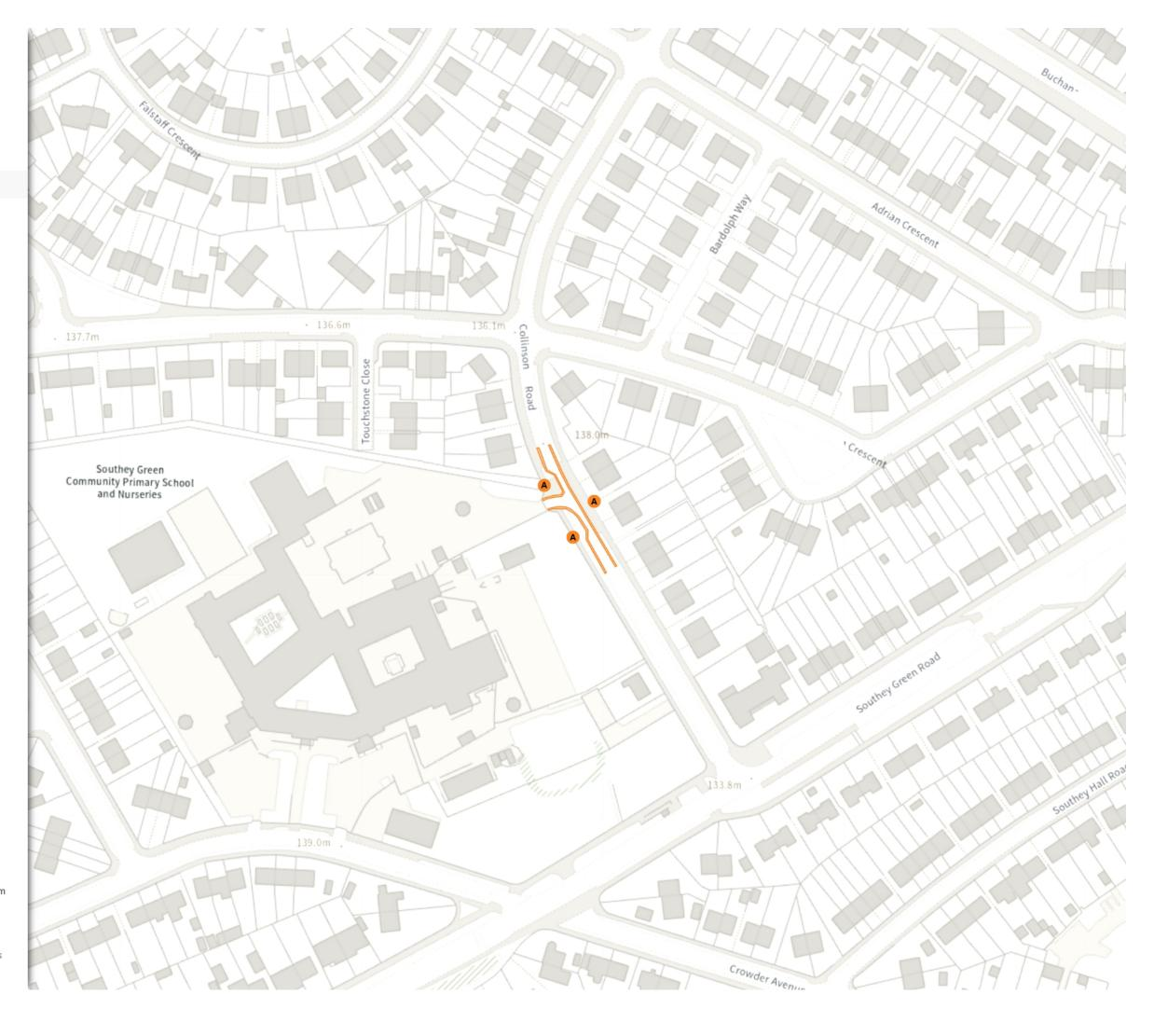
MODIFIED

No waiting at any time

At all times

Scale: 1:1250 0 20 40 60m

NW 434865.366, 391910.327 SE 435283.542, 391550.628





Map 2 of 26

ADDED

No waiting at any time

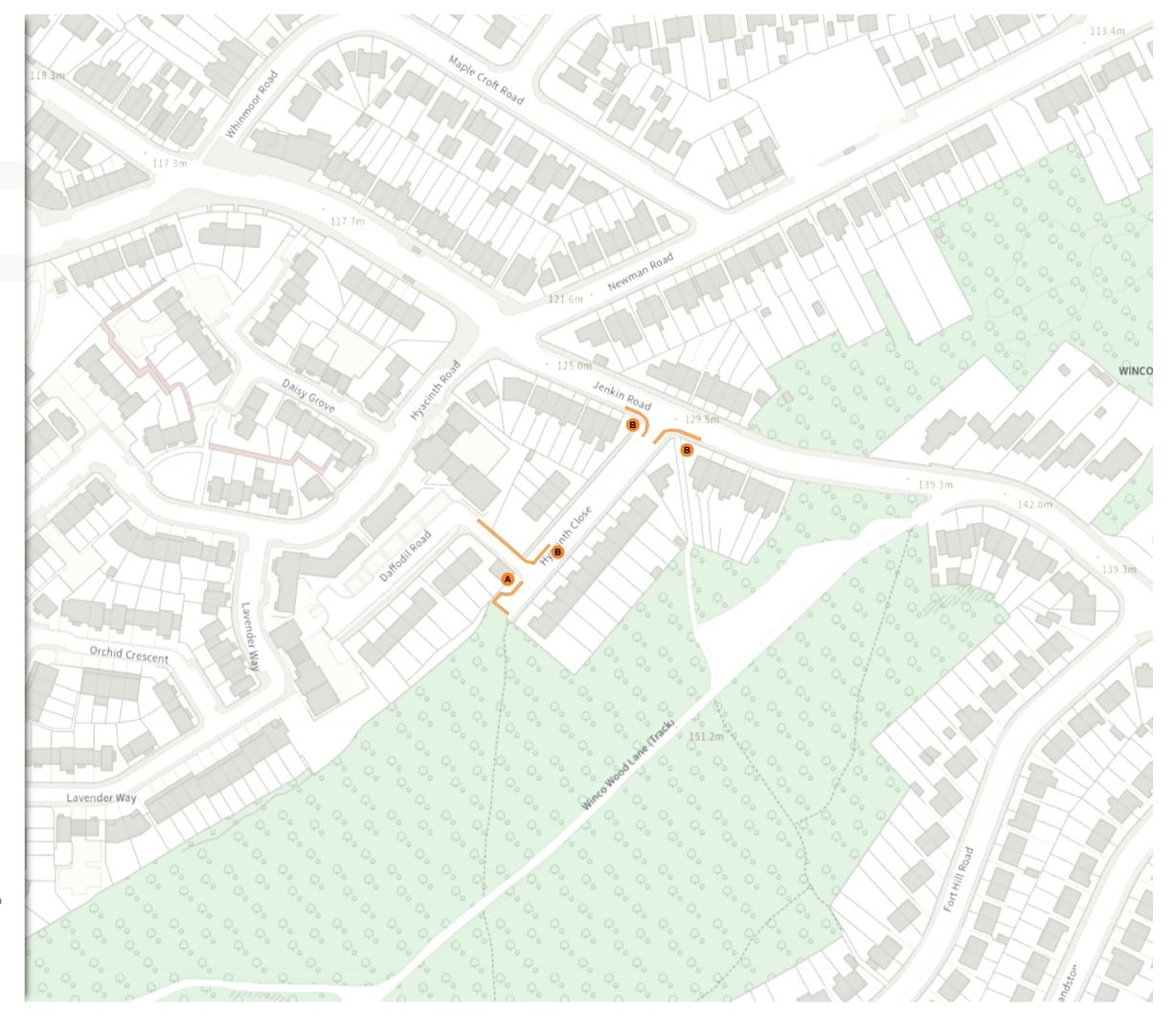
At all times

MODIFIED

No waiting at any time

B At all times

Scale: 1:1250 0 20 40 60m NW 437711.368, 391438.896 SE 438129.804, 391079.409





Map 3a of 26

ADDED

Shared

No waiting at any time

At all times

No loading at any time

At all times

MODIFIED

Shared

B No waiting

Mon-Fri 08:30-09:15 15:00-15:45

B No loading

Mon-Fri 08:30-09:15 15:00-15:45

Shared

O No waiting at any time

At all times

No loading at any time

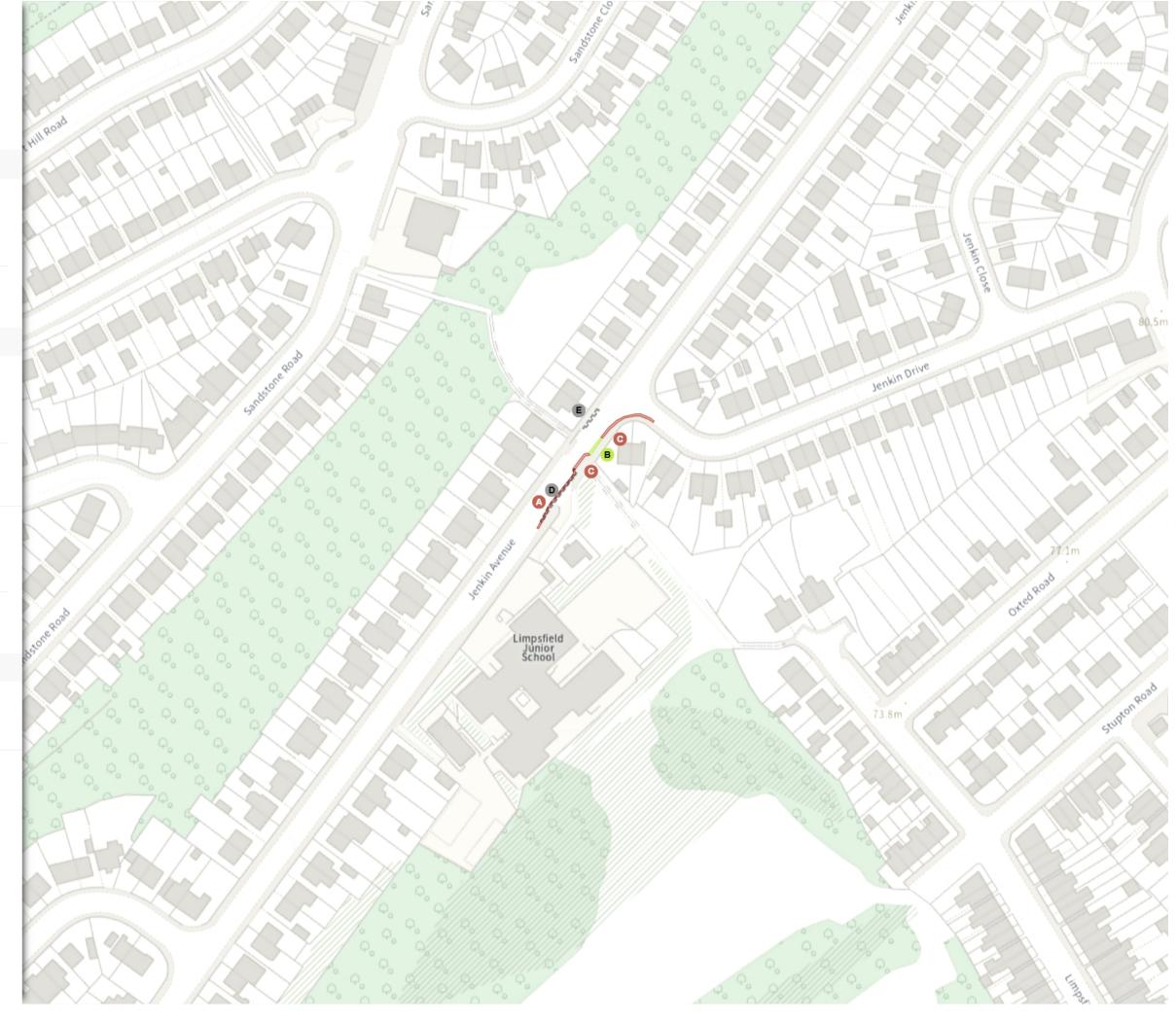
At all times

REMOVED

No waiting at any time

At all times

Scale: 1:1250 0 20 40 60m NW 437948.829, 391081.163 SE 438367.315, 390721.67





Map 3b of 26

REMOVED

Shared

No waiting at any time

At all times

No loading at any time

At all times

Limpsfield Junior School

Scale: 1:1250 0 20 40 60m NW 437948.829, 391081.163 SE 438367.315, 390721.67

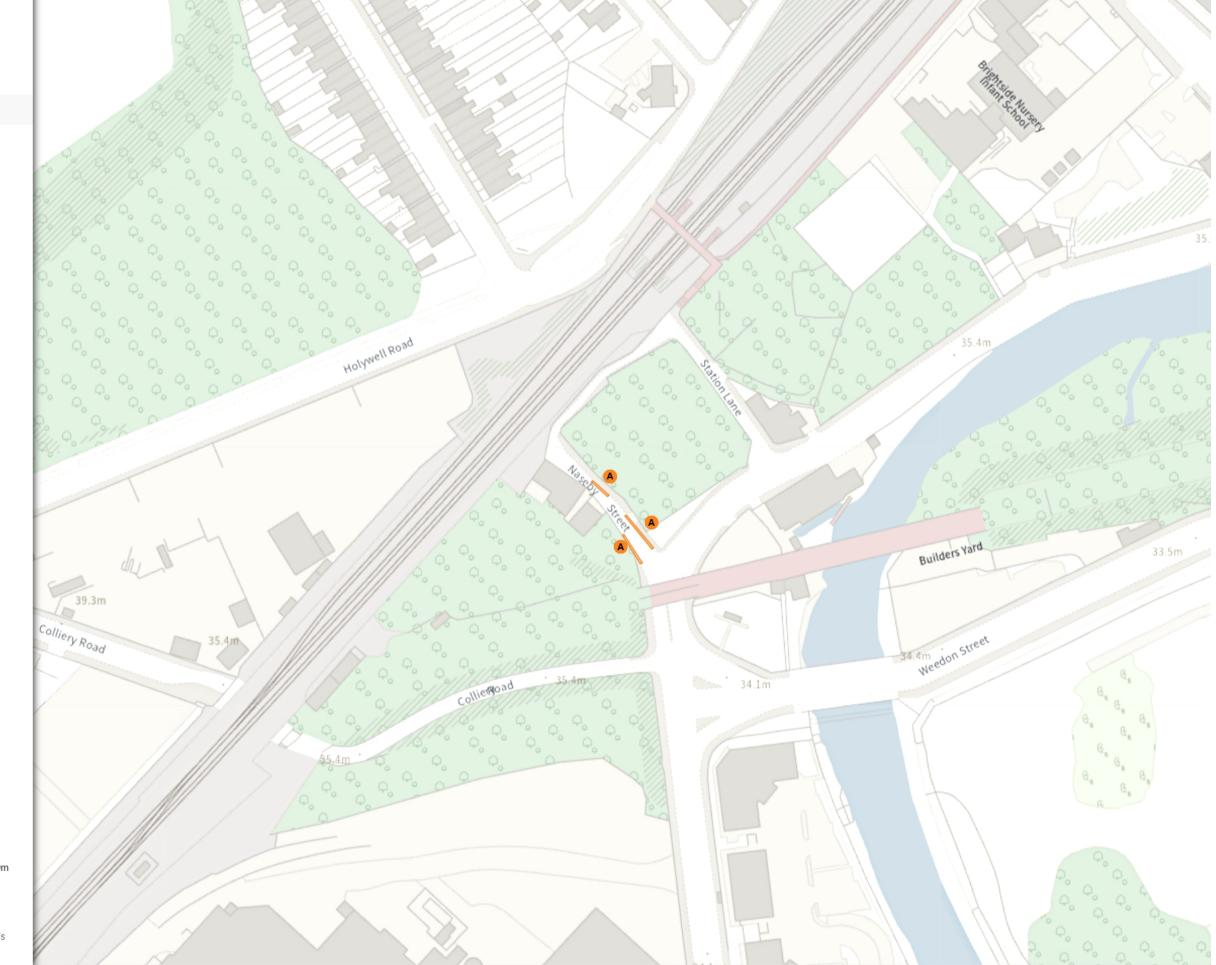


Map 4 of 26

ADDED

No waiting at any time

At all times



Scale: 1:1250 0 20 40 60m NW 438240.526, 390723.851 **SE** 438659.065, 390364.356



Map 5 of 26

ADDED

Disabled persons' badge holders parking place

At all times

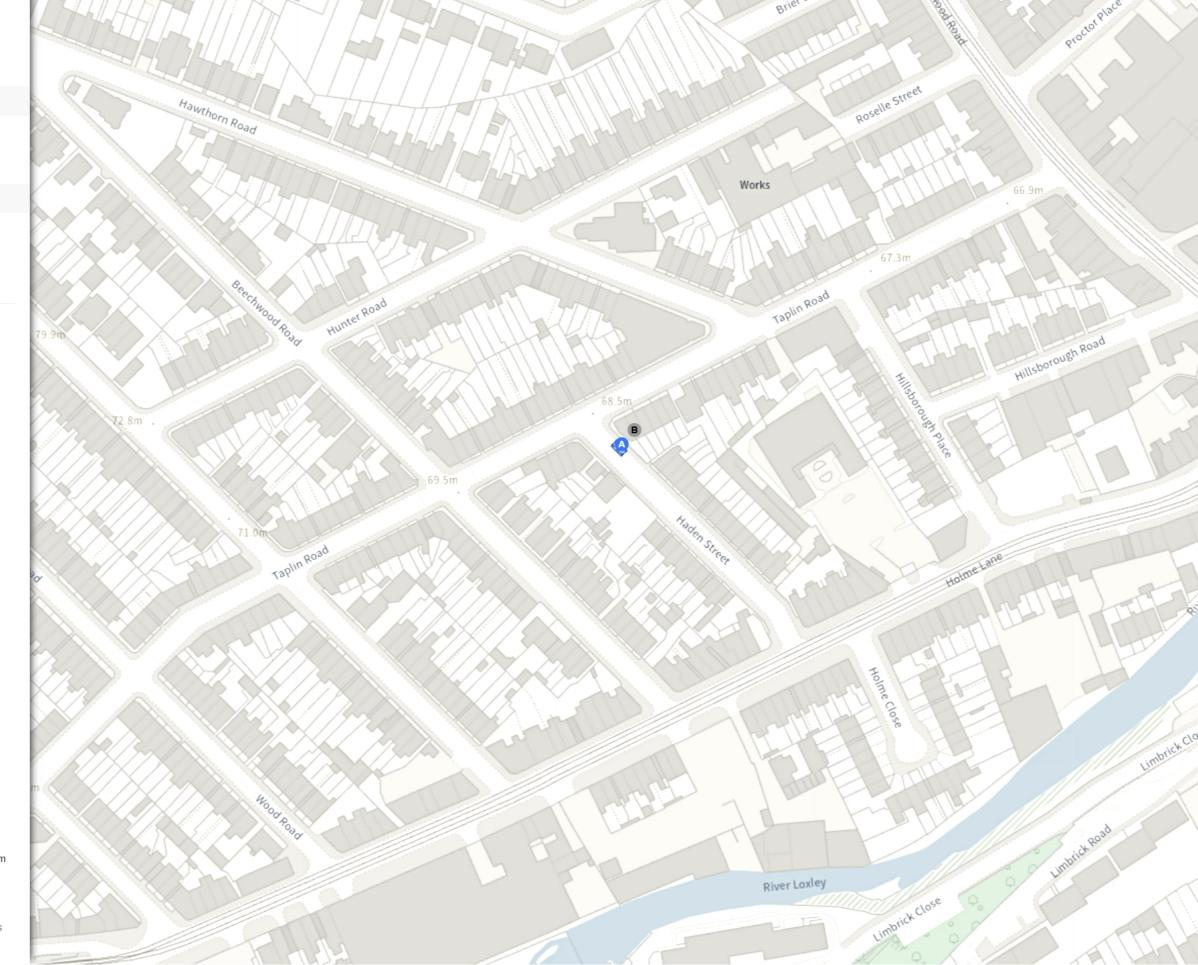
REMOVED

Shared

B Free parking place

B Permit holders parking place (Hillsborough)

Mon-Sat 08:00-18:30



Scale: 1:1250 0 20 40 60n NW 432813.272, 389797.09 SE 433231.476, 389437.05



Map 6 of 26

ADDED

Shared

A No waiting

Mon-Fri 08:00-09:30 16:30-18:30

A No loading

Mon-Fri 08:00-09:30 16:30-18:30

Parkwood Industrial Estate 79.9m Factory

A Scale: 1:1250 °

NW 434903.308, 388996.364 **SE** 435321.742, 388636.445



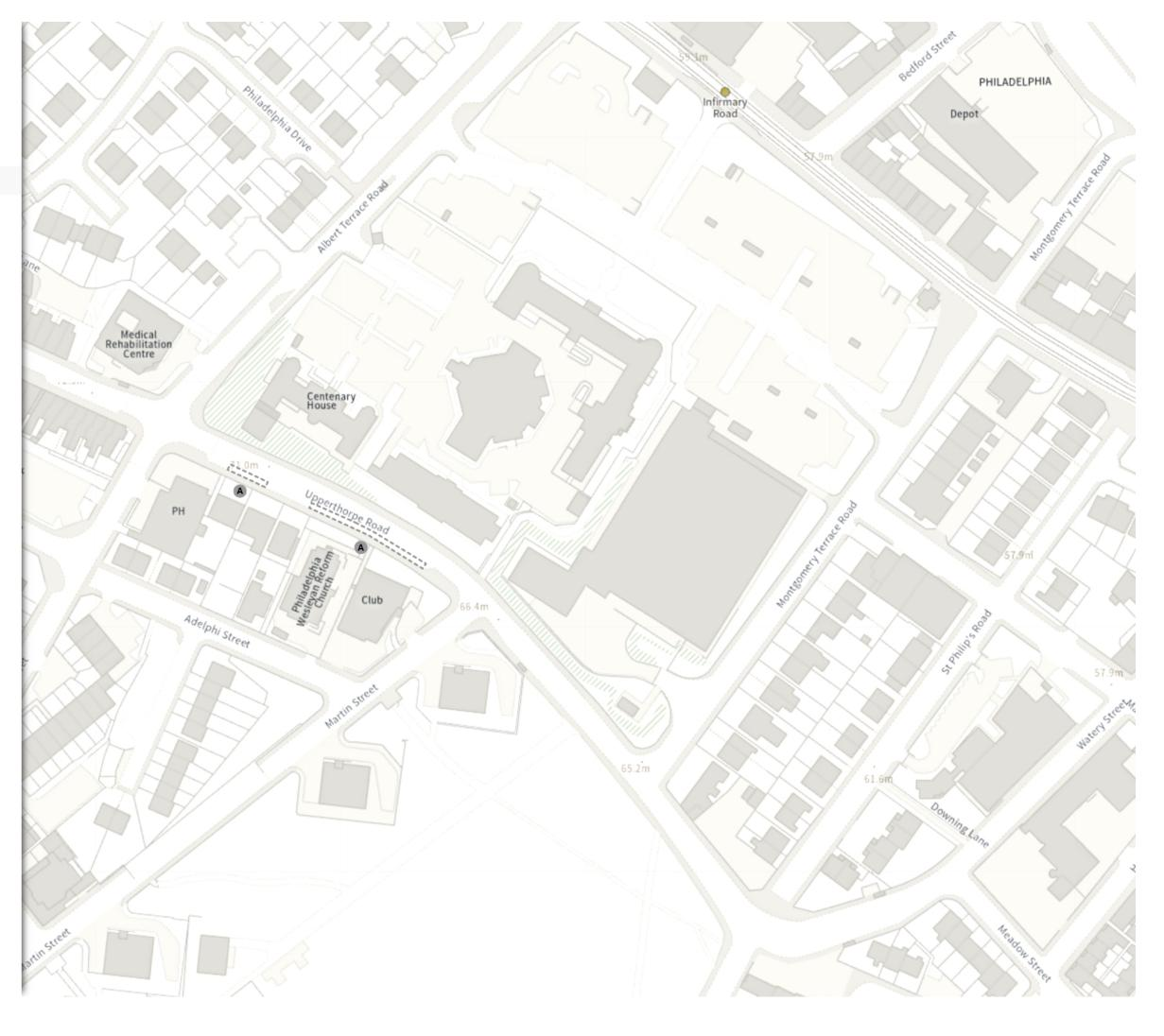


REMOVED

Permit holders parking place (Meadow Street)

A Mon-Fri 08:00-18:30

Scale: 1:1250 0 20 40 60m NW 434259.446, 388372.786 SE 434677.884, 388012.763





Map 8 of 26

ADDED

-- No stopping on the footway

At all times



Steel Works

Scale: 1:1250 0 20 40 60m NW 434671.674, 388375.769 SE 435090.144, 388015.783



Map 9 of 26

ADDED

- -- Shared
- A No stopping on the verge

At all times

A No stopping on the footway

At all times

64.9m New Mesters Business Park Mowbray Street Adelaide Works Car Park Swinton Street 57.3m Museum Cotton Mill Walk Borough Bridge Kelham Square Street Alma 49.1m Alma Street Globe Steel Works

Scale: 1:1250 0 20 40 60m NW 435084.08, 388378.789 SE 435502.582, 388018.839



Map 10 of 26

REMOVED

Disabled persons' badge holders parking place

A At all times

No waiting at any time

At all times

Permit holders parking place (Fawcett Street)

C Mon-Fri 08:00-18:30

Resident permit holders parking place (Meadow Street)

Mon-Fri 08:00-18:30

Scale: 1:1250 0 20 40 60m

NW 434283.795, 388013.47 SE 434702.267, 387653.422

© Crown copyright and database rights 2025 Ordnance Survey.

You are not permitted to copy, sub-license, distribute or sell any of this data to third parties in any form. Licence number 100018816



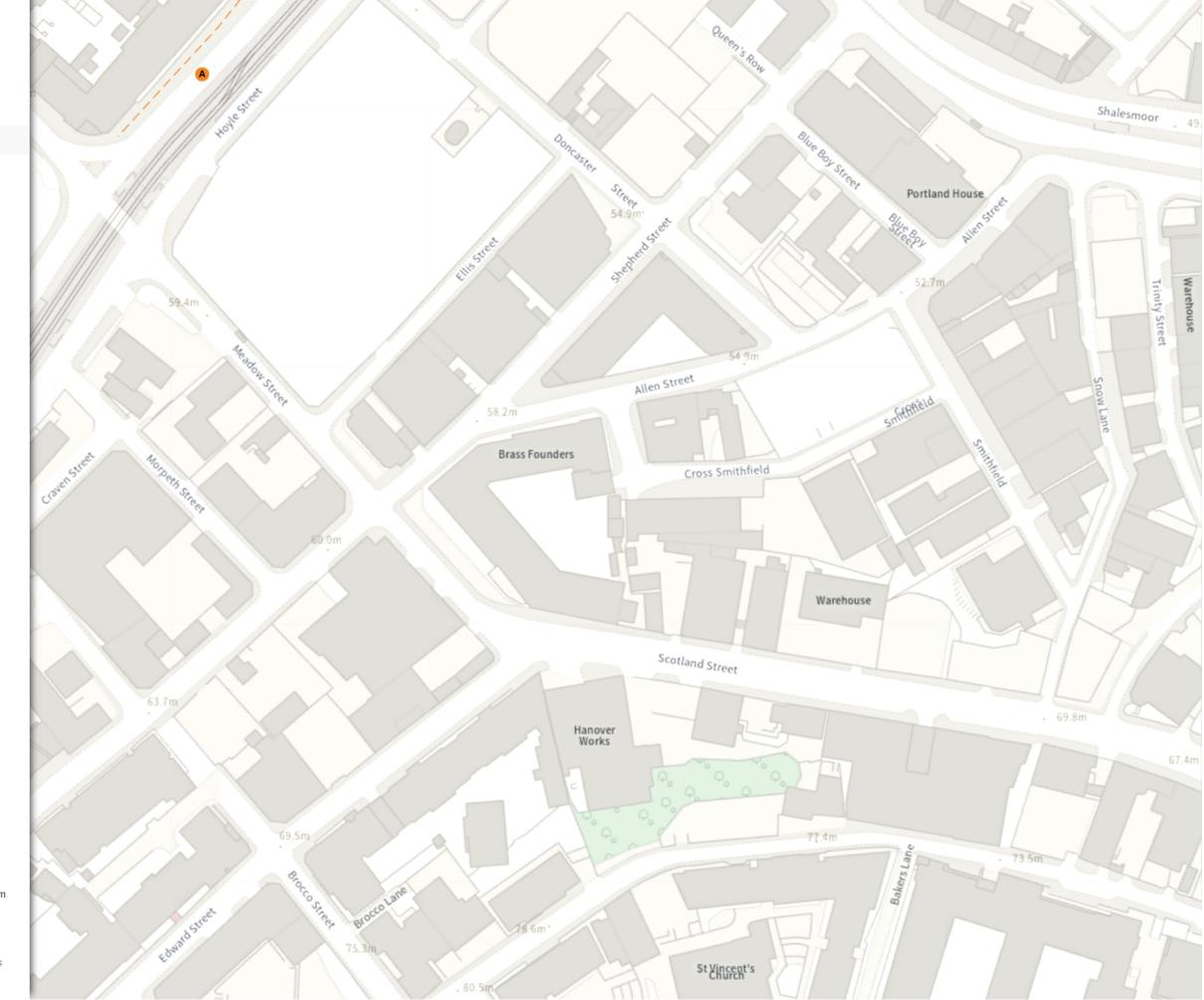




ADDED

-- No stopping on the footway

At all times



Moorfields Flats

Scale: 1:1250 0 20 40 60r NW 434696.054, 388016.455 SE 435114.558, 387656.443



Map 12 of 26

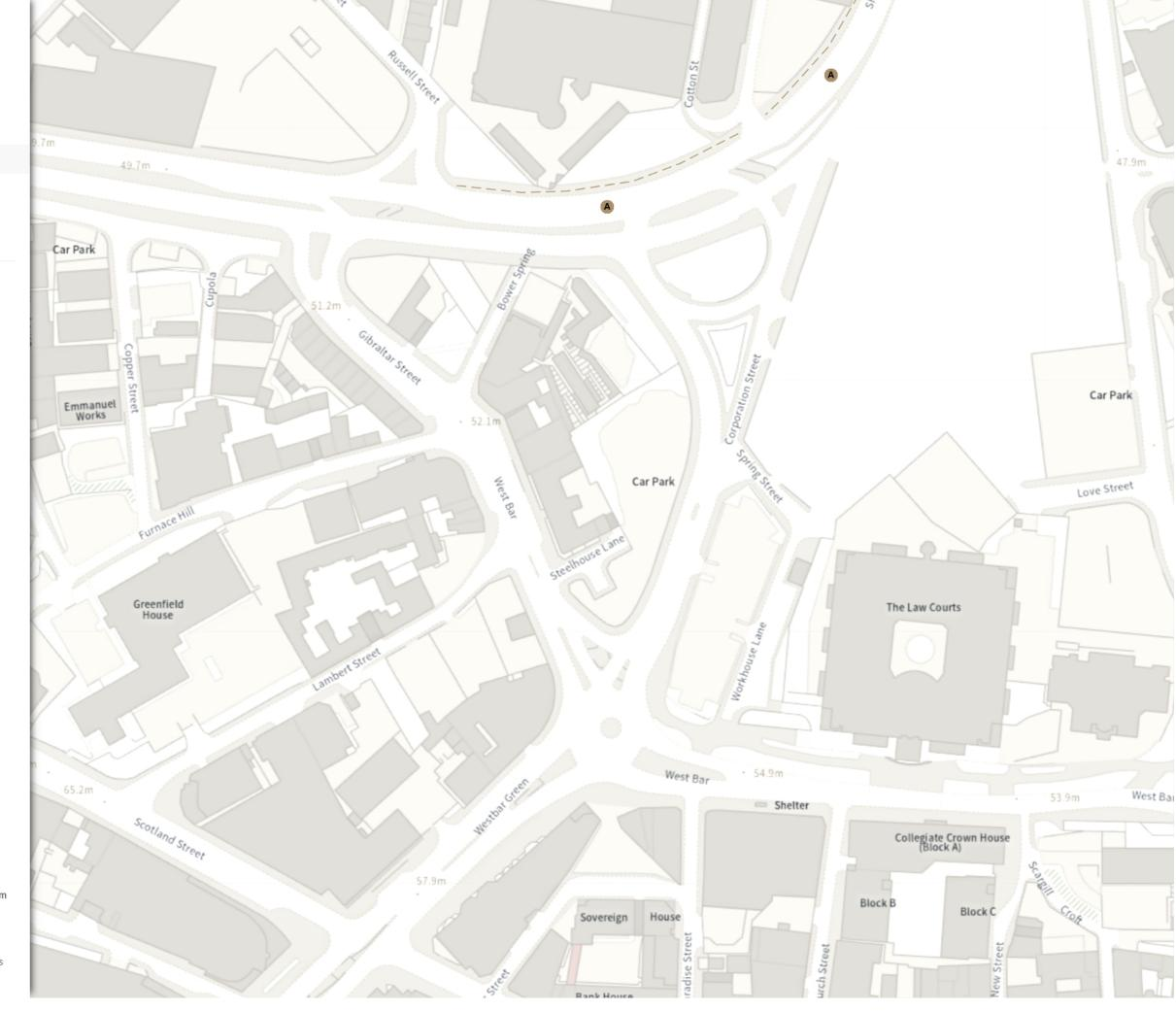
ADDED

- -- Shared
- A No stopping on the verge

At all times

A No stopping on the footway

At all times



Scale: 1:1250 0 20 40 60m

NW 435108.313, 388019.476 SE 435526.848, 387659.501



Map 13 of 26

ADDED

Loading place

At all times

REMOVED

Shared

B No waiting at any time

At all times

B No loading

Mon-Fri 07:30-09:30 16:00-18:30

Scale: 1:1250 0 20 40 60m NW 433959.548, 387651.451 SE 434378.027, 387291.347





Map 14 of 26

MODIFIED

-- Shared

A No stopping on the verge

At all times

No stopping on the footway

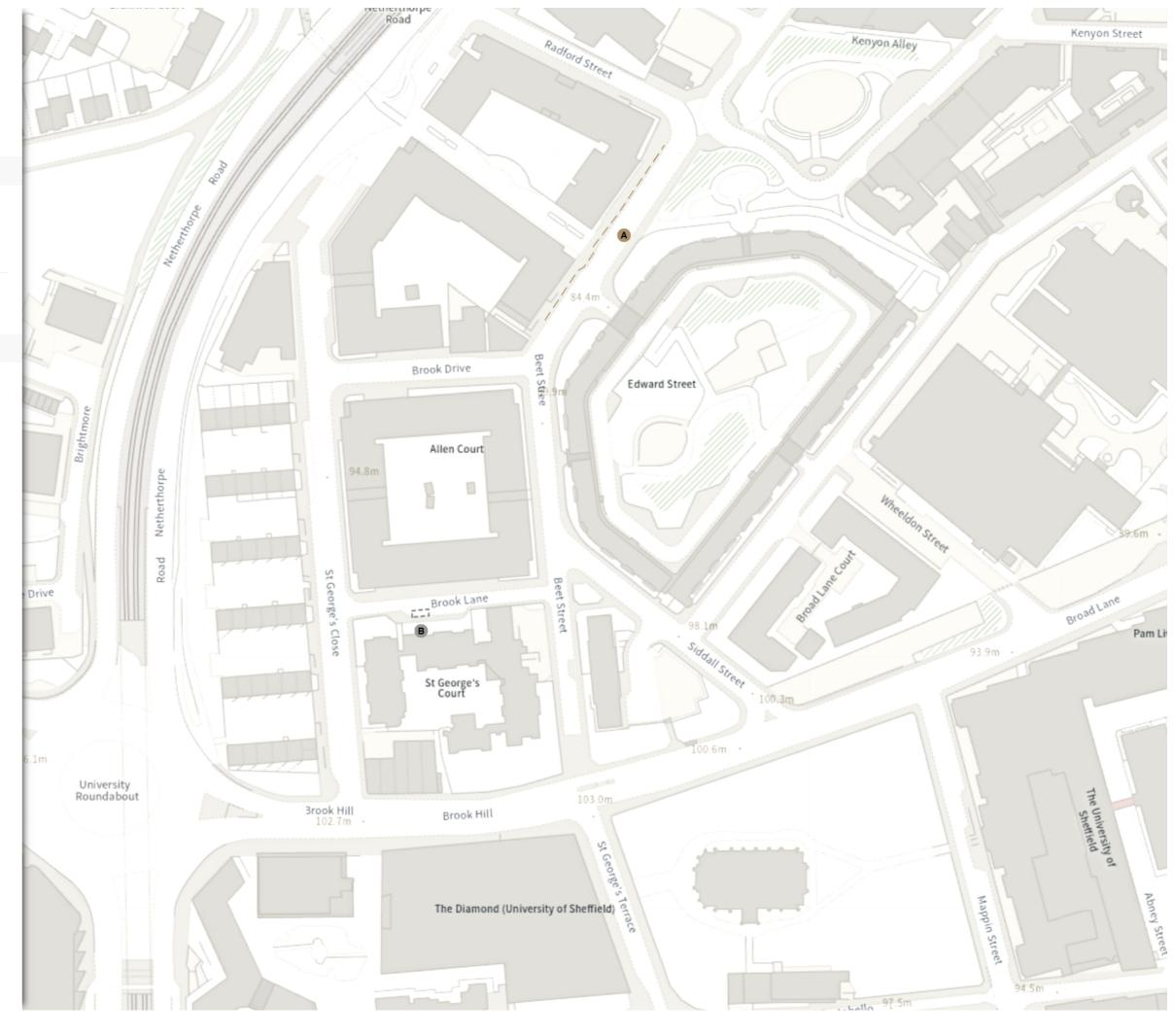
At all times

REMOVED

Permit holders parking place (St. George's)

B At all times

Scale: 1:1250 0 20 40 60m NW 434371.839, 387654.408 SE 434790.349, 387294.34





Map 15 of 26

ADDED

No waiting at any time

At all times

REMOVED

Loading place

B Mon-Sat 08:00-18:30

C Mon-Sat 08:00-18:30 08:00-18:30

A Scale: 1:1250

You are not permitted to copy, sub-license, distribute or sell any of this data to third parties in any form. Licence number 100018816

No waiting

D 18:30-08:00

NW 435196.598, 387660.431 **SE** 435615.171, 387300.435 $\ensuremath{\mathbb{C}}$ Crown copyright and database rights 2025 Ordnance Survey.

Bank House 63.1m Bank Street Bank Street 62.8m Queen Street Queens Buildings Queens House Paradise Lane Wheats Lane St Peter's 68.0m Paradise Square 71.9m Harts Head 73.5m Sims Street Hartshead Square Cambo Lane Croft Buildings and St Paul's Cathedral straines High Street St James' Street High Street Cathedral (Tram) Church Street Black Swan Walk 78.0m Orchard Square



Map 16 of 26

ADDED

No waiting

A 08:00-20:30

No waiting at any time

B At all times

Shared

O No waiting at any time

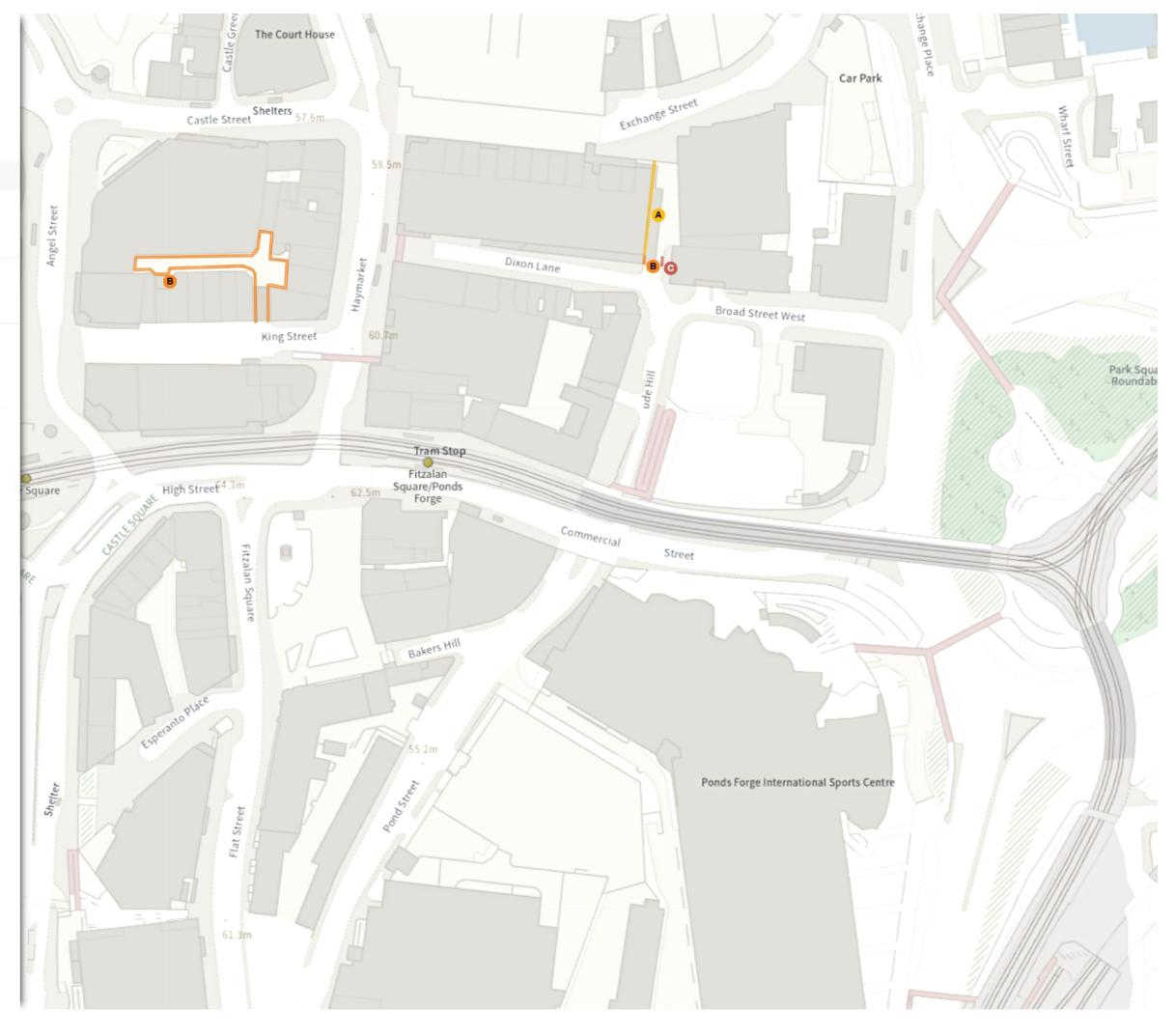
At all times

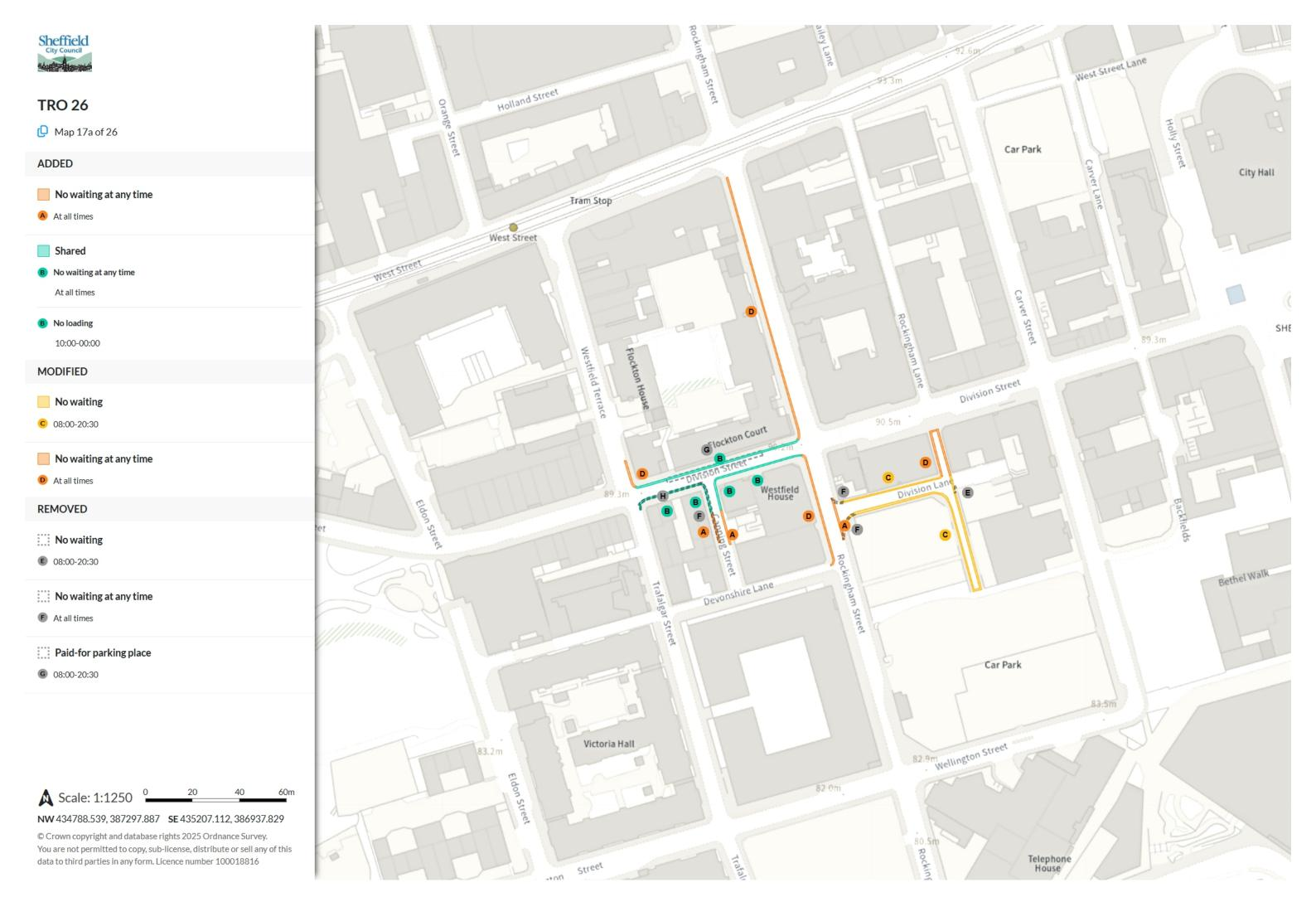
No loading at any time

At all times

Scale: 1:1250 0 20 40 60m

NW 435608.889, 387663.495 SE 436027.493, 387303.536







Map 17b of 26

REMOVED

Shared

H No waiting at any time

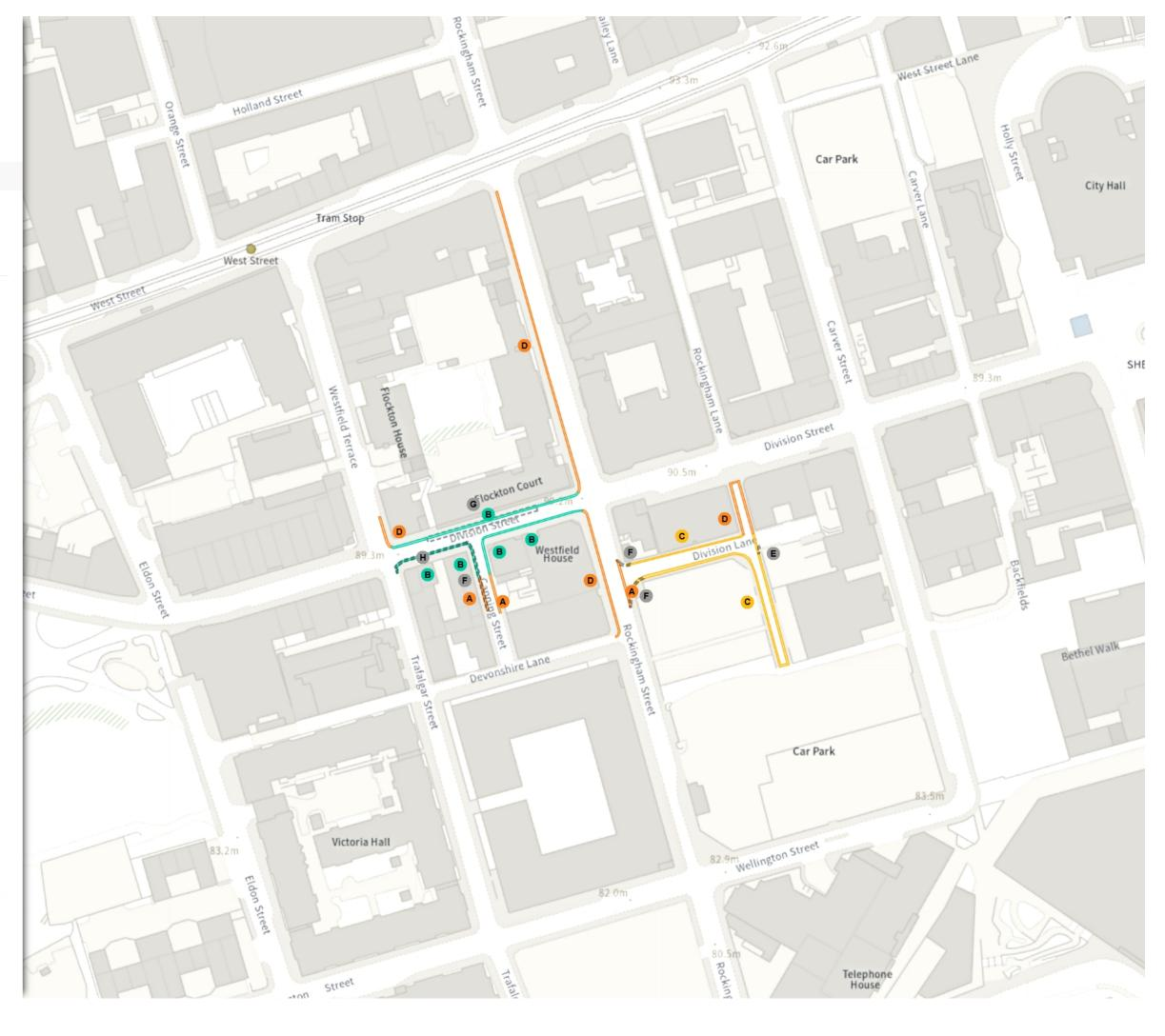
At all times

H No loading

Mon-Sat 08:00-09:30 16:30-18:30

A Scale: 1:1250 0 20 40 60m

NW 434788.539, 387297.887 **SE** 435207.112, 386937.829





Map 18 of 26

ADDED

Shared

No waiting at any time

At all times

No loading at any time

At all times

Shared

B No waiting at any time

At all times

B No loading

Mon-Sat 08:00-18:30

REMOVED

No waiting at any time

C At all times

Shared

No waiting at any time

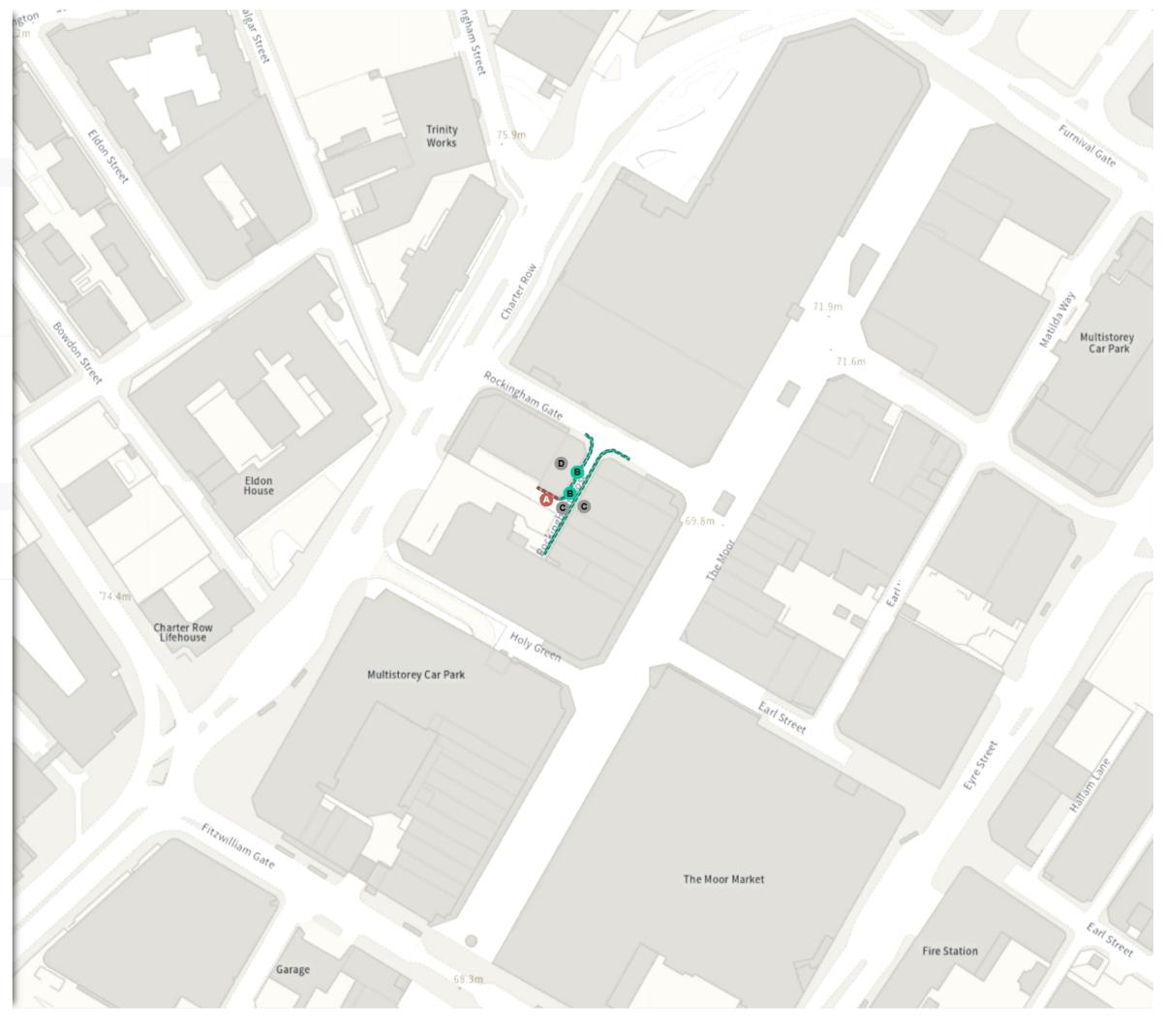
At all times

No loading at any time

At all times

Scale: 1:1250 0 20 40 60m

NW 434887.518, 386938.86 **SE** 435306.13, 386578.783





Map 19 of 26

No waiting at any time

At all times

Shared

B No waiting at any time

At all times

B No loading

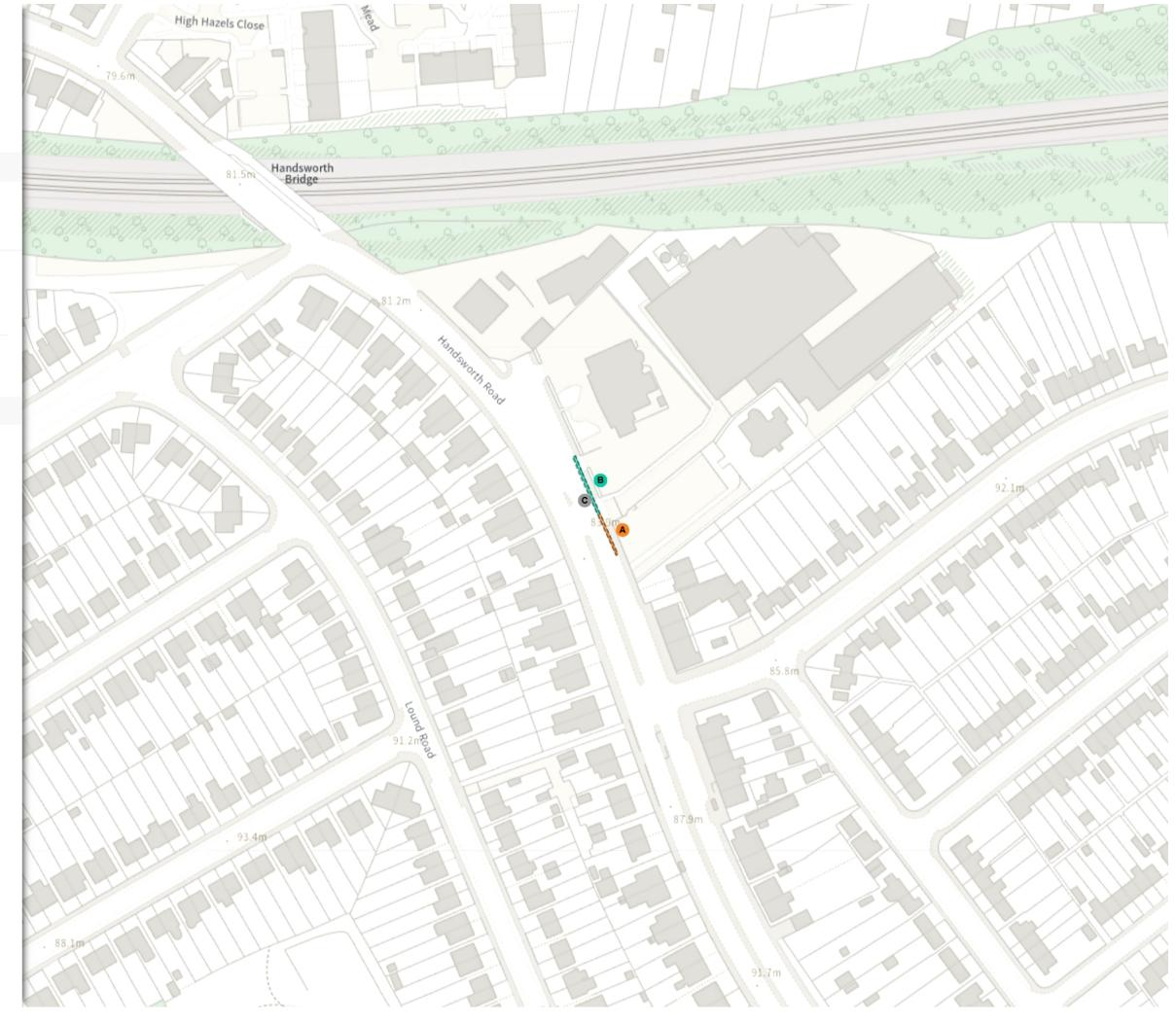
Mon-Fri 08:00-09:30 16:00-18:30

REMOVED

No waiting at any time

C At all times

A Scale: 1:1250 ° 60m **NW** 439798.007, 387585.772 **SE** 440216.94, 387226.173







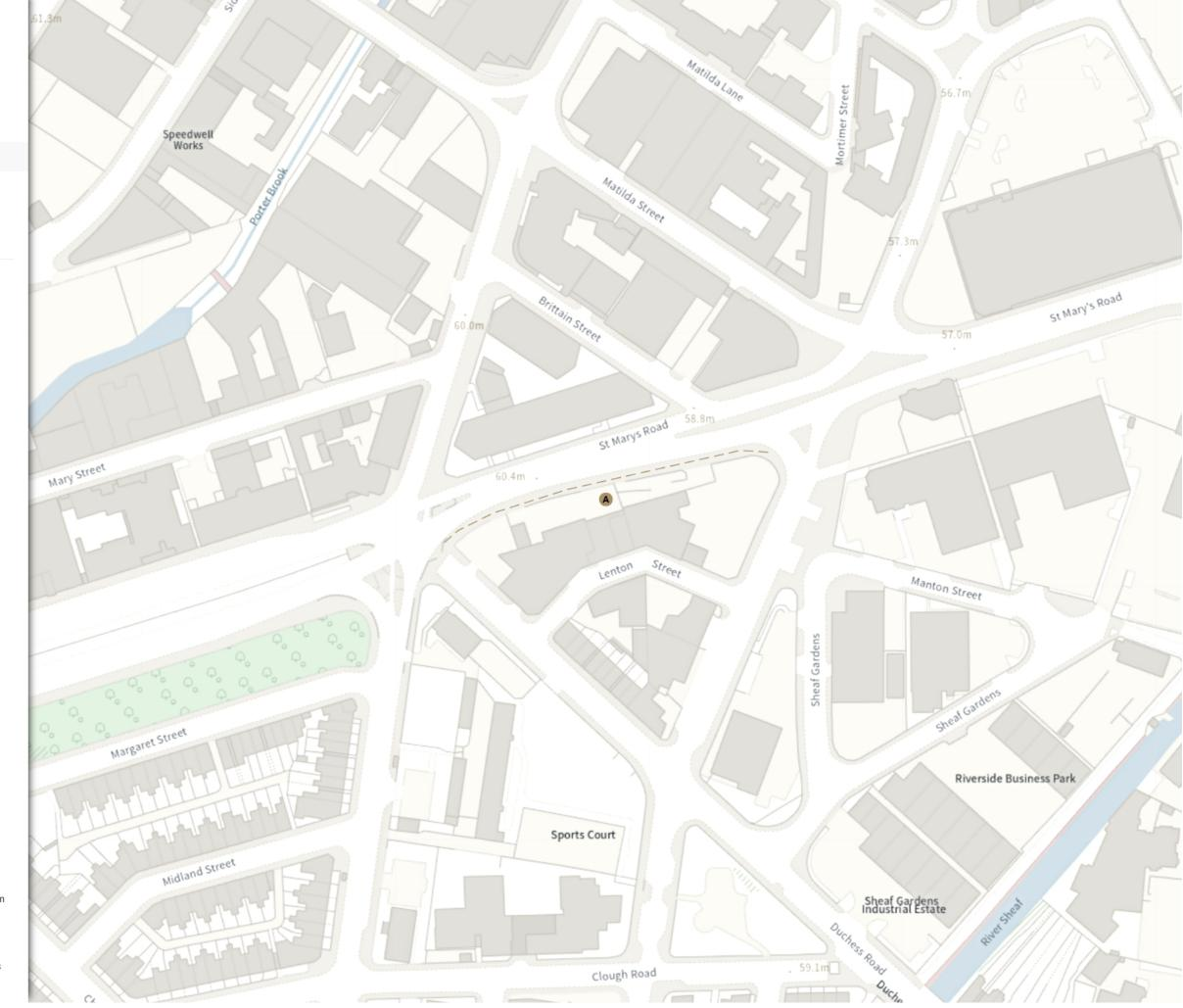
ADDED

- -- Shared
- A No stopping on the verge

At all times

A No stopping on the footway

At all times



A Scale: 1:1250 0 20 40 60m

NW 435354.949, 386637.359 SE 435773.623, 386277.299

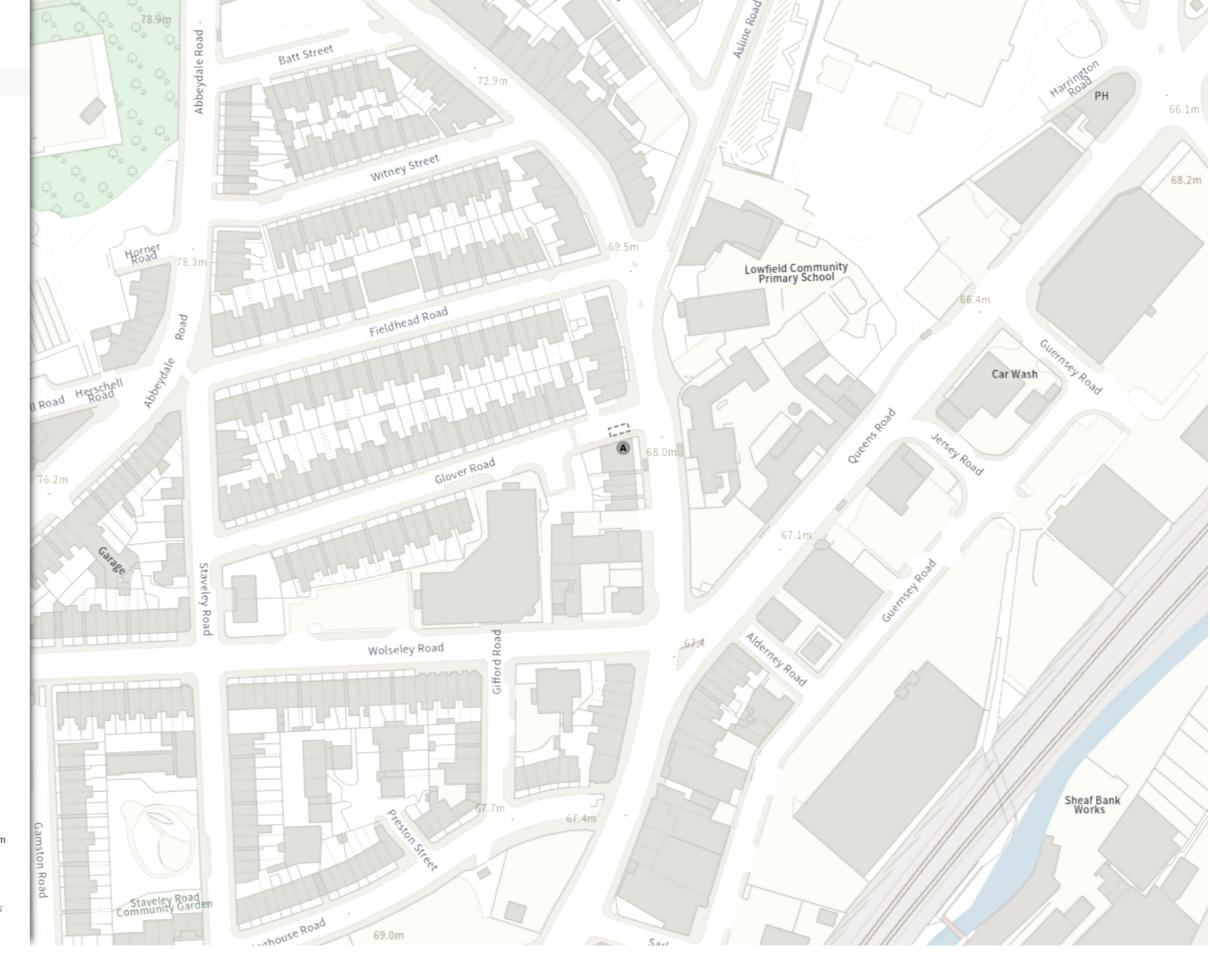




REMOVED

Disabled persons' badge holders parking place

A Mon-Sat 08:00-18:30



Scale: 1:1250 0 20 40 60r

NW 434982.051, 385607.116 SE 435400.787, 385246.946



Map 22 of 26

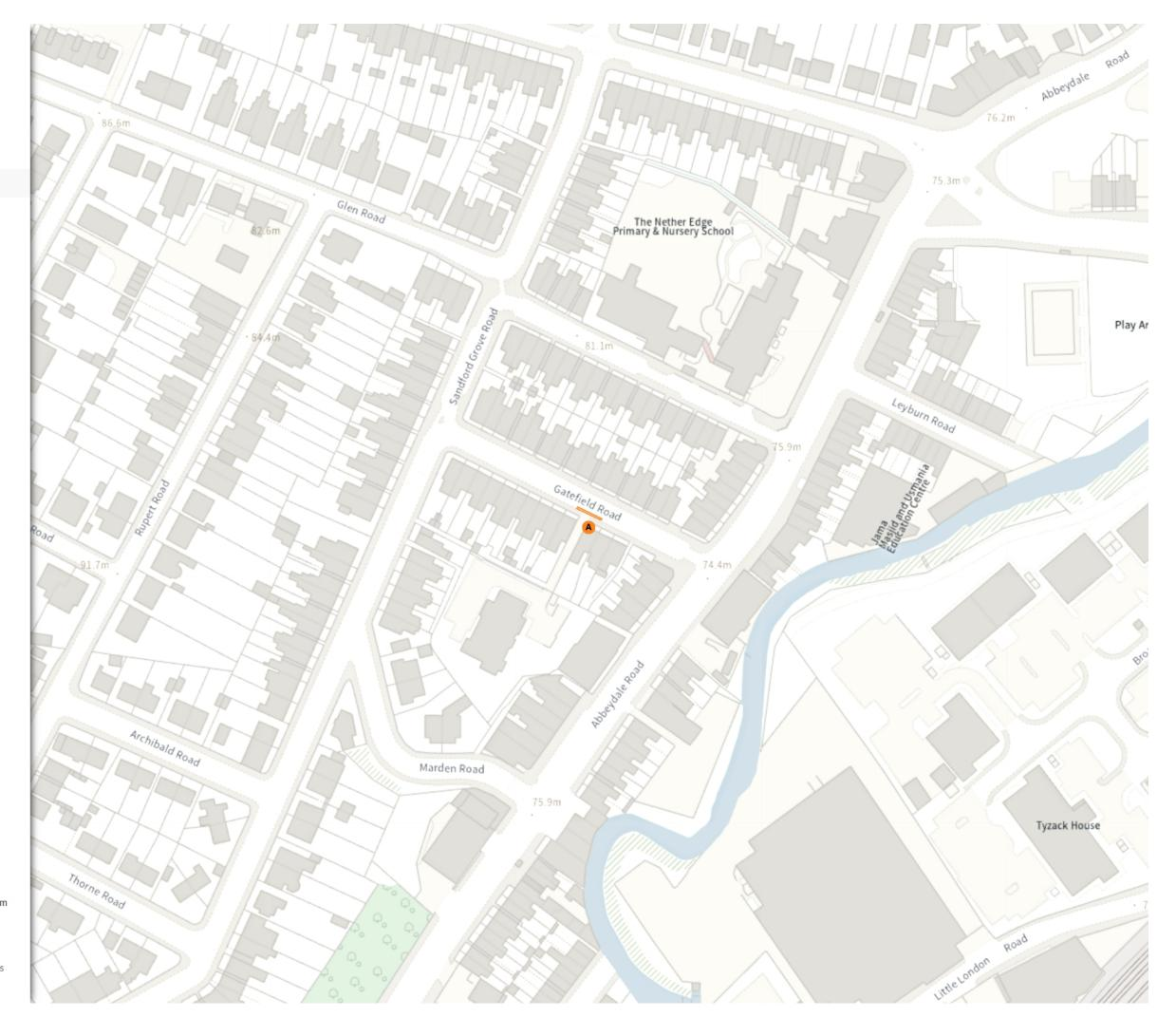
ADDED

No waiting at any time

At all times

NW 434223.39, 384797.589 **SE** 434642.138, 384437.29

A Scale: 1:1250 °





Map 23 of 26

ADDED

-- Shared

A No waiting on the verge

At all times

A No waiting on the footway

At all times

charleashmoreRoad 189.4m Charles Ashmore Ro

Scale: 1:1250 0 20 40 60m NW 434678.765, 382050.514 SE 435097.788, 381690.045



Map 24 of 26

ADDED

-- Shared

A No waiting on the verge

At all times

No waiting on the footway

At all times

Little Norton Drive GREENHILL

Scale: 1:1250 0 20 40 60m

NW 434840.178, 381692.078 **SE** 435259.245, 381331.596

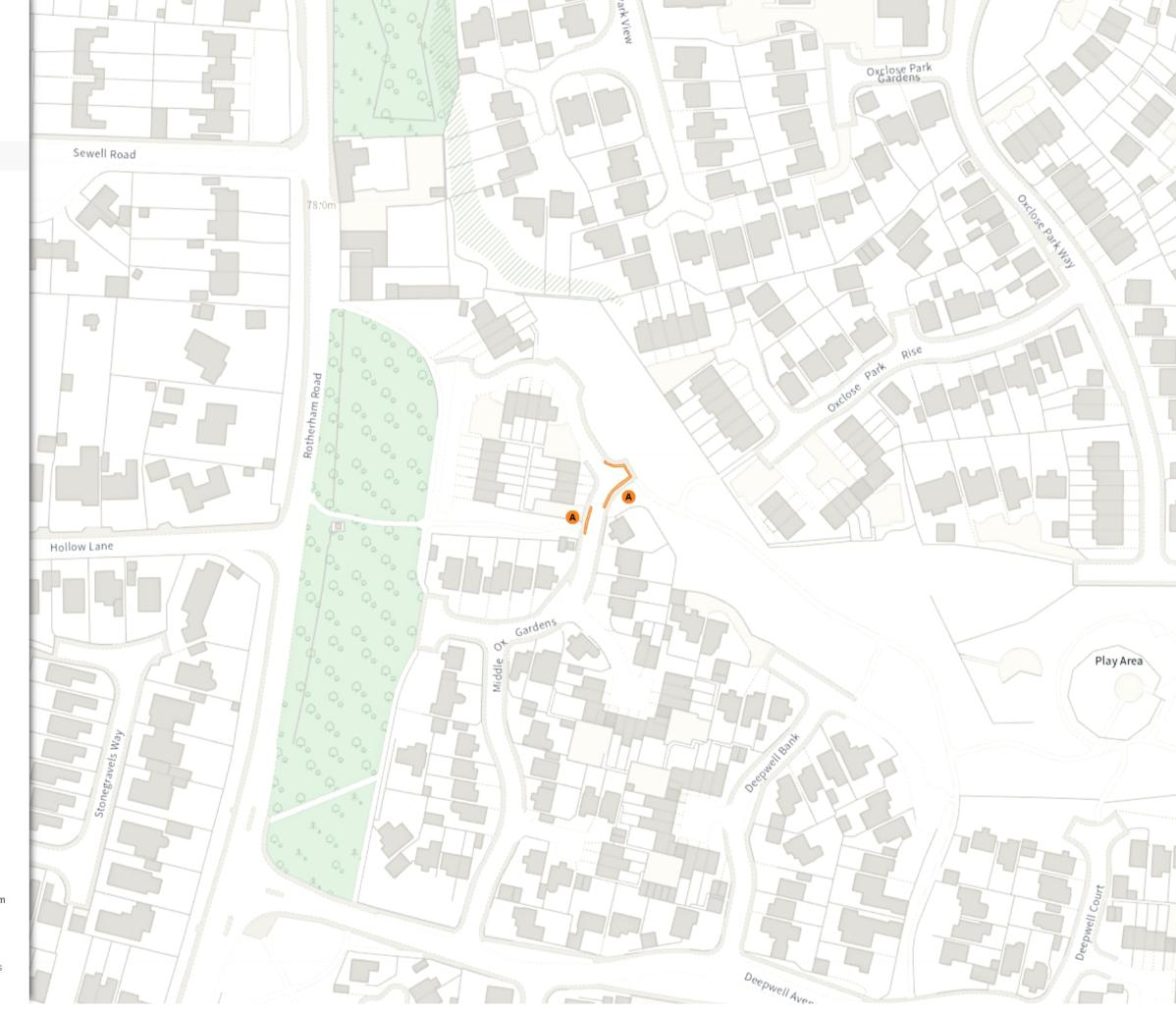


Map 25 of 26

ADDED

No waiting at any time

At all times



Scale: 1:1250 0 20 40 60m

NW 443547.98, 380911.857 SE 443967.783, 380552.074



Map 26 of 26

ADDED

No waiting

A Mon-Sat 08:00-18:30

MODIFIED

No waiting

B Mon-Sat 08:00-18:30

Scale: 1:1250 0 20 40 60m NW 430416.202, 380047.014 SE 430835.073, 379686.02

