Landowner statements and declarations

Register of Deposits made under Section 31(6) Highways Act 1980

The schedule below is a summary of those deposits made by landowners in compliance with section 31(6) of the Highways Act 1980.

The actual deposit consists of a Declaration or Statement and a Plan.

If you wish to view either or both of these documents, then please email us at prow@sheffield.gov.uk

Current Deposited Plans can be viewed at bottom of this document.

List of Deposits

1.	Beacon Wood Land off Rowell Lane Renewed a. Renewed	Bradfield	November 1989 January 2002	Expired Expired
2.	Wantley Dragon Wood land off More Hall Lane a. Renewed	Stocksbridge	October 2002 June 2013	Expired Current
3.	Parkin Wood land off White Lane	Ecclesfield	August 2002	Expired
4.	Crawshaw farm land at Ughill	Bradfield	July 1996	Expired
5.	Hammonds Field Nature Reserve land off Redmires Road	Sheffield	June 1998	Expired
6.	Bitholmes Wood Land off Manchester Road a. Renewed b. Renewed	Stocksbridge	November 1997 October 2003 July 2012	Expired Expired Current

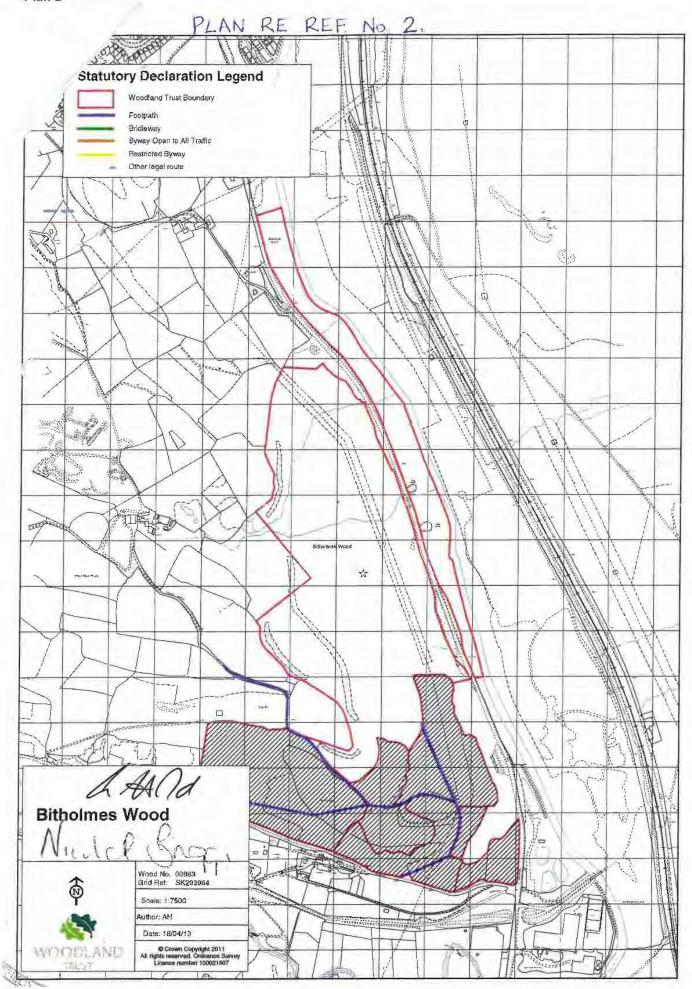
National Trust High Peak Estate land at Howden I a. Renewed	Moc	ors Bradfield		August 1997 August 2003	Expired Expired
8. Land at Foxhill off Foxhill Road		Ecclesfield		January 1997	Expired
9. Lane at Onesacre off Colwell Lane		Bradfield		December 1996	Expired
Land at Onesacre ongoing statement for Ref No a. Renewed	9	Bradfield		November 2002 April 2008	Expired
. Haggstones Farm land off Haggstones Road a. Renewed		Bradfield		July 1984 October 1989	Expired Expired
a. Renewed	i. ii.	October 1996 August 2002	Expir Expir	red	Lxpireu
 Broomhead Estate land at Bradfield/Stocksbridge Renewed 	€	Bradfield/Stocksbr	idge	January 1994 March 2000	Expired Expired
13. St Polycarps Church Malin Bridgea. Renewedb. Renewedc. Renewedd. Renewed		Sheffield		September 1982 September 1998 August 1994 June 2000 July 2018	Expired Expired Expired Expired Current
14. St Vincent's Presbytery		Sheffield		September 1997	Expired
15. Land at Terminus Road Millhouses		Sheffield		February 1996	Expired
16. Stephen Hill Methodist Church Crosspoola. Renewedb. Renewedc. Renewed		Sheffield		September 1970 September 1977 June 1994 March 2001	Expired Expired Expired Expired
17. St Peter's Church Abbeydale		Sheffield		March 1986	Expired

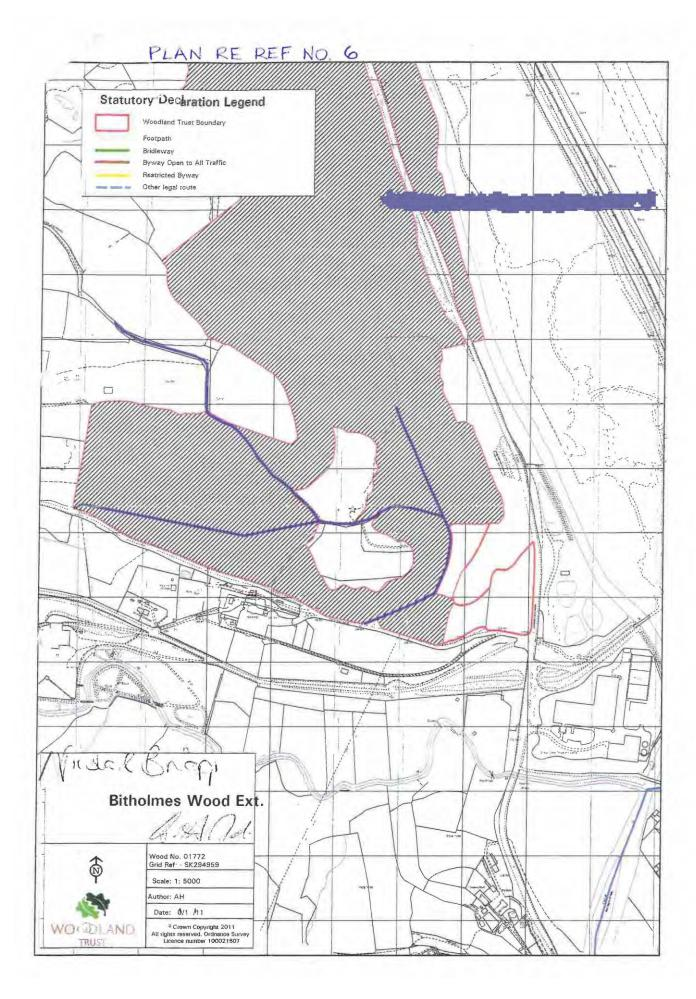
18. Beauchief Hall off Beauchief Drive	Sheffield	January 1991	Expired
19. MOD Sheffield TA Greenhill	Sheffield	October 1975	Expired
20. MOD Sheffield TA Attercliffe	Sheffield	October 1975	Expired
21. Wharncliffe Woods Forestry Commission	Ecclesfield/Stocksbridge	April 1986 Exp	oired
22. Not used			
23. Hesley Wood Activity Centre land of White Lane	Ecclesfield	August 1989	Expired
24. Oughtibridge Hall and land off Oughtibridge Lane	Bradfield	July 2003	Expired
25. Oakes Park land off Norton Lane a. Renewed	Sheffield	December 2003 November 2011	Expired Current
26. Meersbrook allotments	Sheffield	December 2002	Expired
27. Housing land at Shirecliffe, off Shirecliffe Rd/Standish	h Ave Sheffield	December 2004	Expired
28. Land off Greaves Lane, Stannington Renewed	Sheffield	June 2007 June 2021	Expired Current
29. Land off Springwood Lane (1) a. Renewed b. Renewed	Ecclesfield	March 2010 January 2016 June 2020	Expired Current Current
30. Land off Springwood Lane (2)	Ecclesfield	April 2011	Current
31. Land at rear of 126 Springwood Lane a. Renewed	Ecclesfield	August 2012 April 2017	Current Current

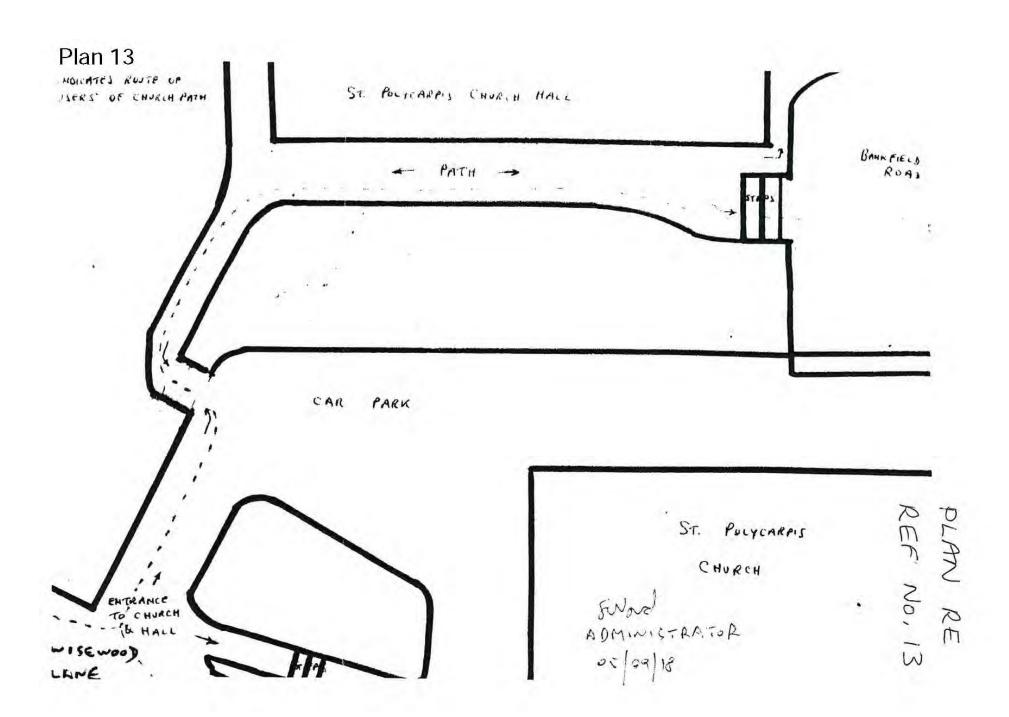
32. Land off France Road, Loxley	Bradfield	December 2017	Current
33. Land at Cliffe House Farm, Loxley	Bradfield	June 2018	Current
34. Land at Smithy Wood by Jct 35 of M1	Ecclesfield	February 2020	Current
35. Land at Dore	Sheffield	June 2019	Current
36. Land at Plumbley Lane	Eckington	April 2020	Current
37. Land off Woofindin Avenue, Nether Green	Sheffield	April 2020	Current
38. Land at Clough Fields Stables, Crosspool/Rivelin	Sheffield	June 2020	Current
39. Land south of Mosborough (1)	Eckington	December 2020	Current
40. Land south of Mosborough (2)	Eckington	December 2020	Current
41. Land south of Plumbley Hall Farm	Eckington	January 2021	Current
42. Land north west of Eckington	Eckington	January 2021	Current
43. Land at Owlthorpe	Beighton/Eckingtor	n January 2021	Current
44. Land off Whitley Lane	Ecclesfield	April 2021	Current

Links to Current Deposited Plans

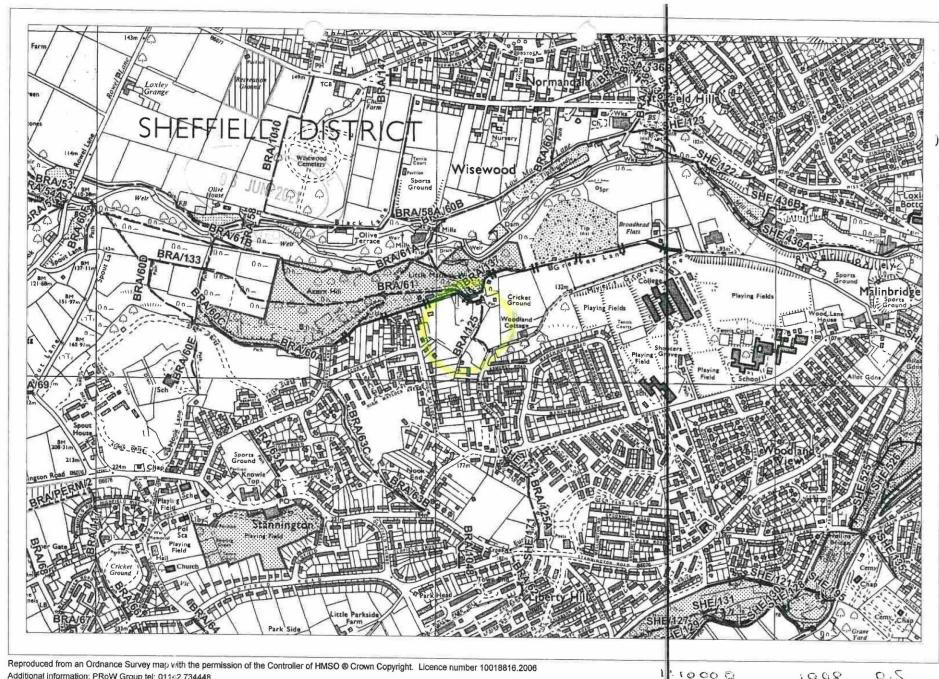
- 2. Wantley Dragon Wood Stocksbridge
- 6. Bitholmes Wood Stocksbridge
- 13. St Polycarps Church Malin Bridge
- 25. Oakes Park Norton
- 28. Land off Greaves Lane Stannington
- 29. Land off Springwood Lane High Green
- 30. Land off Springwood Lane High Green
- 31. Land rear of 126 Springwood Lane High Green
- 32. Land off France Road Loxley
- 33. Land at Cliffe House Farm Loxley
- 34. Land at Smithy Wood Ecclesfield
- 35. Land at Dore Sheffield
- 36. Land at Plumbley Lane Eckington
- 37. Land off Woofindin Avenue Nether Green
- 38. Land at Clough Fields Stables Crosspool/Rivelin
- 39. Land south of Mosborough (1)
- 40. Land south of Mosborough (2)
- 41. Land south of Plumbley Hall Farm Eckington
- 42. Land north west of Eckington
- 43. Land at Owlthorpe
- 44. Land off Whitley Lane

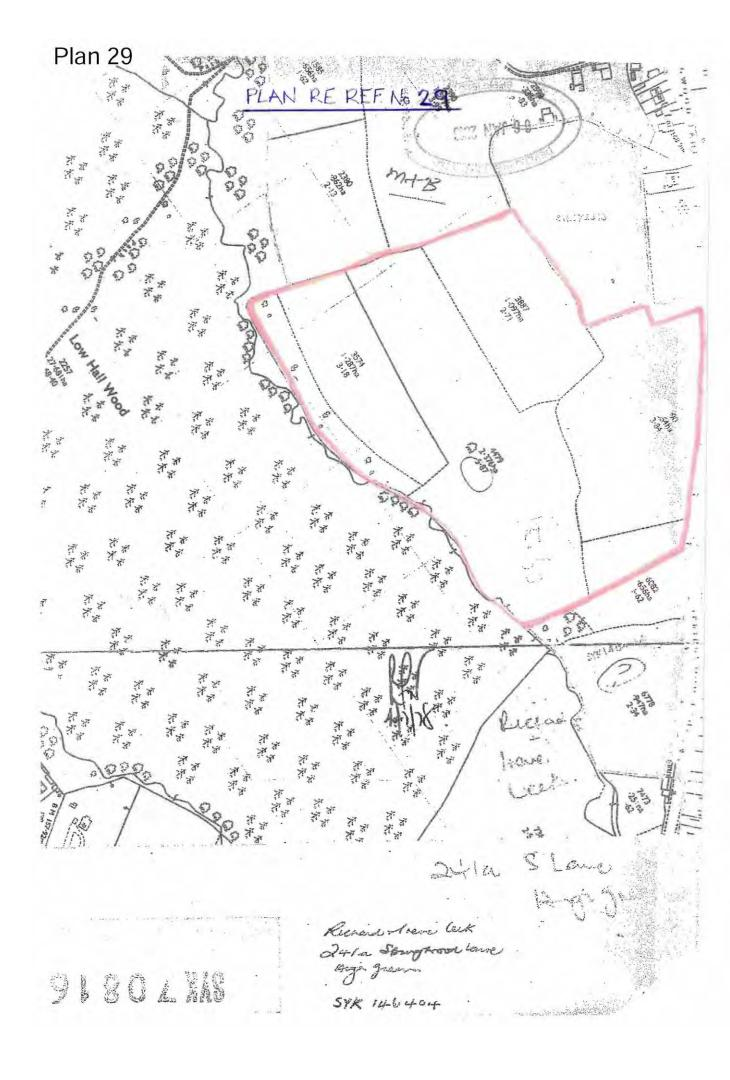


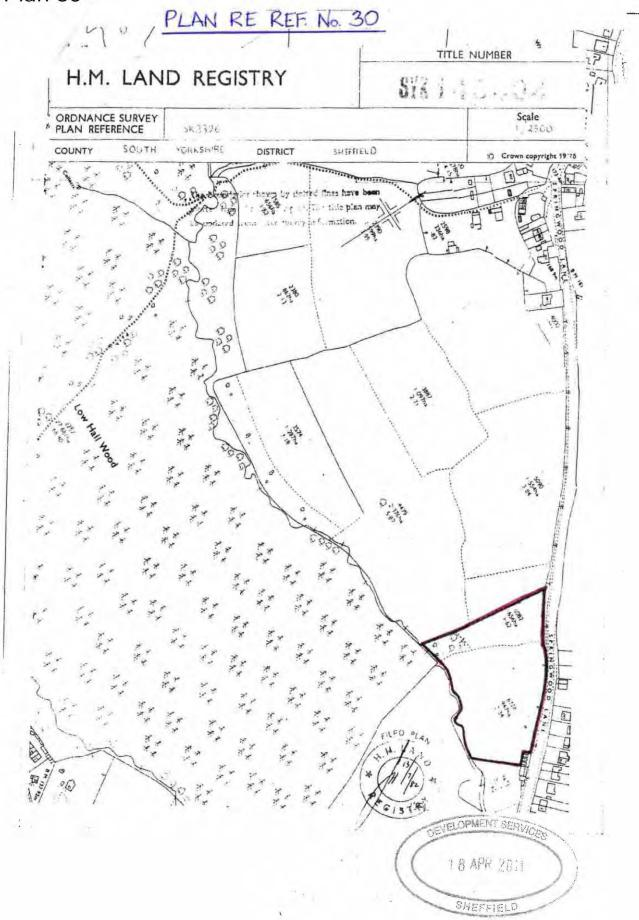


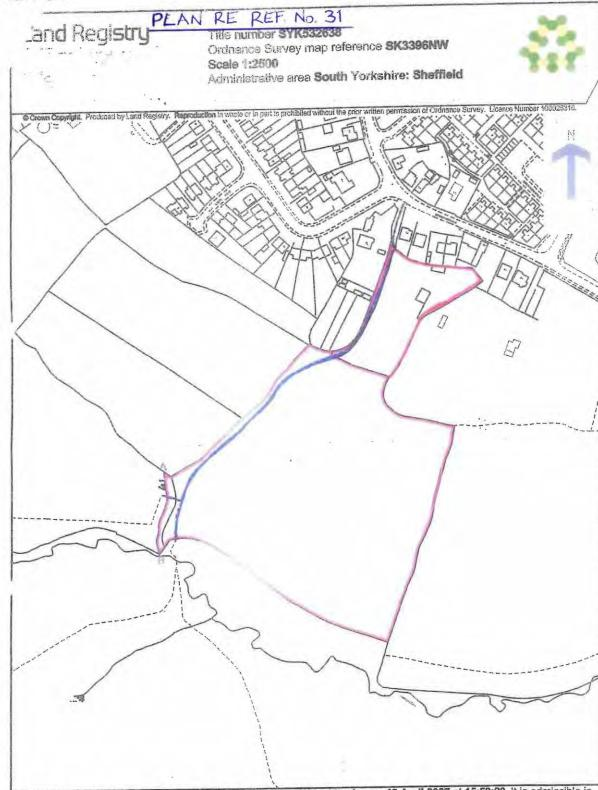








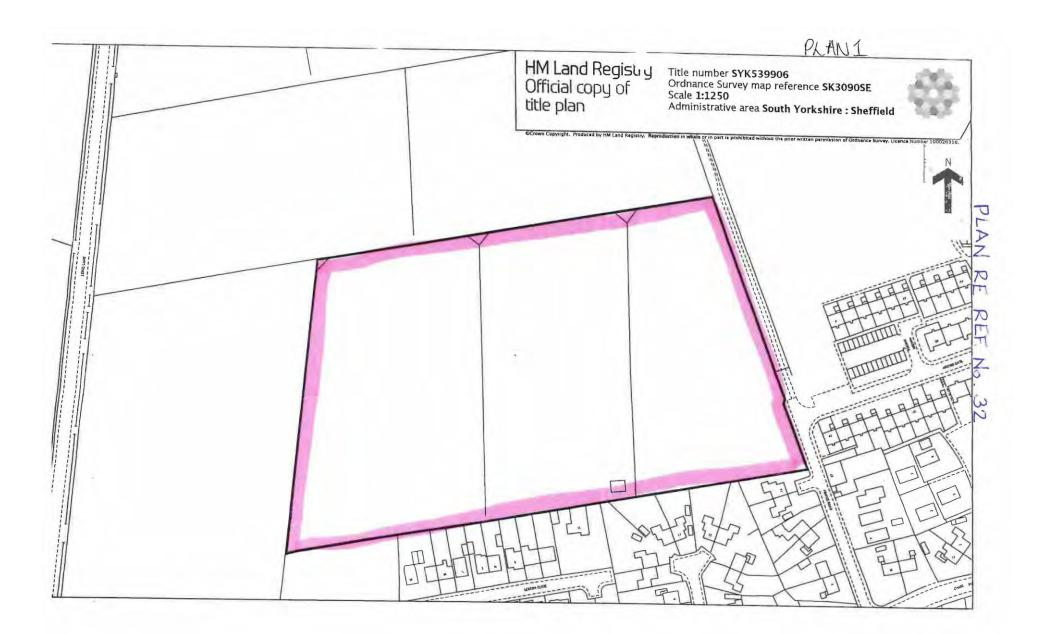


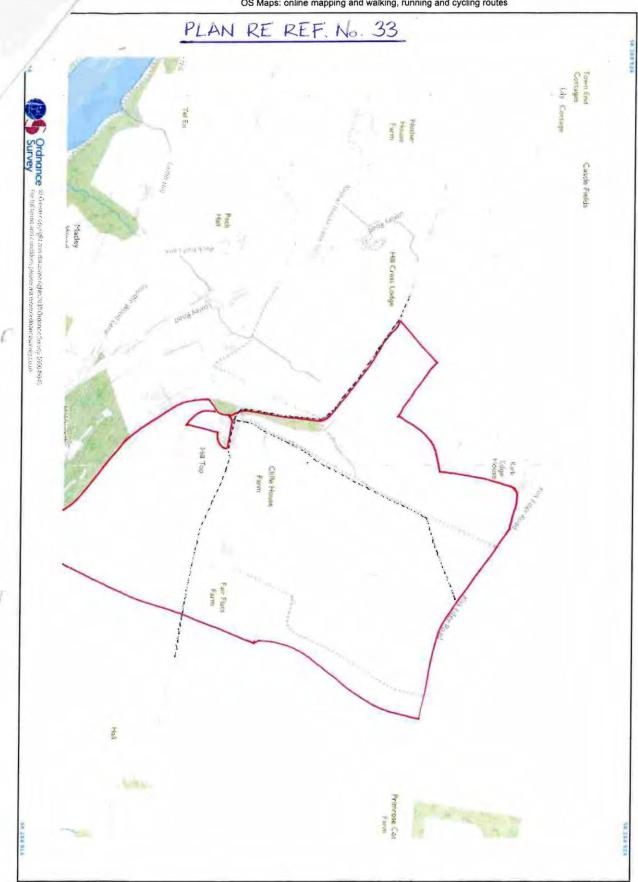


This official copy issued on 18 April 2007 shows the state of this title plan on 18 April 2007 at 15:58:20. It is admissible in evidence to the same extent as the original (s.67 Land Registration Act 2002).

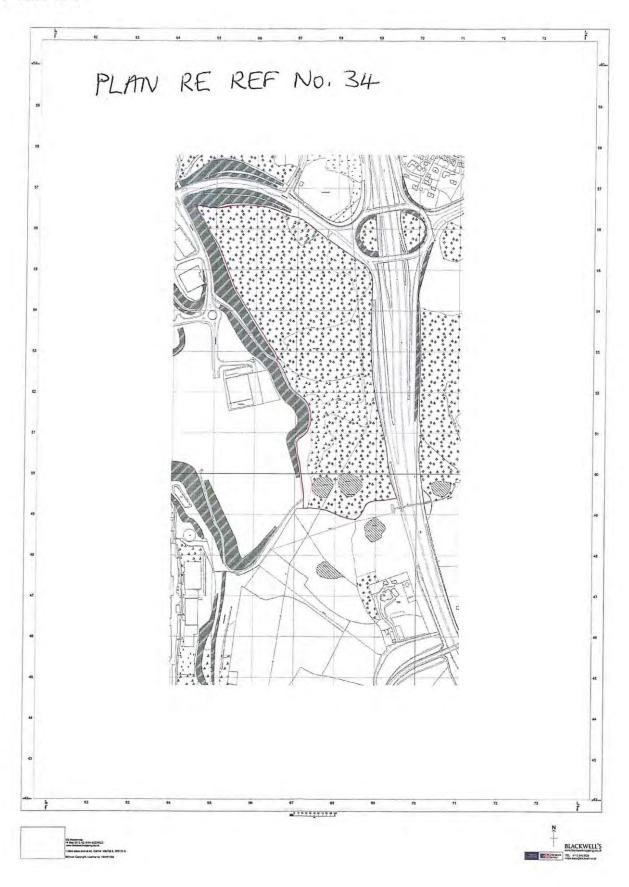
This title plan shows the general position, not the exact line, of the boundaries. It may be subject to distortions in scale. Measurements scaled from this plan may not match measurements between the same points on the ground. See Land Registry Public Guide 7 - Title Plans.

This title is dealt with by Land Registry, Mottingham (Sast) Office.

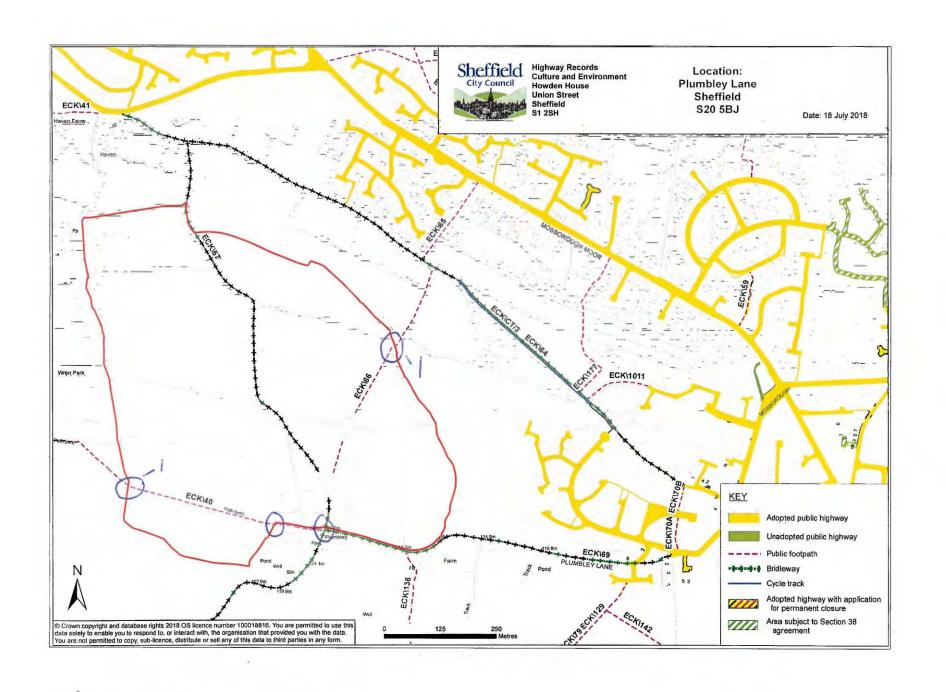




Plan 34



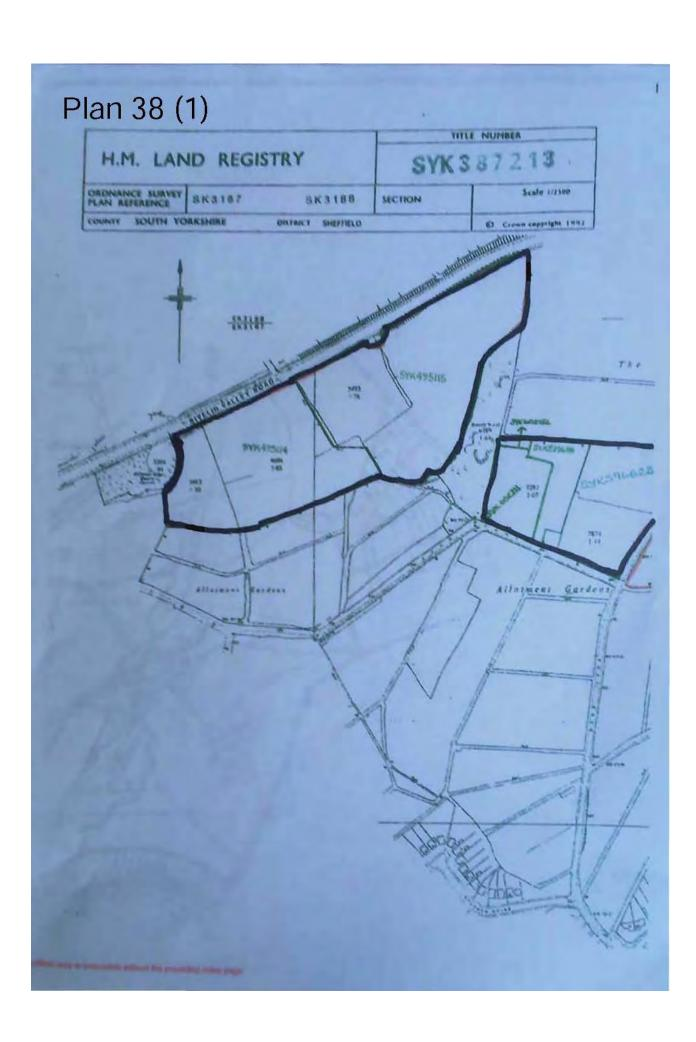






Cycle track 1 (blue) from the west end of the private road (Woofindin Avenue) south to Porter Brook Footpath 2 (red) down the west side of the land

Footpath 3 (red) from the east side of the land, along the private road (Woofindin Avenue), detouring around the rear of the parking garages and then leaving on the western end of Woofindin Avenue Footpath 4 (red) from Footpath 3 at the rear of the parking garages south to join Cycle track 1



H.M. LAND REGISTRY

TITLE NUMBER

SYK386962

ORDINANCE SURYEY PLAN REFERENCE

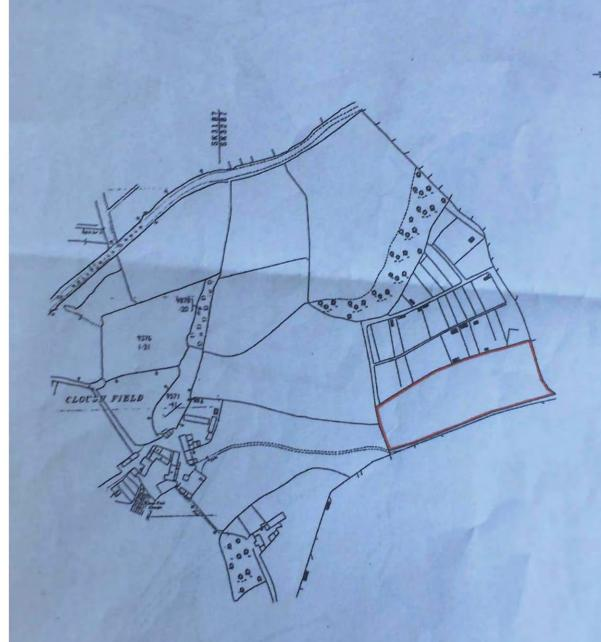
SK 3187 SK3287

SECTION

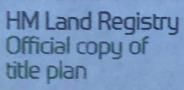
COUNTY SOUTH YORKSHIRE

DISTRICT SHEFFIELD

Crown copyright 1992





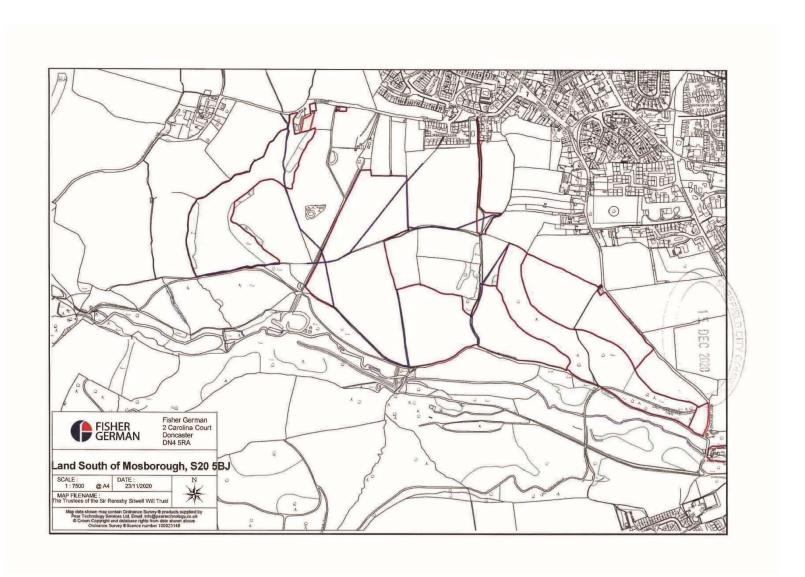


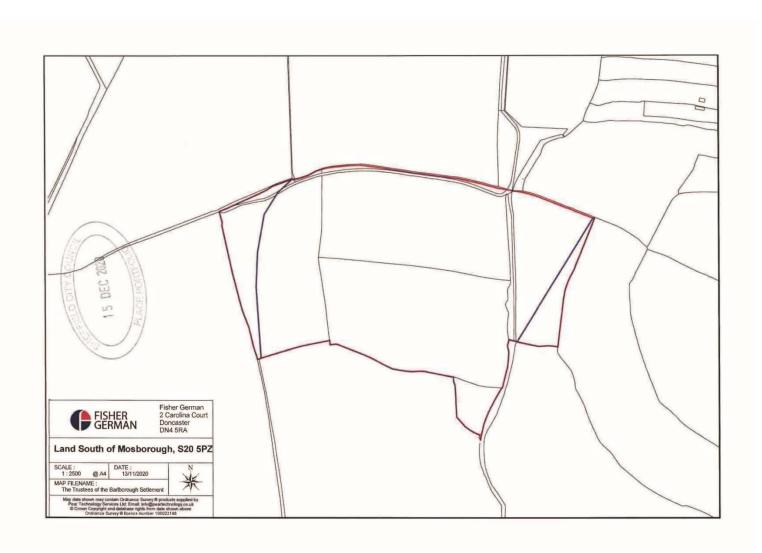
Title number SYK398477
Ordnance Survey map reference SK3187NE
Scale 1:1250
Administrative area South Yorkshire : Sheffield











41 Land South of Plumbley Hall Farm

