Appendix 7 to 2015 SHLAA:

Sites suggested to the Council through the 2014 'Call for Sites' consultation

Appendix 7 is split into two parts due to the size of the document Part 1 – Green Belt and Mix of Green Belt and Existing Urban Area

What is the 'Call for Sites'?

The 'Call for Sites' is an opportunity for individuals and organisations across the city, including landowners and the development industry, to suggest to the Council land or buildings that *could* be developed or put to a different use. The fact that a site has been suggested through the Call for Sites does not mean it will automatically be allocated for development in the new Sheffield Plan.

Why undertake a 'Call for Sites'?

The Strategic Housing Land Availability Assessment (SHLAA) is a process that identifies a pool of *potential* housing sites, against which other policy considerations have to be balanced. All local planning authorities are expected by Government to undertake a SHLAA in order to identify an adequate supply of land for housing.

As part of this process, the <u>Government National Planning Practice Guidance for</u> <u>SHLAAs</u>¹, states that local authorities should issue a call for potential sites and broad locations, to be aimed at as wide an audience as is practicable so that those not normally involved in development have the opportunity to contribute.

It is important to emphasise the status of the SHLAA. It does <u>not</u> allocate land for housing development and does <u>not</u> make policy decisions on which sites should be developed.

2014 'Call for Sites'

A formal 'Call for Sites' consultation took place between 14 July to 22 August 2014, generating suggestions for 205 sites for the Council to consider. A range of brownfield sites and greenfield sites (both in the existing urban area and the Green Belt), were suggested (see Table 1 below).

Some sites were submitted to the Council at too late a stage to be included in the 2015 SHLAA assessment, so these will be included in the 2016 update of the SHLAA.

How sites have been assessed

The suitability of each site suggested to the Council is assessed using the agreed methodology in the Sheffield and Rotherham SHLAA (see chapter 2). Sites will be regarded as **unsuitable** for housing development; *where it would be inconsistent with national planning policies on creating sustainable mixed communities.* This includes:

¹ Section 'Should plan makers issue a call for potential sites and broad locations for development?'; <u>Housing and economic land availability assessment, DCLG, March 2015</u>

- Sites in Excluded Areas (see paragraph 2.22 in SHLAA for explanation)
- Sites in other Environmentally Sensitive or Constrained Areas (see paragraph 2.23 in SHLAA for explanation)

Any Call for Site submissions considered unsuitable, have been categorised as 'Long Term Options' rather than 'No Potential' and have not been included in the potential housing supply. This distinction allows for any future changes to the SHLAA assessment methodology or Local Plan policy, which could mean a site becomes suitable for inclusion at some date in the future.

The suitability of sites in the Green Belt has <u>not</u> been assessed in this year's update of the SHLAA. These sites will be assessed through work on the new Sheffield Plan, as part of a comprehensive Green Belt review and will be included in the 2016 update. The new Plan will look to 2034 and aims to identify additional land for new housing. This could include land currently designated as Green Belt depending on the agreed preferred strategic approach for accommodating future growth. Consultation on Citywide (strategic) Options for Growth is taking place from 1 November to 23 December 2015².

Table 2 provides information on the Green Belt sites suggested to the Council and includes the gross site area for each site. However, no assessment of dwelling capacity has been made at this stage due to the conflict with current national and local planning policies.

Category of sites suggested to the Council	Number of Sites suggested to the Council	Gross Area (Hectares)
Green Belt	116	806
Mix of Green Belt and existing urban area	9	54
Existing urban area	80	216
TOTAL	205	1,076

Table 1: Category and Number of Sites Suggested to the Council during the2014 'Call for Sites'

² City Wide Options for Growth 2034, Sheffield City Council, 2015

³ The figures in Table 1 represent the final assessment of sites submitted to the Council, The figures are slightly different to interim figures which were published on the 1st July 2015, in response to <u>Member's Questions to Full Council, agenda item 9, 1st July 2015</u>. The changes from the interim figures reflect the full review of the sites, and take account of any data anomalies (e.g. duplicate site references) and cross-checks using accurate digital mapping techniques.

Table 2: Green Belt Sites suggested to the Council

Note: The City Council does not consider that these sites are part of the potential supply because they are either in the Green Belt or Countryside Areas. Location maps for these sites are included.

Suitability, Availability, Achievability – for definitions see pages 17, 20 and 22 of SHLAA methodology *Planning Status* – for definitions see Table 4

Ward	SHLAA Site Reference	Site Address	Planning Status	Suitability	Availability	Achievability	Gross Site Area (ha)	Greenfield or Brownfield
			Long Term					
Beauchief & Greenhill	S01098	Land off Hemper Lane, Greenhill, Sheffield, S17	Option - Green Belt	No	Available now	Not achievable	2.57	Greenfield
Beauchief & Greenhill	S02437	Land at Moor View Golf Club, Sheffield, S17 4QU	Long Term Option - Green Belt	No	Available now	Not achievable	4.98	Greenfield/ Brownfield
Beauchief & Greenhill	S02504	Beauchief Nurseries, Beauchief Drive, Sheffield S8	Long Term Option - Green Belt	No	Available after year 6	Not achievable	4.19	Greenfield
Beighton	S00807	Owlthorpe F, Moor Valley, Sheffield, S20 5BB	Long Term Option - Green Belt	No	Available after year 6	Not achievable	3.87	Greenfield
Beighton	S01059	Land between Mosborough Moor and Camdale View, Owlthorpe, Sheffield, S20 5BB	Long Term Option - Green Belt	No	Available after year 6	Not achievable	10.34	Greenfield
Beighton	S01063	Land to the East of Eckington Way, Beighton, Sheffield, S20	Long Term Option - Green Belt	No	Available after year 6	Not achievable	6.1	Greenfield
Beighton	S01064	Land to the West of Woodhouse Avenue, Beighton, Sheffield, S20	Long Term Option - Green Belt	No	Available after year 6	Not achievable	13.97	Greenfield

Ward	SHLAA Site Reference	Site Address	Planning Status	Suitability	Availability	Achievability	Gross Site Area (ha)	Greenfield or Brownfield
Birley	S00802	Former Norton Aerodrome, Norton Avenue, Sheffield, S12 2LA	Long Term Option - Green Belt	No	Available after year 6	Not achievable	18.81	Greenfield/ Brownfield
Birley	S00803	Land Adjacent The Old Dairy, 8 White Lane Gleadless, Sheffield, S12 3GB	Long Term Option - Green Belt	No	Available now	Not achievable	11.65	Greenfield
Birley	S02451	1 and 3 Birley Lane, sheffield, S12 3BP	Long Term Option - Green Belt	No	Available now	Not achievable	0.35	Greenfield/ Brownfield
Birley	S02503	Carterhall Recreation Ground, Carter Hall Lane, Sheffield, S12 3HS	Long Term Option - Green Belt	No	Available after year 6	Not achievable	3.99	Greenfield
Birley	S02672	Curtilage Of The Cottage 5 Birley Lane Sheffield S12 3BP	Full permission but not started (site has permission for 1 dwelling, application reference 14/04554/FUL)	Yes but with policy constraints	Available now	Highly likely	0.11	Brownfield
Crookes	S02383	Land next To 727 Manchester Road Crosspool Sheffield S10 5DQ	Long Term Option - Green Belt	No	Available now	Not achievable	1.24	Greenfield
Darnall	S02303	Sports Ground, 630 Prince Of Wales Road, Sheffield, S9 4ER	Long Term Option - Green Belt	No	Available now		3.56	Greenfield
Darnall	S02407	Land at Handsworth Hall Farm, S13 9AG	Long Term Option - Green Belt	No	Available within next 6 years	Not achievable	65.52	Greenfield

Ward	SHLAA Site Reference	Site Address	Planning Status	Suitability	Availability	Achievability	Gross Site Area (ha)	Greenfield or Brownfield
Dara & Tatlay	S00004	Dyson's Works, Baslow Road, Totley, Sheffield,	Long Term Option - Green	No		Netestisyste	45.00	Greenfield/
Dore & Totley	S00801	S17 3BL Land to the South of Totley	Belt Long Term	No	Available now	Not achievable	15.09	Brownfield
Dore & Totley	S01072	Hall Croft, Totley, Sheffield, S17	Option - Green Belt	No	Available after year 6	Not achievable	28.38	Greenfield
Dore & Totley	S01073	Land to the west of Totley Hall Croft, Totley, Sheffield, S17 4AA	Long Term Option - Green Belt	No	Available after year 6	Not achievable	20.49	Greenfield
Dore & Totley	S01073	Ryecroft Farm, land to the north of Dore Road, Dore, Sheffield, S17 3NE	Long Term Option - Green Belt	No	Available after year 6	Not achievable	32.83	Greenfield
Dore & Totley	S01080	Land adjoining Whirlow Hall Farm, off Fenney Lane, Whirlow, Sheffield, S11	Long Term Option - Green Belt	No	Available after year 6	Not achievable	3.03	Greenfield
Dore & Totley	S01586	Totley Hall Playing Field, Totley Hall Lane, Sheffield, S17 4BD	Long Term Option - Green Belt	No	Available within next 6 years	Not achievable	2.26	Greenfield
Dore & Totley	S02342	Land on the south west side of Long Line, Sheffield, S11 7TX	Long Term Option - Green Belt	No	Available now	Not achievable	5.78	Greenfield
Dore & Totley	S02365	Land to the west side of 28 Dore Road, Dore, Sheffield, S17 3NG	Long Term Option - Green Belt	No	Available now	Not achievable	0.18	Greenfield
Dore & Totley	S02398	Dore and Totley Golf Club, Bradway Road, Sheffield, S17 4QR	Long Term Option - Green Belt	No	Available now	Not achievable	5.38	Greenfield
Dore & Totley	S02412	Holt House Farm, Long Line, S11 7TX	Long Term Option - Green Belt	No	Available now	Not achievable	1.74	Greenfield/ Brownfield

Ward	SHLAA Site Reference	Site Address	Planning Status	Suitability	Availability	Achievability	Gross Site Area (ha)	Greenfield or Brownfield
		75 Limb Lane, Dore,	Long Term Option - Green					
Dore & Totley	S02428	Sheffield S17 3ES	Belt	No	Available now	Not achievable	0.59	Greenfield
Dore & Totley	S02434	Land off Long Line, northwest of and adjacent to Holt House Farm, S11 7TX	Long Term Option - Green Belt	No	Available now	Not achievable	1.66	Greenfield
Dore & Totley	S02440	Land at Newfield Lane, Dore, S17 3DQ	Long Term Option - Green Belt	No	Available now	Not achievable	5.39	Greenfield/ Brownfield
Dore & Totley	S02442	Land to the east of Old Hay Lane, Totley Brook, Sheffield, S17 3GN	Long Term Option - Green Belt	No	Available now	Not achievable	3.04	Greenfield
Dore & Totley	S02447	Penny Lane, Totley, S17 3AX	Long Term Option - Green Belt	No	Available now	Not achievable	0.9	Greenfield
Dore & Totley	S02492	Land to south east of Mickley Lane, Sheffield, S17	Long Term Option - Green Belt	No	Available after year 6	Not achievable	7.53	Greenfield
Dore & Totley	S02495	Land to rear of 51 to 65 Limb Lane, Sheffield, S17	Long Term Option - Green Belt	No	Available after year 6	Not achievable	9.94	Greenfield
Dore & Totley	S02511	Whirlow Playing Field, Limb Lane, Sheffield, S17 3ES	Long Term Option - Green Belt	No	Available after year 6	Not achievable	13.71	Greenfield
East Ecclesfield	S01195	Land between Creswick Lane and Yew Lane, Ecclesfield, Sheffield, S35	Long Term Option - Green Belt	No	Available after year 6	Not achievable	16.44	Greenfield
East Ecclesfield	S01196	Land off Wheel Lane, Ecclesfield, Sheffield, S35	Long Term Option - Green Belt	No	Available after year 6	Not achievable	15.77	Greenfield

Ward	SHLAA Site Reference	Site Address	Planning Status	Suitability	Availability	Achievability	Gross Site Area (ha)	Greenfield or Brownfield
East Ecclesfield	S01208	Land to the south of Chapel Road, Chapeltown, Sheffield, S35 1EF	Long Term Option - Green Belt	No	Available now	Not achievable	6.55	Greenfield
East Ecclesfield	S02240	3 White Lane, Chapeltown, Sheffield, S35 2YG	Under construction (site has planning permission for 3 dwellings, application references 14/01712/FUL and 13/02697/FUL)	Yes but with policy constraints	Available now	Highly likely	0.21	Brownfield
East Ecclesfield	S02370	Whitley Lane, Ecclesfield, Near Sheffield S35 9ZD	Long Term Option - Green Belt	No	Available now	Not achievable	4.17	Greenfield
East Ecclesfield	S02375	75-103 Town End Road, Ecclesfield, S35 9YX	Long Term Option - Green Belt	No	Available now	Not achievable	0.2	Greenfield
East Ecclesfield	S02393	Land between 19-79 Chapeltown Road,Sheffield, S35 3WD	Long Term Option - Green Belt	No	Available now	Not achievable	1.59	Greenfield
East Ecclesfield	S02431	Land off Loicher Lane, west, northwest of Butterthwaite Farm, S35 9WA	Long Term Option - Green Belt	No	Available now	Not achievable	2.45	Greenfield/ Brownfield
East Ecclesfield	S02467	Shardlow Sports Ground, Nether Lane, Ecclesfield, S35 9ZX	Long Term Option - Green Belt	No	Available now	Not achievable	7.41	Greenfield/ Brownfield

Ward	SHLAA Site Reference	Site Address	Planning Status	Suitability	Availability	Achievability	Gross Site Area (ha)	Greenfield or Brownfield
		Thorpe Hesley Cricket Ground, Smithy Wood	Long Term					
East		Road, Chapeltown,	Option - Green		Available within			
Ecclesfield	S02475	Sheffield, S61 2SE	Belt	No	next 6 years	Not achievable	2.32	Greenfield
		White Lane Cricket Club,	Long Term					
East		White Lane, Chapeltown,	Option - Green					
Ecclesfield	S02476	Sheffield, S35 2YH	Belt	No	Available now	Not achievable	2.45	Greenfield
			Long Term					
		Land to east of Whiteley	Option - Green		Available after			Greenfield/
Ecclesall	S01084	Wood Road, Sheffield, S11	Belt	No	year 6	Not achievable	4.89	Brownfield
		Bents Green Nurseries, Muskoka Avenue, Bents	Long Term Option - Green					Greenfield/
Ecclesall	S01085	Green, S11 7RL	Belt	No	Available now	Not achievable	0.61	Brownfield
Looioouii	001000	Land to the north of	Long Term	110			0.01	Diowinicia
		Ringinglow Road, Bents	Option - Green		Available after			
Ecclesall	S01238	Green, Sheffield, S11	Belt	No	year 6	Not achievable	6.76	Greenfield
		Land to south and west of	Long Term					
		Whiteley Wood Road,	Option - Green		Available after			
Ecclesall	S02491	Sheffield, S11 7TJ	Belt	No	year 6	Not achievable	16.1	Greenfield
		King Edward Playing Fields Whiteley Wood Road	Long Term Option - Green		Available after			
Ecclesall	S02497	Sheffield S11 7FF	Belt	No	year 6	Not achievable	4.09	Greenfield
Looicsail	002437		Long Term		year o		4.00	Oreenneid
		Land off Brookhouse Hill,	Option - Green					
Fulwood	S01086	Fulwood, Sheffield, S10	Belt	No	Available now	Not achievable	3.32	Greenfield
		Lodge Moor Sports	Long Term					
		Ground, Crimicar Lane,	Option - Green				•	
Fulwood	S01265	Sheffield, S10 4EP	Belt	No	Available now	Not achievable	3.77	Greenfield
		Land north of Woofindin	Long Term					
Fulwood	S02364	Avenue, Fulwood, Sheffield, S11 7FG	Option - Green Belt	No	Available now	Not achievable	1.13	Greenfield

Ward	SHLAA Site Reference	Site Address	Planning Status	Suitability	Availability	Achievability	Gross Site Area (ha)	Greenfield or Brownfield
		Land of Blackbrook Road,	Long Term Option - Green					
Fulwood	S02390	S10 4PA	Belt	No	Available now	Not achievable	3.14	Greenfield
		Fields alongside A57 Manchester Rd, Crosspool,	Long Term Option - Green					
Fulwood	S02436	Sheffield, S10	Belt	No	Available now	Not achievable	26.35	Greenfield
Fulwood	S02454	Land at Lodge Moor Road, Sheffield, S10 4LU	Long Term Option - Green Belt	No	Available now	Not achievable	7.01	Greenfield
Fulwood	S02456	Land to the south of Lodge Moor Road, Sheffield, S10 4LU	Long Term Option - Green Belt	No	Available now	Not achievable	2.26	Greenfield
Graves Park	S02430	Land off Cinderhill Lane, Norton, Sheffield S8 8JA	Long Term Option - Green Belt	No	Available now	Not achievable	0.74	Greenfield
Graves Park	S01219	Field To The West Of Bochum Parkway And South Of Norton Avenue, Sheffield, S14 1BP	Long Term Option - Green Belt	No	Available now	Not achievable	4.85	Greenfield
		Oakes Park off Bochum Parkway, Norton, Sheffield,	Long Term Option - Green	Ne		Netestievelle		
Graves Park Mosborough	S01220 S00805	S8 8BA Land to the South of Mosborough Moor and East of Rose Hill Avenue, Sheffield, S20 5AY	Belt Long Term Option - Green Belt	No	Available now Available within next 6 years	Not achievable	<u>27.88</u> 4.81	Greenfield
Mosborough	S01056	Land to west of Elm Crescent, Mosborough, Sheffield, S20 5AS	Long Term Option - Green Belt	No	Available now	Not achievable	23.19	Greenfield

Ward	SHLAA Site Reference	Site Address	Planning Status	Suitability	Availability	Achievability	Gross Site Area (ha)	Greenfield or Brownfield
Mosborough	S02409	Land at Haven Farm, Quarry Hill, S12 3XF	Long Term Option - Green Belt	No	Available within next 6 years	Not achievable	18.18	Greenfield
Mosborough	S02524	Land West of Helmsley Avenue Sheffield, Sheffield, S20	Long Term Option - Green Belt	No	Available now	Not achievable	0.35	Greenfield
Richmond	S02505	Land adjacent to Spinkhill Drive, Sheffield S13	Long Term Option - Green Belt	No	Available after year 6	Not achievable	10.74	Greenfield
Shiregreen & Brightside	S02506	Land to rear of Hartley Brook Avenue and Godric Road, Sheffield, S5	Long Term Option - Green Belt	No	Available after year 6	Not achievable	12.27	Greenfield
Stannington	S00790	Hepworth's Refractory, off Rowell Lane, Loxley, Sheffield, S6 6SX	Long Term Option - Green Belt	No	Available now	Not achievable	25.33	Greenfield/ Brownfield
Stannington	S01124	Land east of South View Rise/ north of Rodney Hill, Loxley, Sheffield, S6 6SG	Long Term Option - Green Belt	No	Available now	Not achievable	2.08	Greenfield
Stannington	S01127	Land to the south of Loxley Road, Loxley, Sheffield, S6 6RR	Long Term Option - Green Belt	No	Available after year 6	Not achievable	8.81	Greenfield
Stannington	S01131	Land to the west of Long Lane, Stannington, Sheffield, S6 6ED	Long Term Option - Green Belt	No	Available after year 6	Not achievable	14.55	Greenfield
Stannington	S01169	Land Opposite Spout House, Spout Lane, Sheffield S6 6EF	Long Term Option - Green Belt	No	Available after year 6	Not achievable	3.29	Greenfield
Stannington	S01263	Griff Works, Stopes Road, Stannington, S6 6BW	Long Term Option - Green Belt	No	Available now	Not achievable	5.03	Greenfield/ Brownfield

Ward	SHLAA Site Reference	Site Address	Planning Status	Suitability	Availability	Achievability	Gross Site Area (ha)	Greenfield or Brownfield
		Land north east side of Worrall Road, Worrall	Long Term Option - Green					
Stannington	S02362	Sheffield, S35	Belt	No	Available now	Not achievable	13.02	Greenfield
Stannington	S02363	Land between Wadsley Grove and 325 Worrall Road, Wadsley, S64BE	Long Term Option - Green Belt	No	Available now	Not achievable	0.15	Greenfield
Stannington	S02391	Land off Boggard Lane, Worrall, S35	Long Term Option - Green Belt	No	Available within next 6 years	Not achievable	8.12	Greenfield
Stannington	S02400	Land to West of France Road, Loxley, Sheffield, S6	Long Term Option - Green Belt	No	Available now	Not achievable	3.38	Greenfield
Stannington	S02421	Land off Kirk Edge Road, Worrall, Sheffield, S35	Long Term Option - Green Belt	No	Available now	Not achievable	1.44	Greenfield
Stannington	S02430	Land at Little Parkside Farm, Parkside Lane, Stannington, Sheffield, S6 6ED	Long Term Option - Green Belt	No	Available now	Not achievable	1.71	Greenfield/ Brownfield
Stannington	S02433	land opposite 114 Long Lane, Worrall S35 0AF	Long Term Option - Green Belt	No	Available now	Not achievable	4.6	Greenfield
Stannington	S02439	Mount View Farm, Sykehouse Lane, Sheffield S6 6HG	Long Term Option - Green Belt	No	Available now	Not achievable	1.23	Greenfield/ Brownfield
Stannington	S02485	Land to west of 823 Stannington Road, Sheffield, S6 6AP	Long Term Option - Green Belt	No	Available now	Not achievable	0.27	Greenfield
Stannington	S02493	Land off Spout Lane, Sheffield, S6	Long Term Option - Green Belt	No	Available after year 6	Not achievable	8.32	Greenfield

Ward	SHLAA Site Reference	Site Address	Planning Status	Suitability	Availability	Achievability	Gross Site Area (ha)	Greenfield or Brownfield
		Land to South of Kirk Edge Road, Worrall, Sheffield,	Long Term Option - Green					
Stannington	S02507	S35	Belt	No	Available now	Not achievable	1.66	Greenfield
		Land at Hillsborough Golf Club, Worrall Road,	Long Term Option - Green					
Stannington	S02675	Sheffield, S6 4BE Land off Townend Lane	Belt Long Term	No	Available now	Not achievable	1	Greenfield
Stocksbridge & Upper Don	S01160	(west site), Deepcar, Sheffield, S36	Option - Green Belt	No	Available within next 6 years	Not achievable	4.82	Greenfield
Stocksbridge & Upper Don	S01161	Land off Townend Lane (east site), Deepcar, Sheffield, S36	Long Term Option - Green Belt	No	Available now	Not achievable	3.99	Greenfield
Stocksbridge & Upper Don	S01187	Land east of Langsett Road North, Oughtibridge, Sheffield, S35 0DN	Long Term Option - Green Belt	No	Available now	Not achievable	3.36	Greenfield
Stocksbridge & Upper Don	S01191	Land To West And South Of Wharncliffe Side Primary School, Brightholmlee Lane, Sheffield, S35 0DD	Long Term Option - Green Belt	No	Available now	Not achievable	7.12	Greenfield
Stocksbridge & Upper Don	S02374	Land north of Wheel Lane Oughtibridge Sheffield S35 0HU	Long Term Option - Green Belt	No	Available now	Not achievable	0.23	Greenfield
Stocksbridge & Upper Don	S02394	Land Adjacent To Briarwood, Wheel Lane, Oughtibridge, Sheffield, S35 0HU	Long Term Option - Green Belt	No	Available now	Not achievable	1.55	Greenfield
Stocksbridge & Upper Don	S02396	Land at Cockshutts Lane, Sheffield, S35 0FX	Long Term Option - Green Belt	No	Available now	Not achievable	3.72	Greenfield

Ward	SHLAA Site Reference	Site Address	Planning Status	Suitability	Availability	Achievability	Gross Site Area (ha)	Greenfield or Brownfield
Stocksbridge & Upper Don	S02425	Land East of Former Steelworks, Stocksbridge, S36 2TB	Long Term Option - Green Belt	No	Available now	Not achievable	2.01	Greenfield
Stocksbridge & Upper Don	S02453	Land east of main road, S35	Long Term Option - Green Belt	No	Available now	Not achievable	0.61	Greenfield
Stocksbridge & Upper Don	S02498	Land north of Damasel Lane, Wharncliffe Side, Sheffield S35	Long Term Option - Green Belt	No	Available after year 6	Not achievable	3.95	Greenfield
Stocksbridge & Upper Don	S02501	Land to west of Hollin Bust Farm, Hollin Busk Lane, Stocksbridge, S36	Long Term Option - Green Belt	No	Available after year 6	Not achievable	0.46	Greenfield
Stocksbridge & Upper Don	S02594	Land between junction with Long Lane and Cockshutts Lane, Sheffield, S35 0FX	Long Term Option - Green Belt	No	Available now	Not achievable	0.12	Greenfield
West Ecclesfield	S01129	Holme Lane Farm, off Salt Box Lane/ Fox Hill Road, Grenoside, Sheffield, S6 1HF	Long Term Option - Green Belt	No	Available within next 6 years	Not achievable	7.95	Greenfield
West Ecclesfield	S01199	Land to the north of Wheel Lane, Grenoside, Sheffield, S35 8RN	Long Term Option - Green Belt	No	Available now	Not achievable	6.65	Greenfield
West Ecclesfield	S01213	Land to the south of Springwood Lane, High Green, Sheffield S35 4JQ	Long Term Option - Green Belt	No	Available after year 6	Not achievable	10.24	Greenfield
West Ecclesfield	S01218	Land off Oak Lodge Road, High Green, Sheffield, S35 4QB	Long Term Option - Green Belt	No	Available now	Not achievable	0.54	Greenfield
West Ecclesfield	S02404	Land to west of Greaves Lane, High Green, Sheffield, S35 4GR	Long Term Option - Green Belt	No	Available now	Not achievable	0.85	Greenfield

Ward	SHLAA Site Reference	Site Address	Planning Status	Suitability	Availability	Achievability	Gross Site Area (ha)	Greenfield or Brownfield
West		Land North Cinder Hill	Long Term Option - Green		Available after			
Ecclesfield	S02494	Lane, Sheffield, S35	Belt	No	year 6	Not achievable	11.38	Greenfield
West Ecclesfield	S02509	Field Opposite Crown Filling Station, Potter Hill Lane, Sheffield, S35 4QB	Long Term Option - Green Belt	No	Available now	Not achievable	4.13	Greenfield
West Ecclesfield	S02592	Land Fronting Skew Hill Lane and Fox Hill Road, Grenoside, Sheffield, S35 8QW	Long Term Option - Green Belt	No	Available now	Not achievable	8.89	Greenfield/ Brownfield
West Ecclesfield	S02593	Oak Lodge Farm, Thompson Hill, High Green, Sheffield, S35 4JT	Long Term Option - Green Belt	No	Available now	Not achievable	6.4	Greenfield/ Brownfield
West Ecclesfield	S02600	Land to East of Horbury Lane, Sheffield, S35 1UB	Long Term Option - Green Belt	No	Available now	Not achievable	2.5	Greenfield
West Ecclesfield	S02601	Land to South of Horbury Lane, Sheffield S35 1UB	Long Term Option - Green Belt	No	Available now	Not achievable	6.23	Greenfield/ Brownfield
Woodhouse	S01104	Land to the east of Bramley Lane/ Ritchworth Road, Handsworth, Sheffield, S13	Long Term Option - Green Belt	No	Available after vear 6	Not achievable	5.42	Greenfield
Woodhouse	S01105	Land to west of Beaver Hill Road/ Beaver Avenue, Handsworth, Sheffield, S13	Long Term Option - Green Belt	No	Available after year 6	Not achievable	29.42	Greenfield
Woodhouse	S01118	Sports Field behind Handsworth Grange Road, Handsworth, Sheffield, S13 9BZ	Long Term Option - Green Belt	No	Available now	Not achievable	1.81	Greenfield

Ward	SHLAA Site Reference	Site Address	Planning Status	Suitability	Availability	Achievability	Gross Site Area (ha)	Greenfield or Brownfield
		Allotments off Handsworth	Long Term					
		Road, Handsworth,	Option - Green		Available within			
Woodhouse	S01119	Sheffield, S13 9BZ	Belt	No	next 6 years	Not achievable	3.95	Greenfield
		Orchard Field behind	Long Term					
		Handsworth Grange Road,	Option - Green					
Woodhouse	S01120	Handsworth, Sheffield, S13	Belt	No	Available now	Not achievable	0.52	Greenfield
Woodhouse	S02468	Shirebrook Fields, Spa Lane, Sheffield, S13	Long Term Option - Green Belt	No	Available now	Not achievable	3.02	Greenfield
Woodhouse	S02496	Land off Stone Lane, Sheffield, S13	Long Term Option - Green Belt	No	Available after year 6	Not achievable	5.84	Greenfield
Woodhouse	S02499	Site to south of Water Slacks Road, Sheffield, S13	Long Term Option - Green Belt	No	Available after year 6	Not achievable	0.51	Greenfield
Woodhouse	S02500	Land to north of Water Slacks Lane, Sheffield, S13	Long Term Option - Green Belt	No	Available after year 6	Not achievable	1.25	Greenfield
Woodhouse	S02502	Land to west of Beaver Hill Road, Sheffield, S13	Long Term Option - Green Belt	No	Available after year 6	Not achievable	2.37	Greenfield



Site Suggested to the Council in the Green Belt

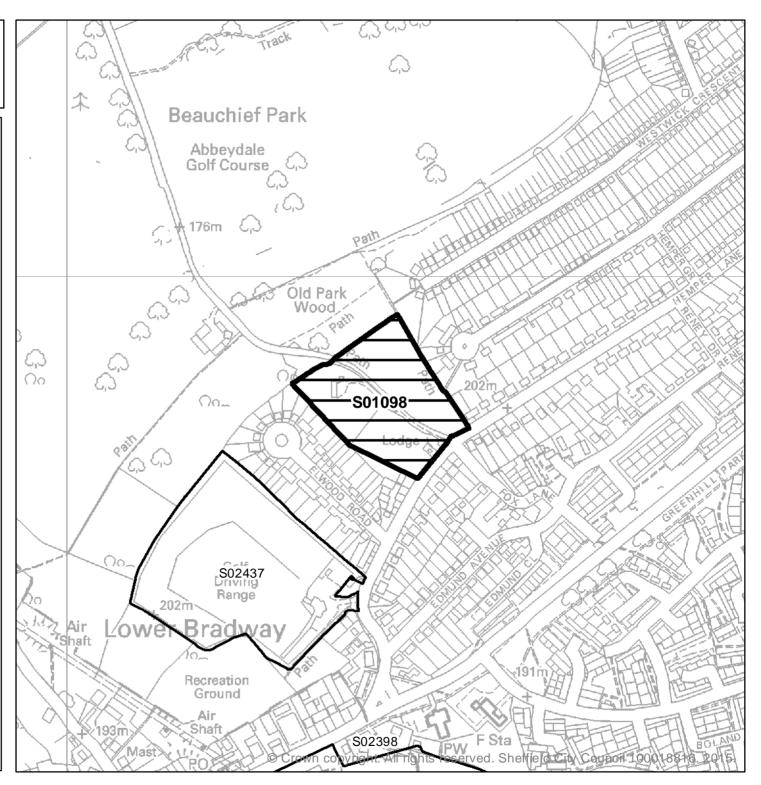
The suitability of sites in the Green Belt has <u>not</u> been assessed.

The SHLAA does <u>not</u> allocate land for housing development and does <u>not</u> make policy decisions on which sites should be developed.

Ward: Beauchief and Greenhill Site Reference: S01098 Address: Land off Hemper Lane, Greenhill, Sheffield, S17 Gross Area: 2.57ha

Planning Authority Boundary

Scale: 1:5,000





Site Suggested to the Council in the Green Belt

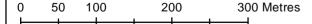
The suitability of sites in the Green Belt has <u>not</u> been assessed.

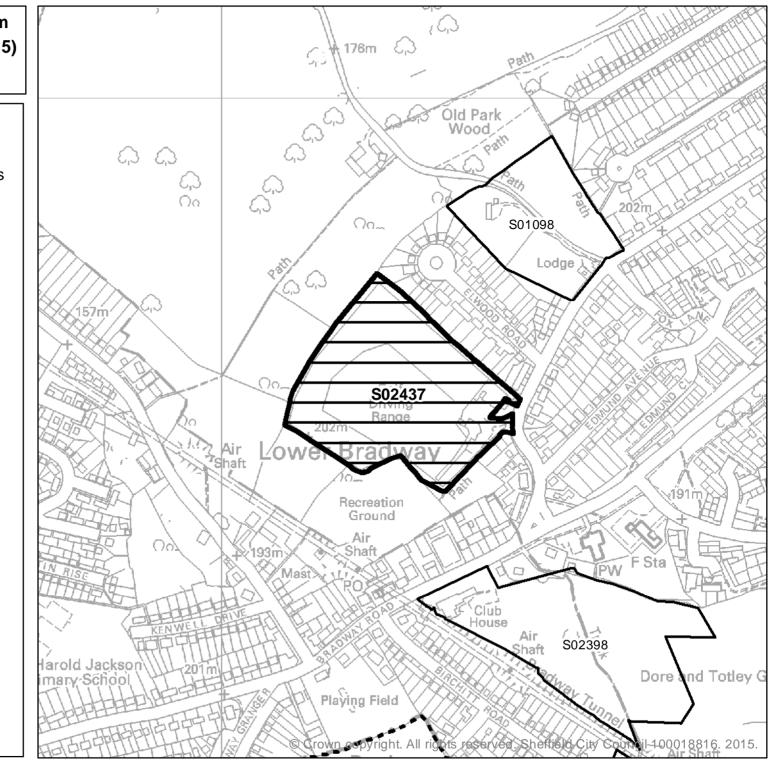
The SHLAA does <u>not</u> allocate land for housing development and does <u>not</u> make policy decisions on which sites should be developed.

Ward: Beauchief and Greenhill Site Reference: S02437 Address: Land at Moor View Golf Club, Sheffield, S17 4QU Gross Area: 4.98ha

Planning Authority Boundary

Scale: 1:5,000







Site Suggested to the Council in the Green Belt

The suitability of sites in the Green Belt has <u>not</u> been assessed.

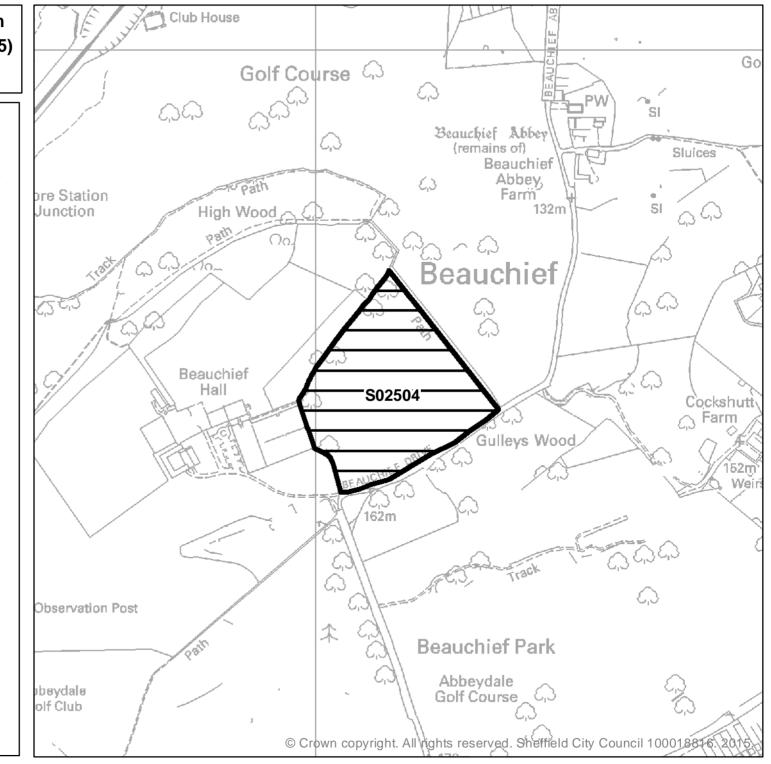
The SHLAA does <u>not</u> allocate land for housing development and does <u>not</u> make policy decisions on which sites should be developed.

Ward: Beauchief and Greenhill Site Reference: S02504 Address: Beauchief Nurseries, Beauchief Drive, Sheffield S8 Gross Area: 4.19ha

Planning Authority Boundary

Scale: 1:5,000

0





Site Suggested to the Council in the Green Belt

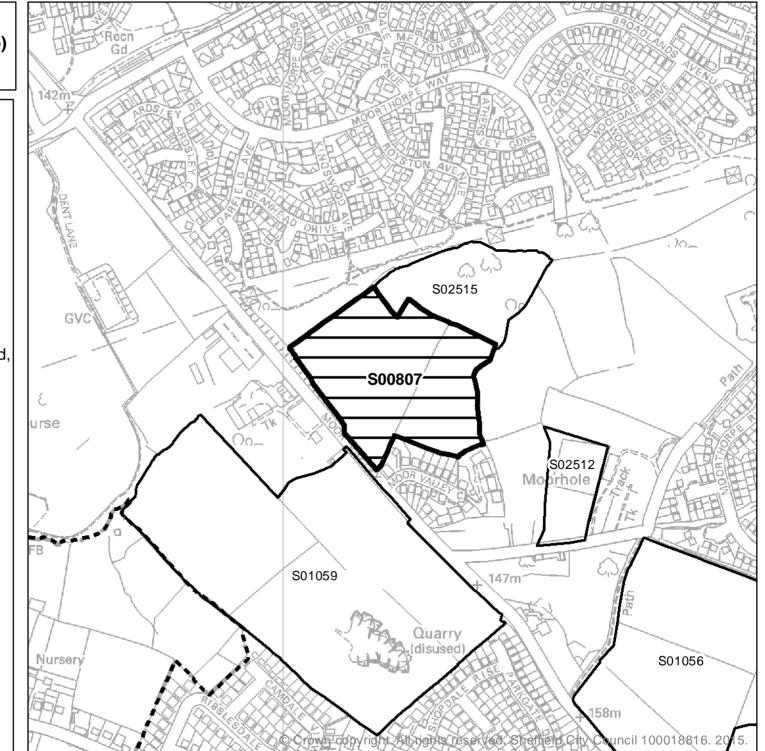
The suitability of sites in the Green Belt has <u>not</u> been assessed.

The SHLAA does <u>not</u> allocate land for housing development and does <u>not</u> make policy decisions on which sites should be developed.

Ward: Beighton Site Reference: S00807 Address: Owlthorpe F, Moor Valley, Sheffield, S20 5BB Gross Area: 3.87ha

Planning Authority Boundary

Scale: 1:5,000





Site Suggested to the Council in the Green Belt

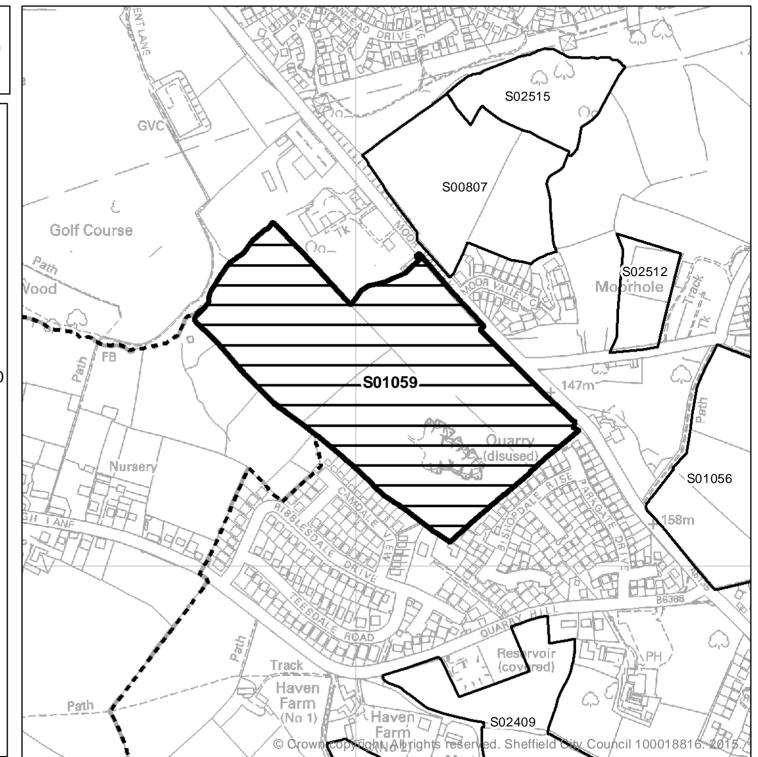
The suitability of sites in the Green Belt has <u>not</u> been assessed.

The SHLAA does <u>not</u> allocate land for housing development and does <u>not</u> make policy decisions on which sites should be developed.

Ward: Beighton Site Reference: S01059 Address: Land between Mosborough Moor and Camdale View, Owlthorpe, Sheffield, S20 5BB Gross Area: 10.34ha

Planning Authority Boundary

Scale: 1:5,000





Site Suggested to the Council in the Green Belt

The suitability of sites in the Green Belt has <u>not</u> been assessed.

The SHLAA does <u>not</u> allocate land for housing development and does <u>not</u> make policy decisions on which sites should be developed.

Ward: Beighton Site Reference: S01063 Address: Land to the East of Eckington Way, Beighton, Sheffield, S20 Gross Area: 6.1ha

Planning Authority Boundary

Scale: 1:5,000





Site Suggested to the Council in the Green Belt

The suitability of sites in the Green Belt has <u>not</u> been assessed.

The SHLAA does <u>not</u> allocate land for housing development and does <u>not</u> make policy decisions on which sites should be developed.

Ward: Beighton Site Reference: S01064 Address: Land to the West of Woodhouse Avenue, Beighton, Sheffield, S20 Gross Area: 13.97ha

Planning Authority Boundary

Scale: 1:5,000





Site Suggested to the Council in the Green Belt

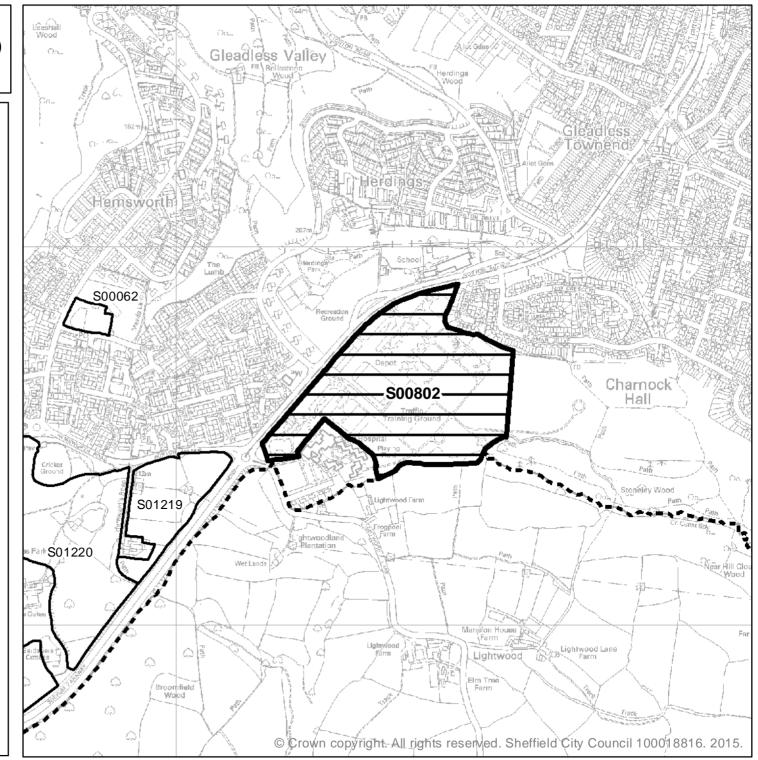
The suitability of sites in the Green Belt has <u>not</u> been assessed.

The SHLAA does <u>not</u> allocate land for housing development and does <u>not</u> make policy decisions on which sites should be developed.

Ward: Birley Site Reference: S00802 Address: Former Norton Aerodrome, Norton Avenue, Sheffield, S12 2LA Gross Area: 18.81ha

Planning Authority Boundary

Scale: 1:10,000





Site Suggested to the Council in the Green Belt

The suitability of sites in the Green Belt has <u>not</u> been assessed.

The SHLAA does <u>not</u> allocate land for housing development and does <u>not</u> make policy decisions on which sites should be developed.

Ward: Birley Site Reference: S00803 Address: Land Adjacent The Old Dairy, 8 White Lane Gleadless, Sheffield, S12 3GB Gross Area: 11.65ha

Planning Authority Boundary

Scale: 1:5,000





Site Suggested to the Council in the Green Belt

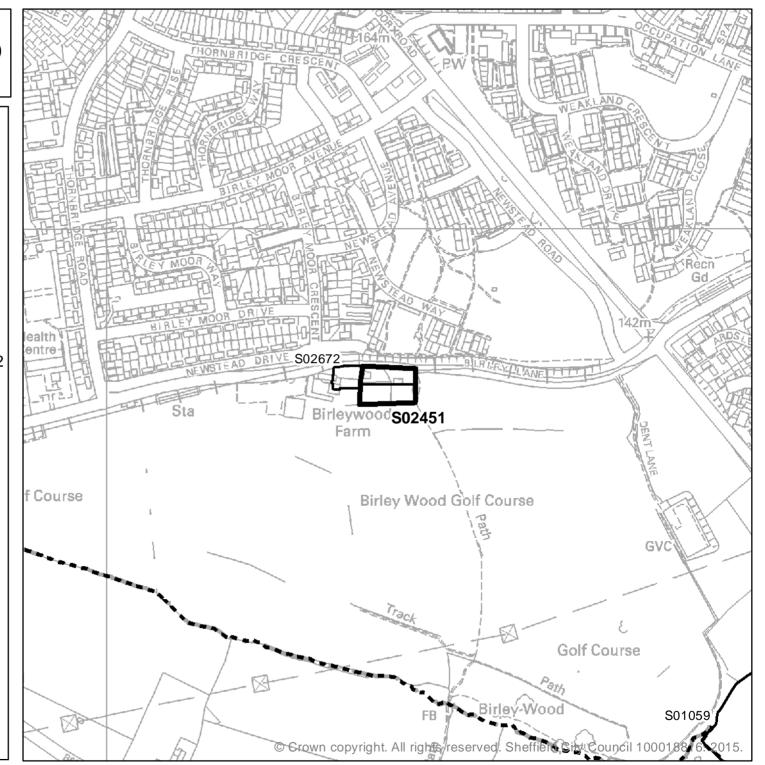
The suitability of sites in the Green Belt has <u>not</u> been assessed.

The SHLAA does <u>not</u> allocate land for housing development and does <u>not</u> make policy decisions on which sites should be developed.

Ward: Birley Site Reference: S02451 Address: 1 and 3 Birley Lane, sheffield, S12 3BP Gross Area: 0.35ha



Scale: 1:5,000






Site Suggested to the Council in the Green Belt

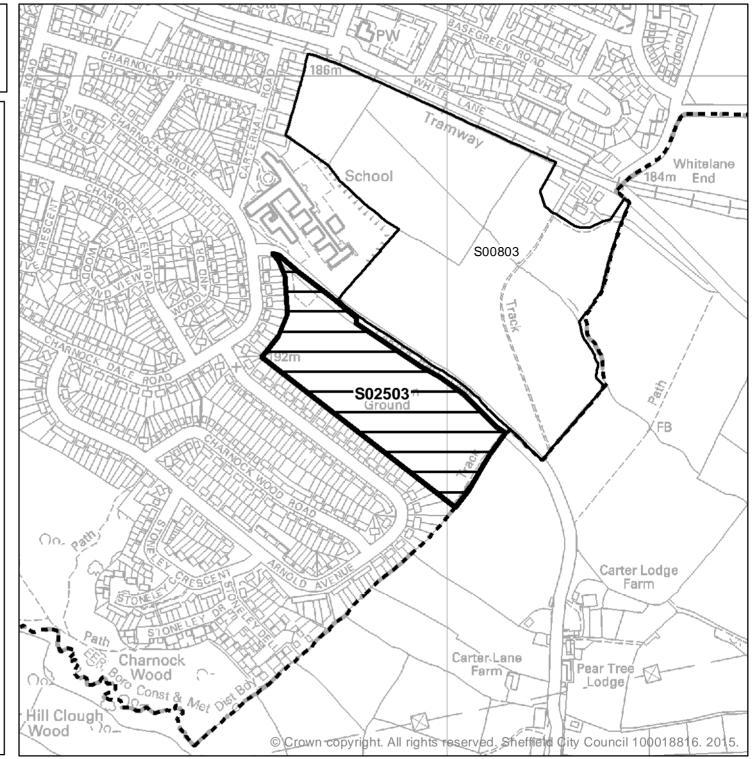
The suitability of sites in the Green Belt has <u>not</u> been assessed.

The SHLAA does <u>not</u> allocate land for housing development and does <u>not</u> make policy decisions on which sites should be developed.

Ward: Birley Site Reference: S02503 Address: Carterhall Recreation Ground, Carter Hall Lane, Sheffield, S12 3HS Gross Area: 3.99ha



Scale: 1:5,000





Site Suggested to the Council in the Green Belt

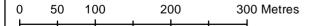
The suitability of sites in the Green Belt has <u>not</u> been assessed.

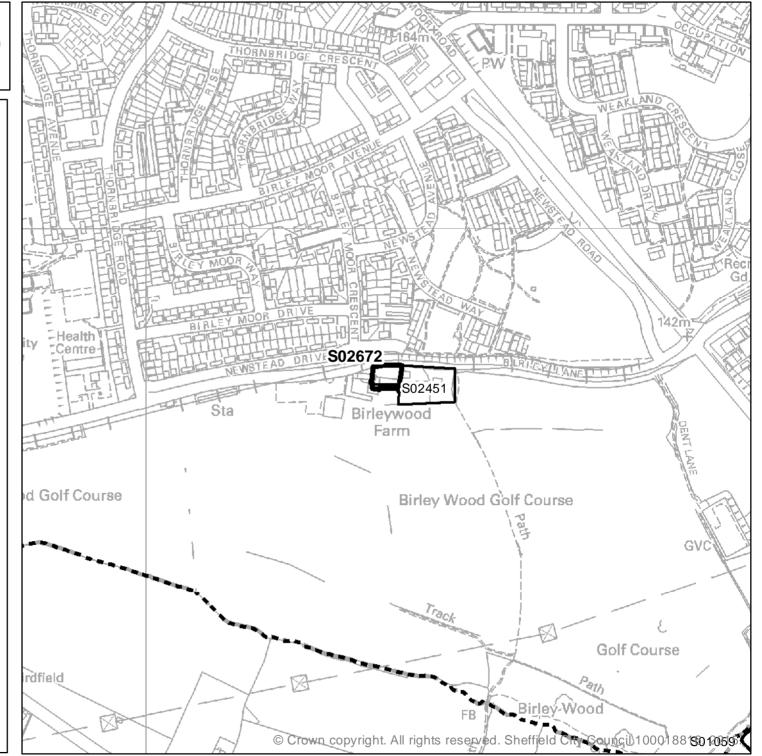
The SHLAA does <u>not</u> allocate land for housing development and does <u>not</u> make policy decisions on which sites should be developed.

Ward: Birley Site Reference: S02672 Address: Curtilage Of The Cottage 5 Birley Lane Sheffield S12 3BP Gross Area: 0.11ha

Planning Authority Boundary

Scale: 1:5,000







Site Suggested to the Council in the Green Belt

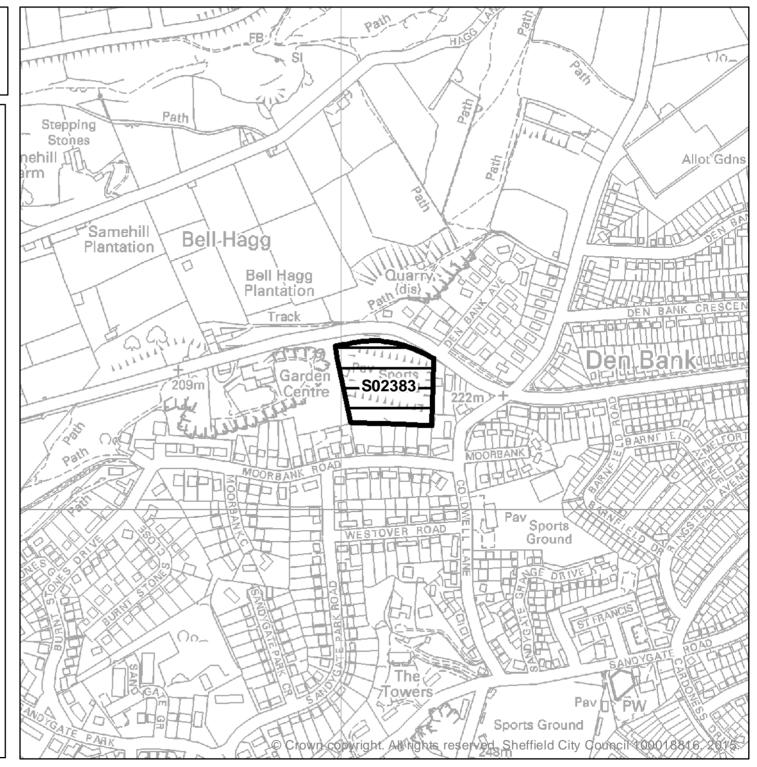
The suitability of sites in the Green Belt has <u>not</u> been assessed.

The SHLAA does <u>not</u> allocate land for housing development and does <u>not</u> make policy decisions on which sites should be developed.

Ward: Crookes Site Reference: S02383 Address: Land next To 727 Manchester Road Crosspool Sheffield S10 5DQ Gross Area: 1.24ha



Scale: 1:5,000





Site Suggested to the Council in the Green Belt

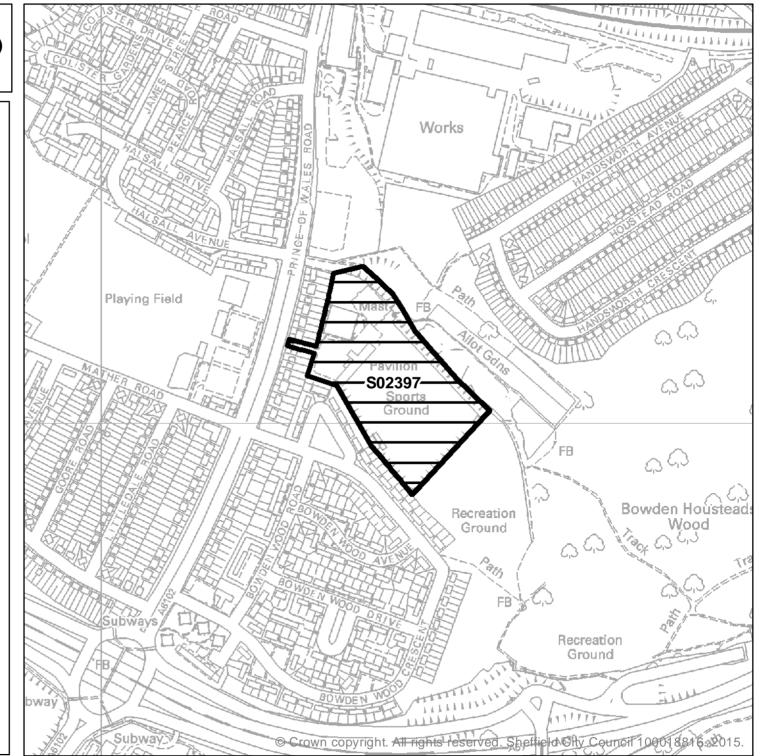
The suitability of sites in the Green Belt has <u>not</u> been assessed.

The SHLAA does <u>not</u> allocate land for housing development and does <u>not</u> make policy decisions on which sites should be developed.

Ward: Darnall Site Reference: S02397 Address: Sports Ground, 630 Prince Of Wales Road, Sheffield, S9 4ER Gross Area: 3.56ha

Planning Authority Boundary

Scale: 1:5,000





Site Suggested to the Council in the Green Belt

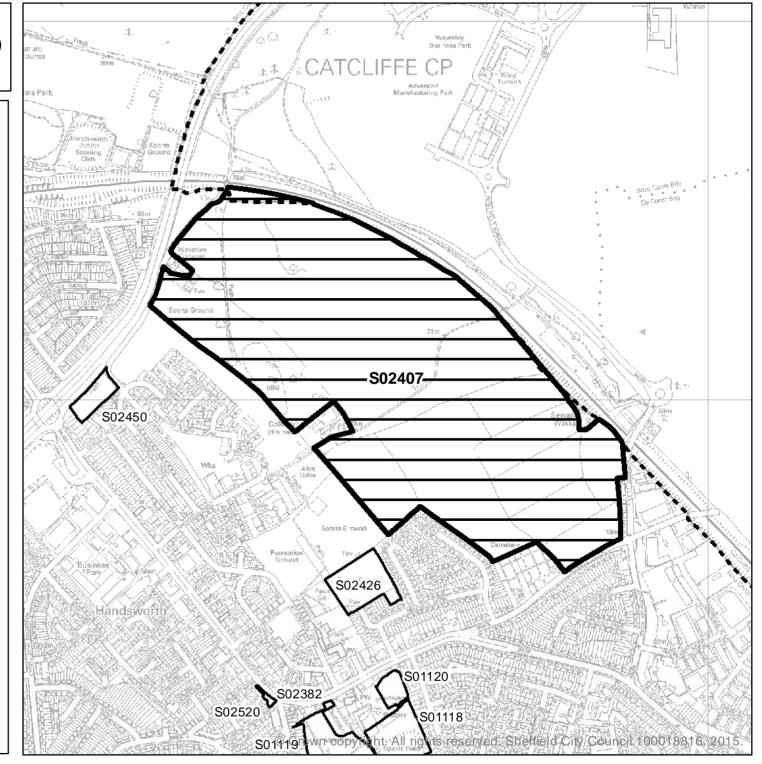
The suitability of sites in the Green Belt has <u>not</u> been assessed.

The SHLAA does <u>not</u> allocate land for housing development and does <u>not</u> make policy decisions on which sites should be developed.

Ward: Darnall Site Reference: S02407 Address: Land at Handsworth Hall Farm, S13 9AG Gross Area: 65.52ha



Scale: 1:10,000





Site Suggested to the Council in the Green Belt

The suitability of sites in the Green Belt has <u>not</u> been assessed.

The SHLAA does <u>not</u> allocate land for housing development and does <u>not</u> make policy decisions on which sites should be developed.

Ward: Dore and Totley Site Reference: S00801 Address: Dyson's Works, Baslow Road, Totley, Sheffield, S17 3BL Gross Area: 15.09ha

Planning Authority Boundary

200

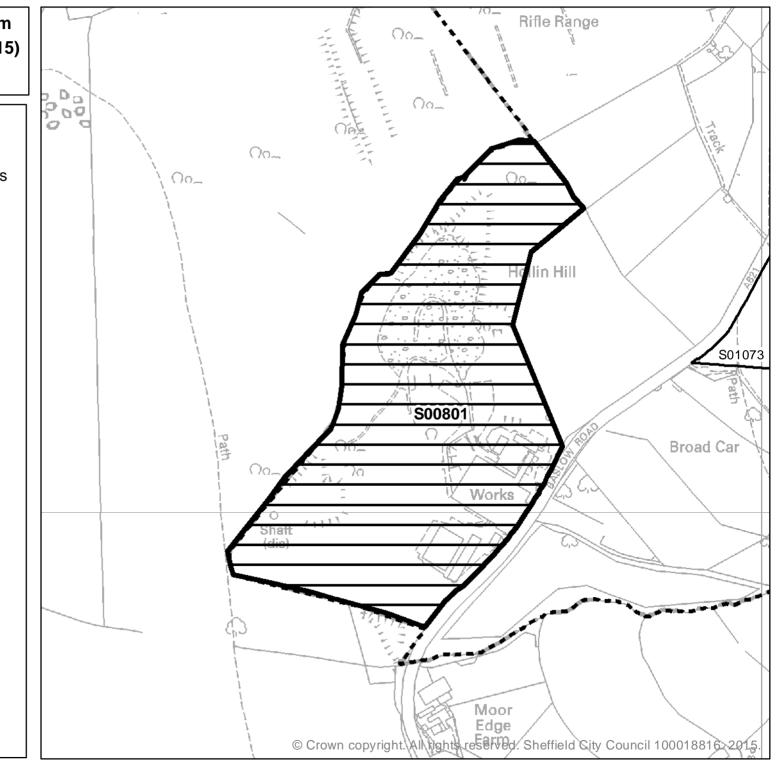
300 Metres

Scale: 1:5,000

100

50

0





Site Suggested to the Council in the Green Belt

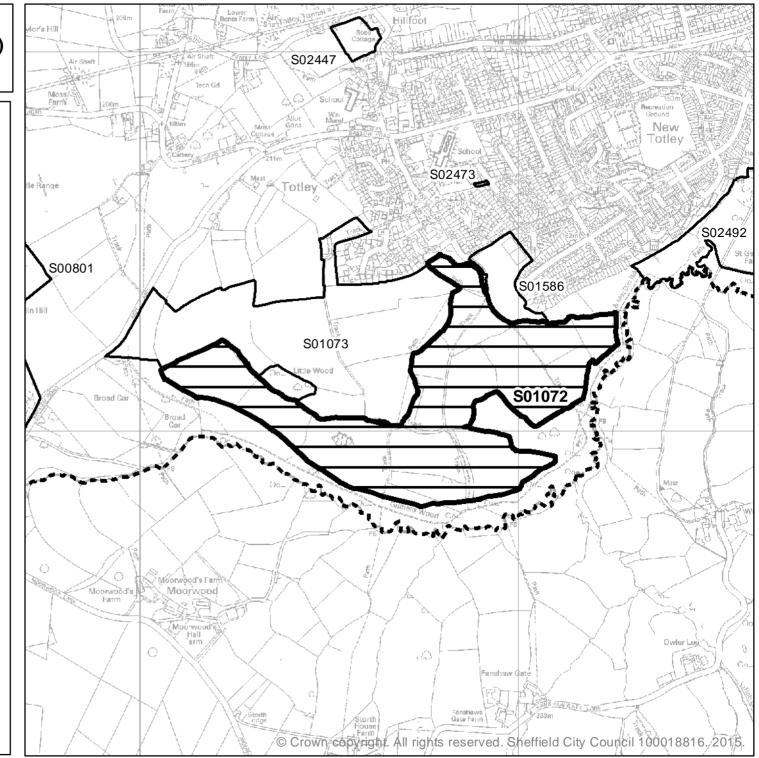
The suitability of sites in the Green Belt has <u>not</u> been assessed.

The SHLAA does <u>not</u> allocate land for housing development and does <u>not</u> make policy decisions on which sites should be developed.

Ward: Dore and Totley Site Reference: S01072 Address: Land to the South of Totley Hall Croft, Totley, Sheffield, S17 Gross Area: 28.38ha

Planning Authority Boundary

Scale: 1:10,000





Site Suggested to the Council in the Green Belt

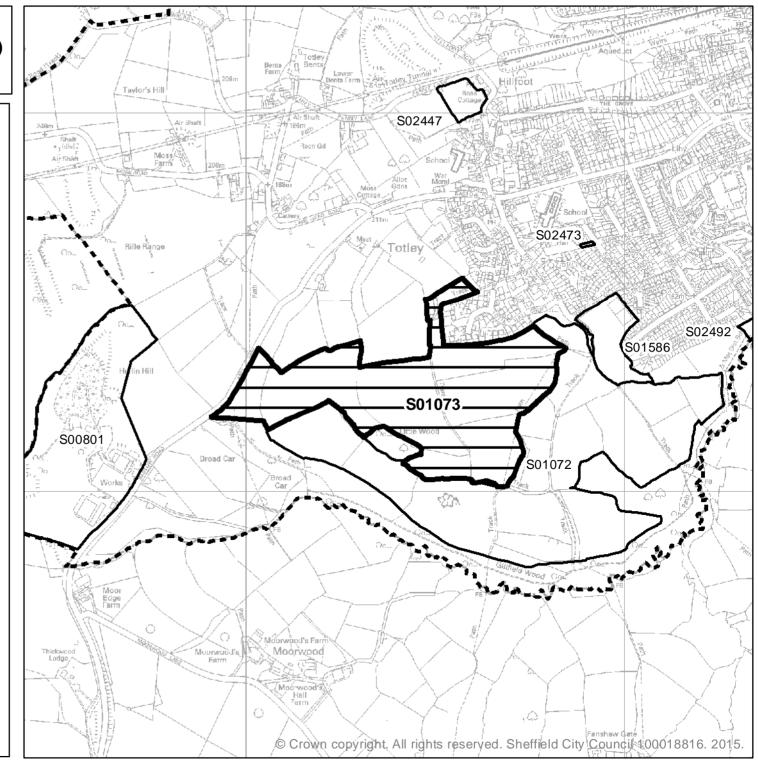
The suitability of sites in the Green Belt has <u>not</u> been assessed.

The SHLAA does <u>not</u> allocate land for housing development and does <u>not</u> make policy decisions on which sites should be developed.

Ward: Dore and Totley Site Reference: S01073 Address: Land to the west of Totley Hall Croft, Totley, Sheffield, S17 4AA Gross Area: 20.49ha

Planning Authority Boundary

Scale: 1:10,000






Site Suggested to the Council in the Green Belt

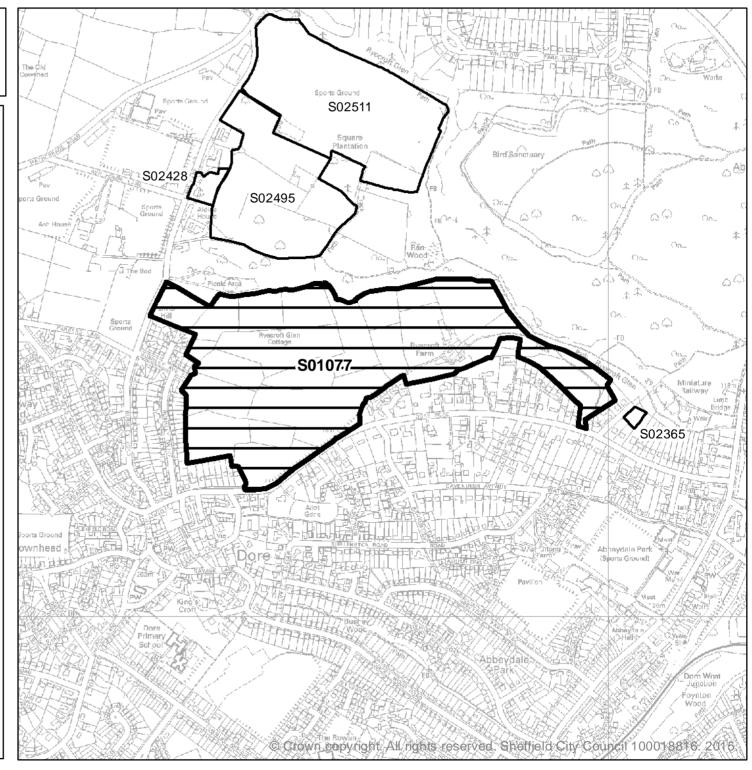
The suitability of sites in the Green Belt has <u>not</u> been assessed.

The SHLAA does <u>not</u> allocate land for housing development and does <u>not</u> make policy decisions on which sites should be developed.

Ward: Dore and Totley Site Reference: S01077 Address: Ryecroft Farm, land to the north of Dore Road, Dore, Sheffield, S17 3NE Gross Area: 32.83ha



Scale: 1:10,000





Site Suggested to the Council in the Green Belt

The suitability of sites in the Green Belt has <u>not</u> been assessed.

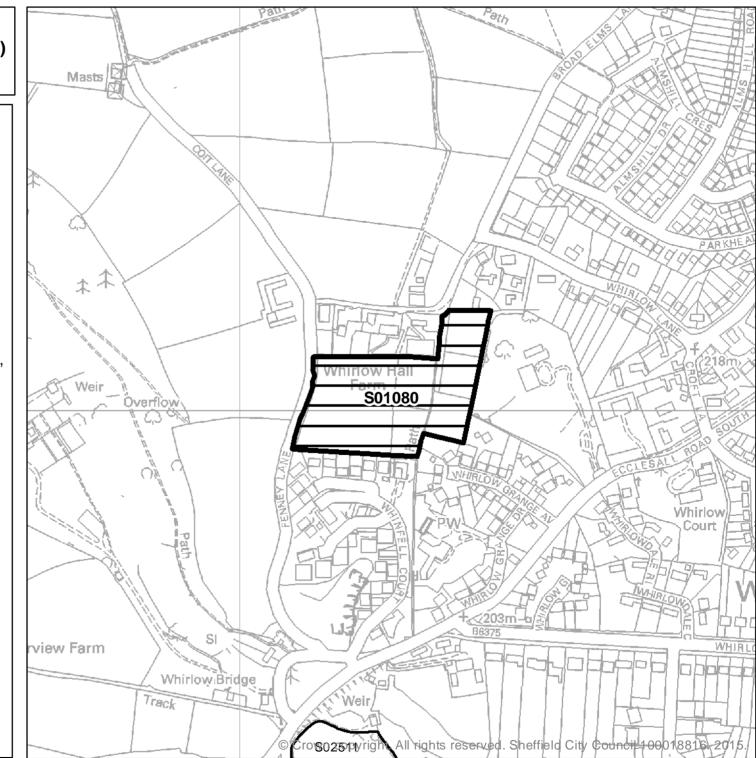
The SHLAA does <u>not</u> allocate land for housing development and does <u>not</u> make policy decisions on which sites should be developed.

Ward: Dore and Totley Site Reference: S01080 Address: Land adjoining Whirlow Hall Farm, off Fenney Lane, Whirlow, Sheffield, S11 Gross Area: 3.03ha

Planning Authority Boundary

300 Metres

Scale: 1:5,000 0 50 100 200





Site Suggested to the Council in the Green Belt

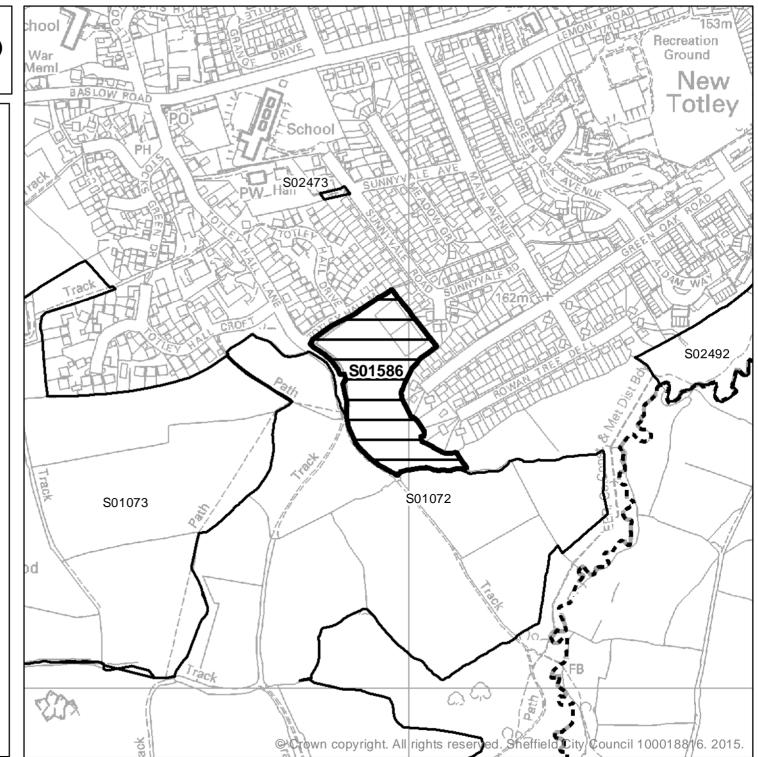
The suitability of sites in the Green Belt has <u>not</u> been assessed.

The SHLAA does <u>not</u> allocate land for housing development and does <u>not</u> make policy decisions on which sites should be developed.

Ward: Dore and Totley Site Reference: S01586 Address: Totley Hall Playing Field, Totley Hall Lane, Sheffield, S17 4BD Gross Area: 2.26ha

Planning Authority Boundary

Scale: 1:5,000





Site Suggested to the Council in the Green Belt

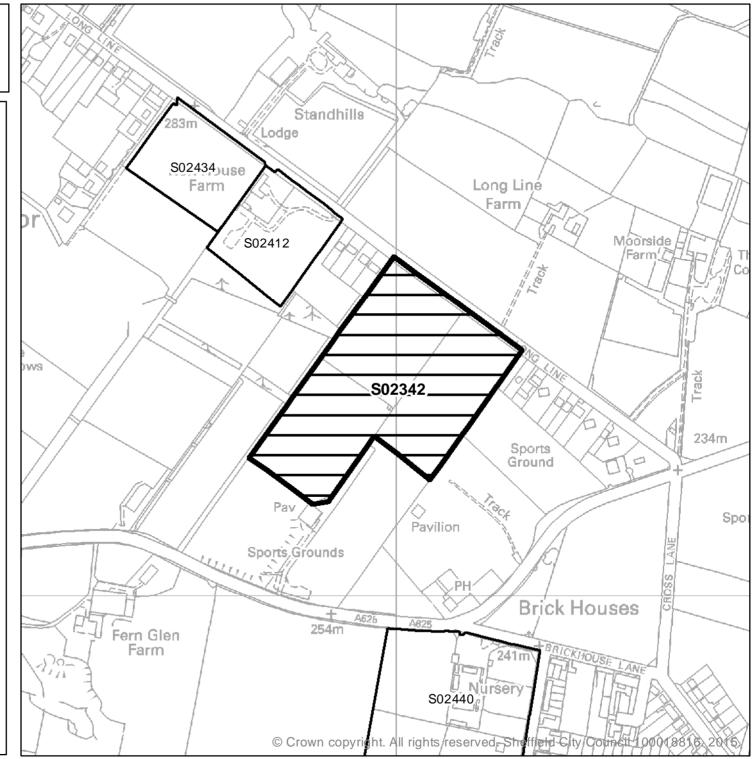
The suitability of sites in the Green Belt has <u>not</u> been assessed.

The SHLAA does <u>not</u> allocate land for housing development and does <u>not</u> make policy decisions on which sites should be developed.

Ward: Dore and Totley Site Reference: S02342 Address: Land on the south west side of Long Line, Sheffield, S11 7TX Gross Area: 5.78ha

Planning Authority Boundary

Scale: 1:5,000





Site Suggested to the Council in the Green Belt


The suitability of sites in the Green Belt has <u>not</u> been assessed.

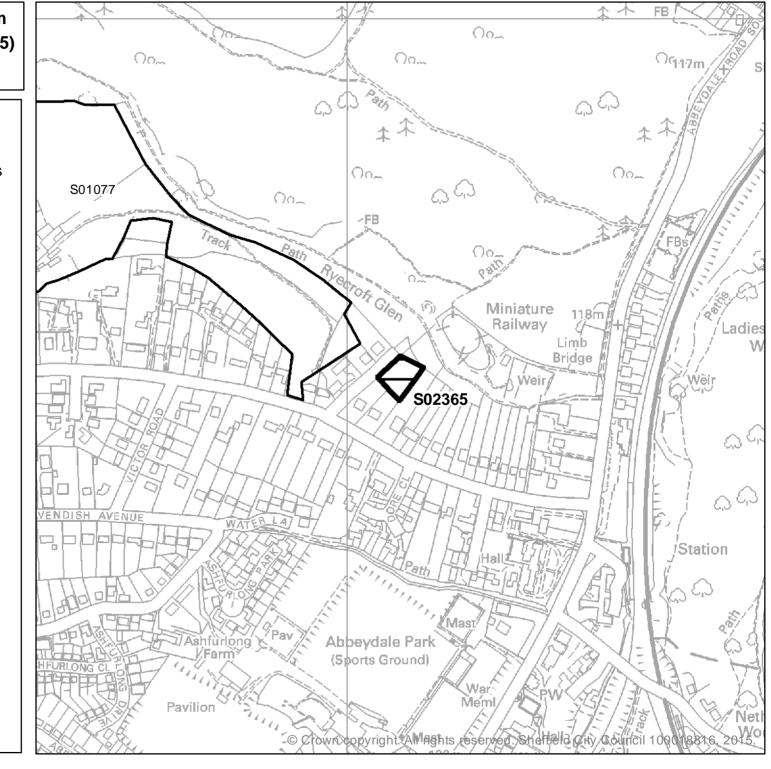
The SHLAA does <u>not</u> allocate land for housing development and does <u>not</u> make policy decisions on which sites should be developed.

Ward: Dore and Totley Site Reference: S02365 Address: Land to the west side of 28 Dore Road, Dore, Sheffield, S17 3NG Gross Area: 0.18ha

Planning Authority Boundary

Scale: 1:5,000







Site Suggested to the Council in the Green Belt

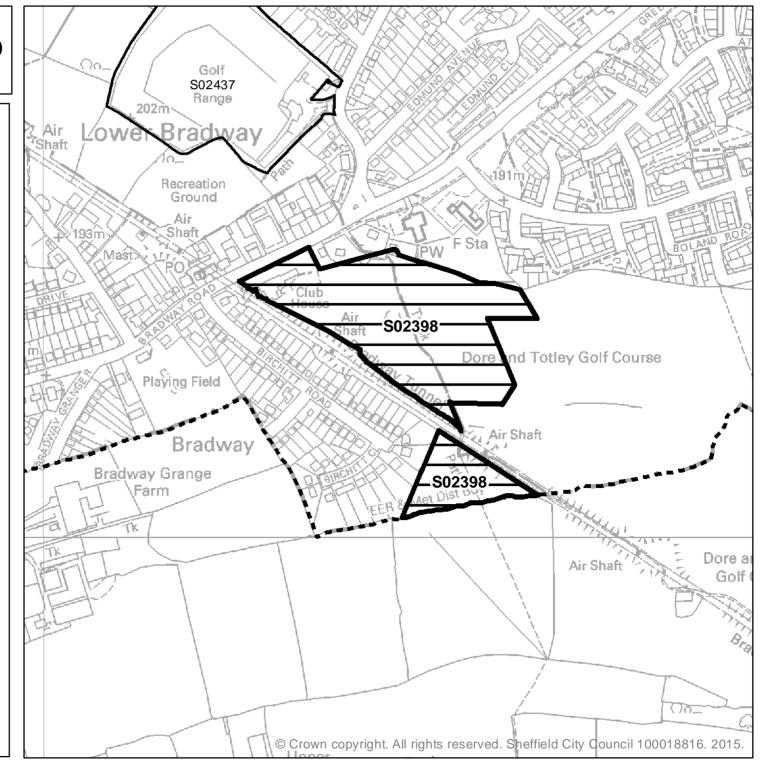
The suitability of sites in the Green Belt has <u>not</u> been assessed.

The SHLAA does <u>not</u> allocate land for housing development and does <u>not</u> make policy decisions on which sites should be developed.

Ward: Dore and Totley Site Reference: S02398 Address: Dore and Totley Golf Club, Bradway Road, Sheffield, S17 4QR Gross Area: 5.38ha



Scale: 1:5,000





Site Suggested to the Council in the Green Belt

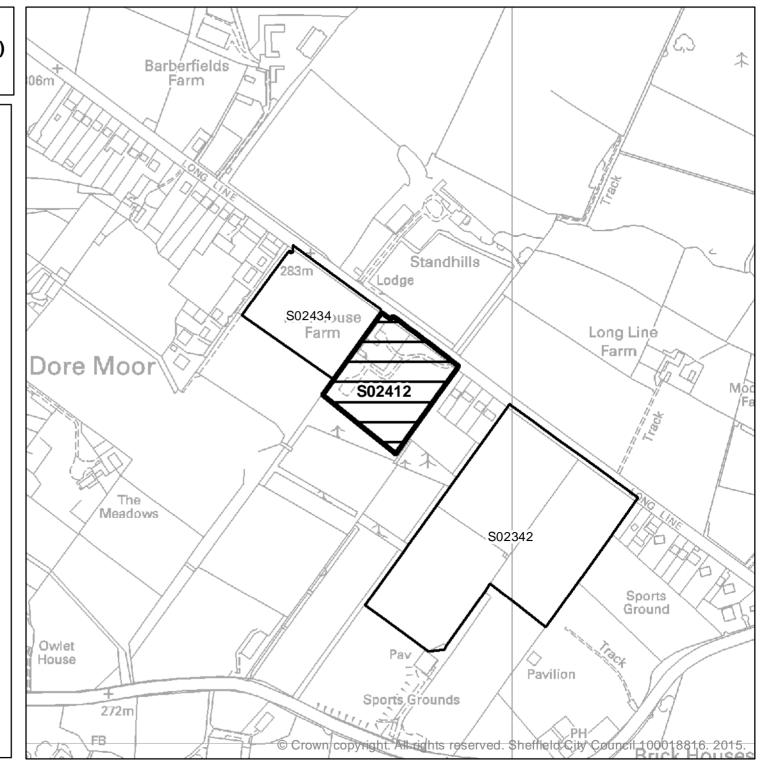
The suitability of sites in the Green Belt has <u>not</u> been assessed.

The SHLAA does <u>not</u> allocate land for housing development and does <u>not</u> make policy decisions on which sites should be developed.

Ward: Dore and Totley Site Reference: S02412 Address: Holt House Farm, Long Line, S11 7TX Gross Area: 1.74ha

Planning Authority Boundary

Scale: 1:5,000





Site Suggested to the Council in the Green Belt

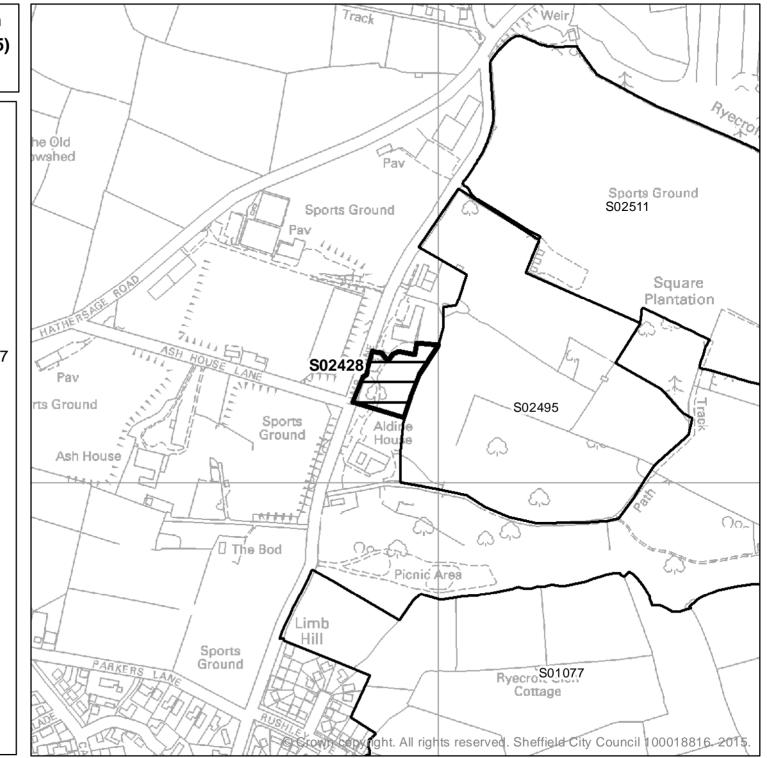
The suitability of sites in the Green Belt has <u>not</u> been assessed.

The SHLAA does <u>not</u> allocate land for housing development and does <u>not</u> make policy decisions on which sites should be developed.

Ward: Dore and Totley Site Reference: S02428 Address: 75 Limb Lane, Dore, Sheffield S17 3ES Gross Area: 0.59ha

Planning Authority Boundary

Scale: 1:5,000





Site Suggested to the Council in the Green Belt

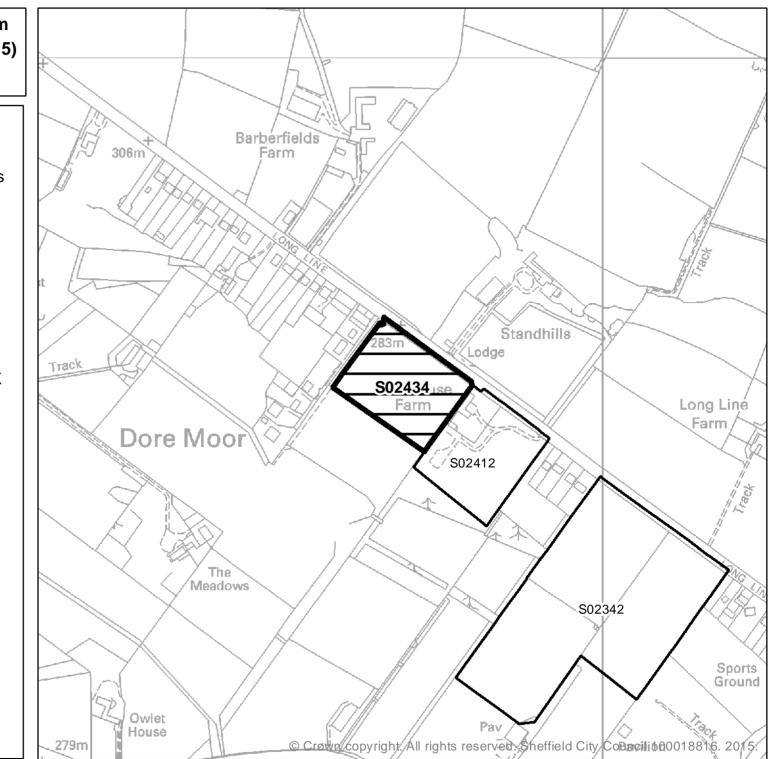
The suitability of sites in the Green Belt has <u>not</u> been assessed.

The SHLAA does <u>not</u> allocate land for housing development and does <u>not</u> make policy decisions on which sites should be developed.

Ward: Dore and Totley Site Reference: S02434 Address: Land off Long Line, northwest of and adjacent to Holt House Farm, S11 7TX Gross Area: 1.66ha

Planning Authority Boundary

Scale: 1:5,000





Site Suggested to the Council in the Green Belt

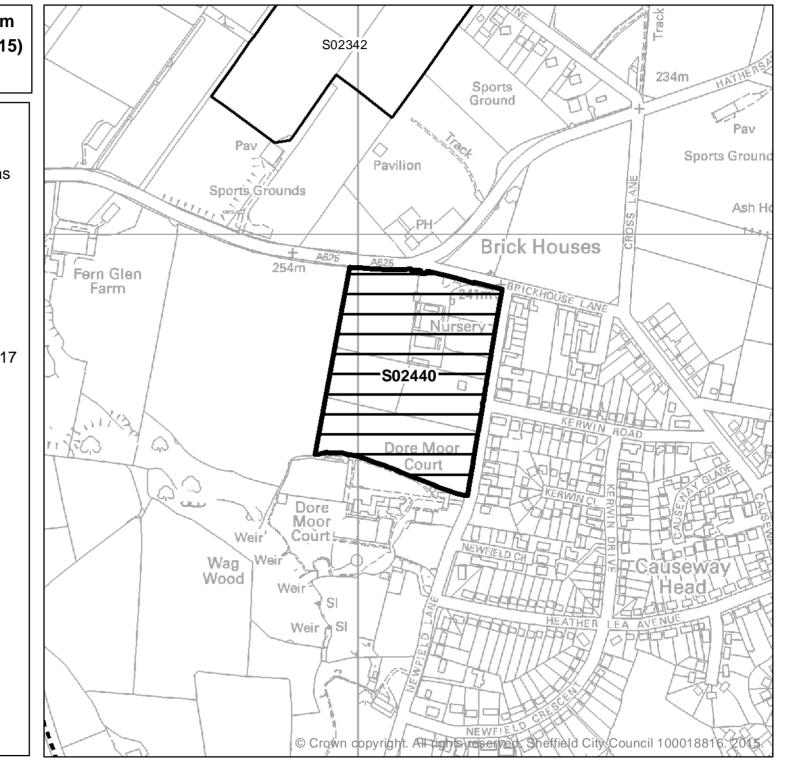
The suitability of sites in the Green Belt has <u>not</u> been assessed.

The SHLAA does <u>not</u> allocate land for housing development and does <u>not</u> make policy decisions on which sites should be developed.

Ward: Dore and Totley Site Reference: S02440 Address: Land at Newfield Lane, Dore, S17 3DQ Gross Area: 5.39ha

Planning Authority Boundary

Scale: 1:5,000





Site Suggested to the Council in the Green Belt

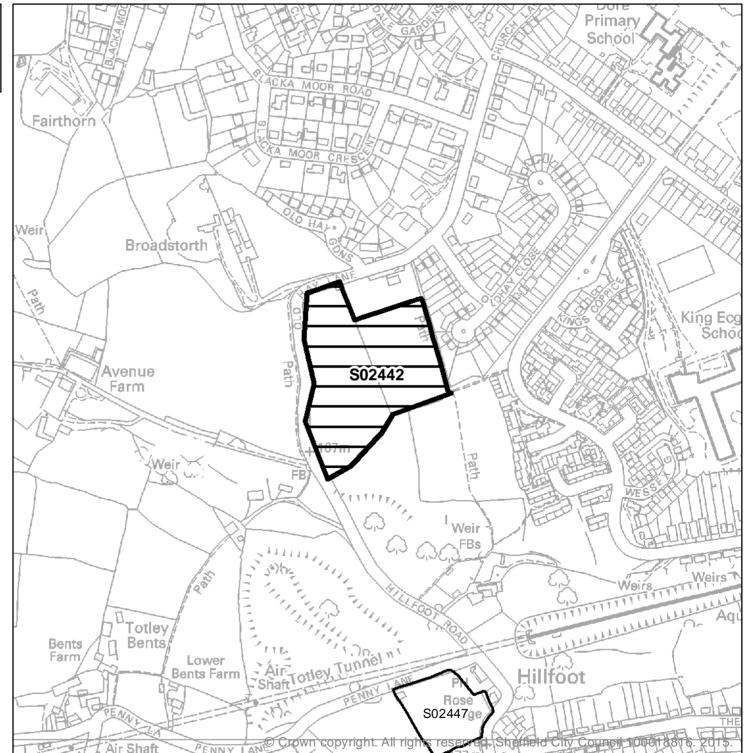
The suitability of sites in the Green Belt has <u>not</u> been assessed.

The SHLAA does <u>not</u> allocate land for housing development and does <u>not</u> make policy decisions on which sites should be developed.

Ward: Dore and Totley Site Reference: S02442 Address: Land to the east of Old Hay Lane, Totley Brook, Sheffield, S17 3GN Gross Area: 3.04ha

Planning Authority Boundary

Scale: 1:5,000





Site Suggested to the Council in the Green Belt

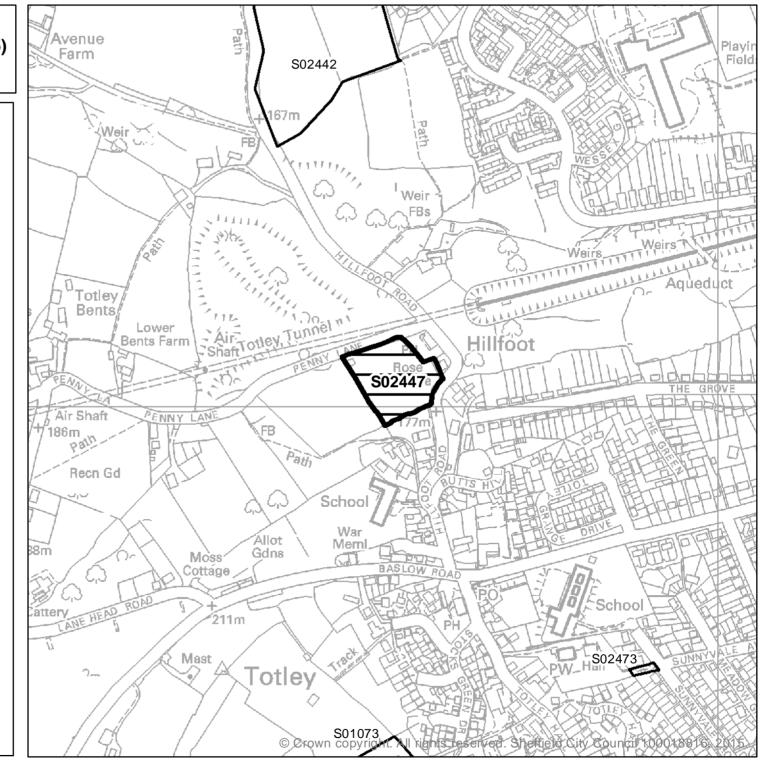
The suitability of sites in the Green Belt has <u>not</u> been assessed.

The SHLAA does <u>not</u> allocate land for housing development and does <u>not</u> make policy decisions on which sites should be developed.

Ward: Dore and Totley Site Reference: S02447 Address: Penny Lane, Totley, S17 3AX Gross Area: 0.9ha



Scale: 1:5,000



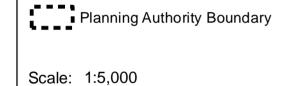


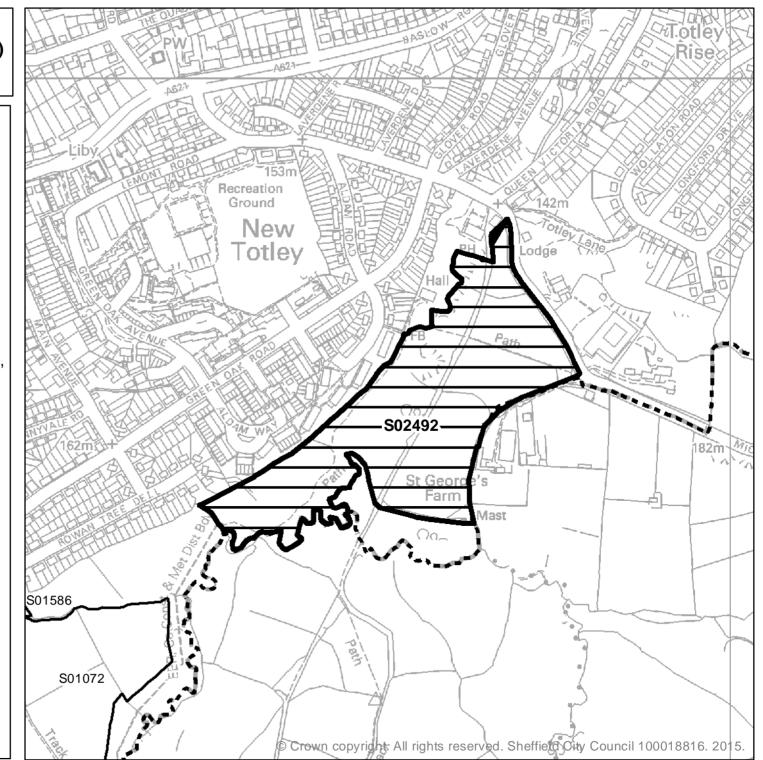
Site Suggested to the Council in the Green Belt

The suitability of sites in the Green Belt has <u>not</u> been assessed.

The SHLAA does <u>not</u> allocate land for housing development and does <u>not</u> make policy decisions on which sites should be developed.

Ward: Dore and Totley Site Reference: S02492 Address: land to south east of Mickley Lane, Sheffield, S17 Gross Area: 7.53ha







Site Suggested to the Council in the Green Belt

The suitability of sites in the Green Belt has <u>not</u> been assessed.

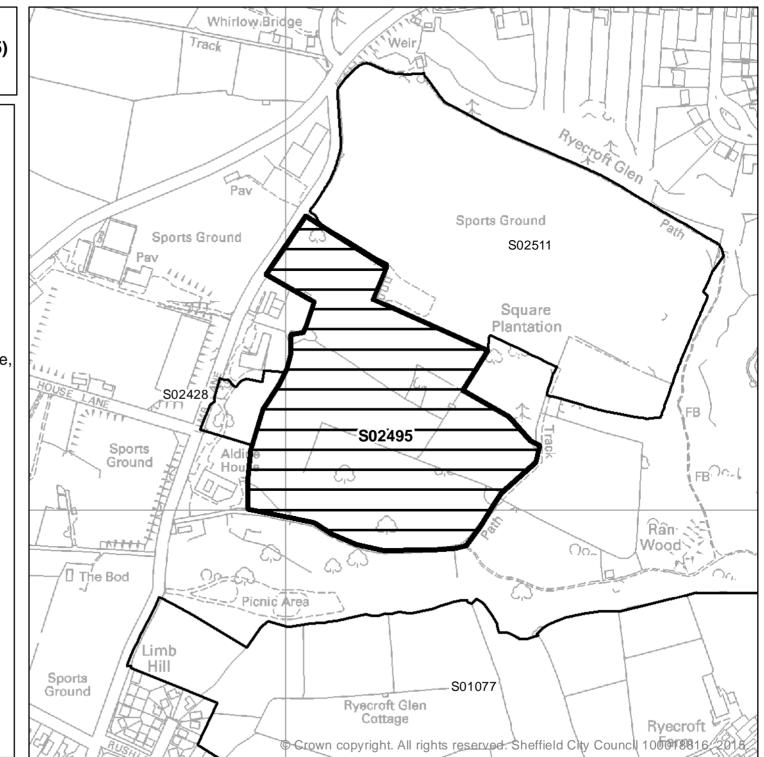
The SHLAA does <u>not</u> allocate land for housing development and does <u>not</u> make policy decisions on which sites should be developed.

Ward: Dore and Totley Site Reference: S02495 Address: Land to rear of 51 to 65 Limb Lane, Sheffield, S17 Gross Area: 9.94ha

Planning Authority Boundary

Scale: 1:5,000

0





Site Suggested to the Council in the Green Belt

The suitability of sites in the Green Belt has <u>not</u> been assessed.

The SHLAA does <u>not</u> allocate land for housing development and does <u>not</u> make policy decisions on which sites should be developed.

Ward: Dore and Totley Site Reference: S02511 Address: Whirlow Playing Field, Limb Lane, Sheffield, S17 3ES Gross Area: 13.71ha

Planning Authority Boundary

Scale: 1:5,000






Site Suggested to the Council in the Green Belt

The suitability of sites in the Green Belt has <u>not</u> been assessed.

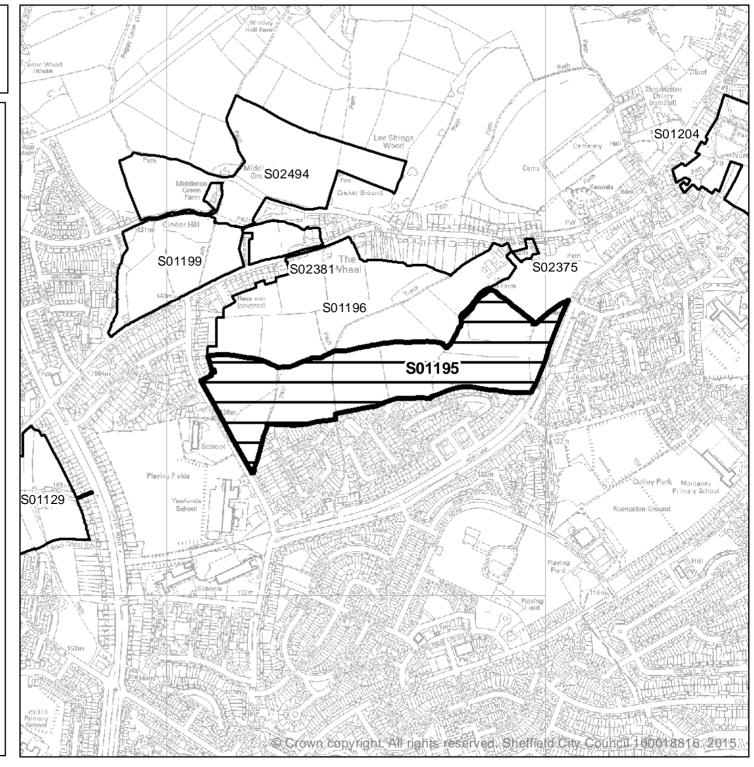
The SHLAA does <u>not</u> allocate land for housing development and does <u>not</u> make policy decisions on which sites should be developed.

Ward: East Ecclesfield Site Reference: S01195 Address: Land between Creswick Lane and Yew Lane, Ecclesfield, Sheffield, S35 Gross Area: 16.44ha



Scale: 1:10,000

0 100 200 400 600 Metres





Site Suggested to the Council in the Green Belt

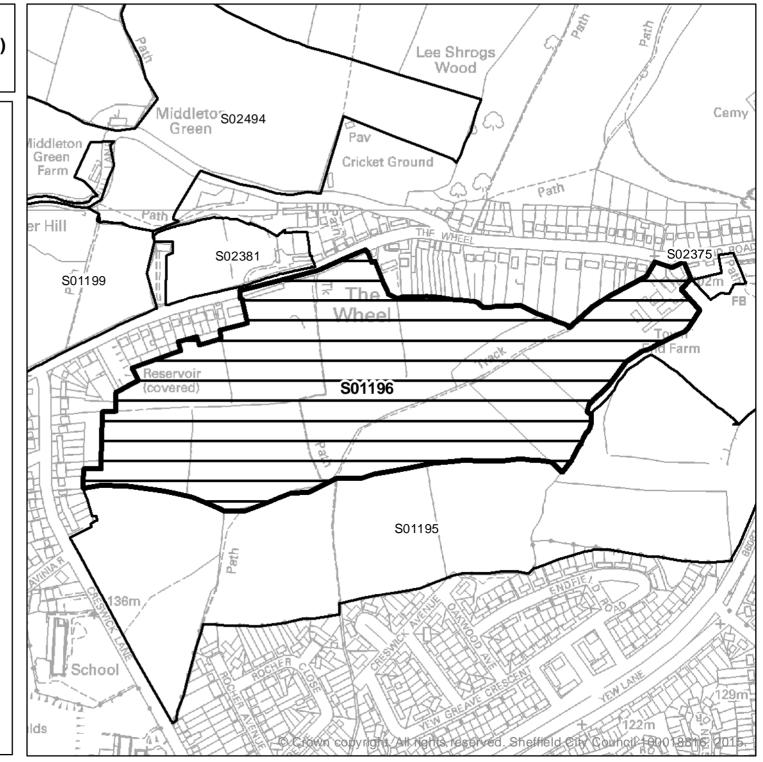
The suitability of sites in the Green Belt has <u>not</u> been assessed.

The SHLAA does <u>not</u> allocate land for housing development and does <u>not</u> make policy decisions on which sites should be developed.

Ward: East Ecclesfield Site Reference: S01196 Address: Land off Wheel Lane, Ecclesfield, Sheffield, S35 Gross Area: 15.77ha

Planning Authority Boundary

Scale: 1:5,000





Site Suggested to the Council in the Green Belt

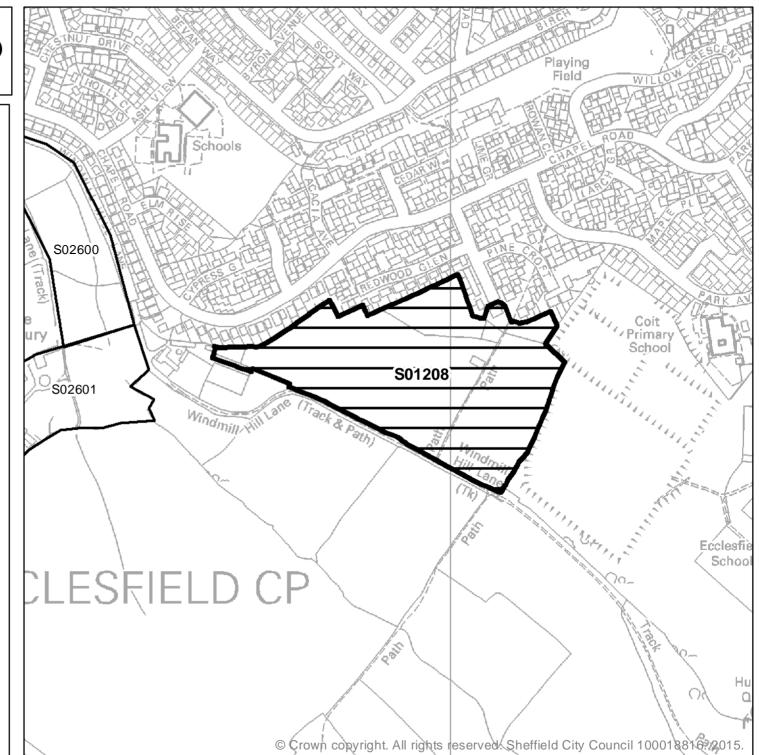
The suitability of sites in the Green Belt has <u>not</u> been assessed.

The SHLAA does <u>not</u> allocate land for housing development and does <u>not</u> make policy decisions on which sites should be developed.

Ward: East Ecclesfield Site Reference: S01208 Address: Land to the south of Chapel Road, Chapeltown, Sheffield, S35 1EF Gross Area: 6.55ha

Planning Authority Boundary

Scale: 1:5,000





Site Suggested to the Council in the Green Belt

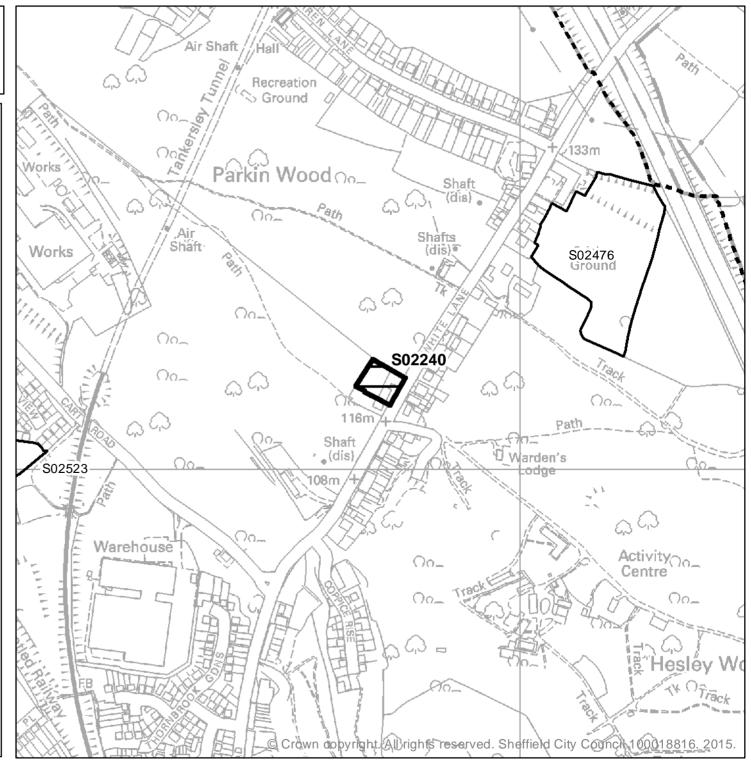
The suitability of sites in the Green Belt has <u>not</u> been assessed.

The SHLAA does <u>not</u> allocate land for housing development and does <u>not</u> make policy decisions on which sites should be developed.

Ward: East Ecclesfield Site Reference: S02240 Address: 3 White Lane, Chapeltown, Sheffield, S35 2YG Gross Area: 0.21ha

Planning Authority Boundary

Scale: 1:5,000





Site Suggested to the Council in the Green Belt

The suitability of sites in the Green Belt has <u>not</u> been assessed.

The SHLAA does <u>not</u> allocate land for housing development and does <u>not</u> make policy decisions on which sites should be developed.

Ward: East Ecclesfield Site Reference: S02370 Address: Whitley Lane, Ecclesfield, Near Sheffield S35 9ZD Gross Area: 4.17ha

Planning Authority Boundary

Scale: 1:5,000



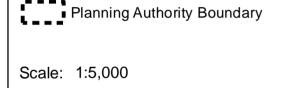


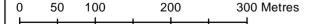
Site Suggested to the Council in the Green Belt

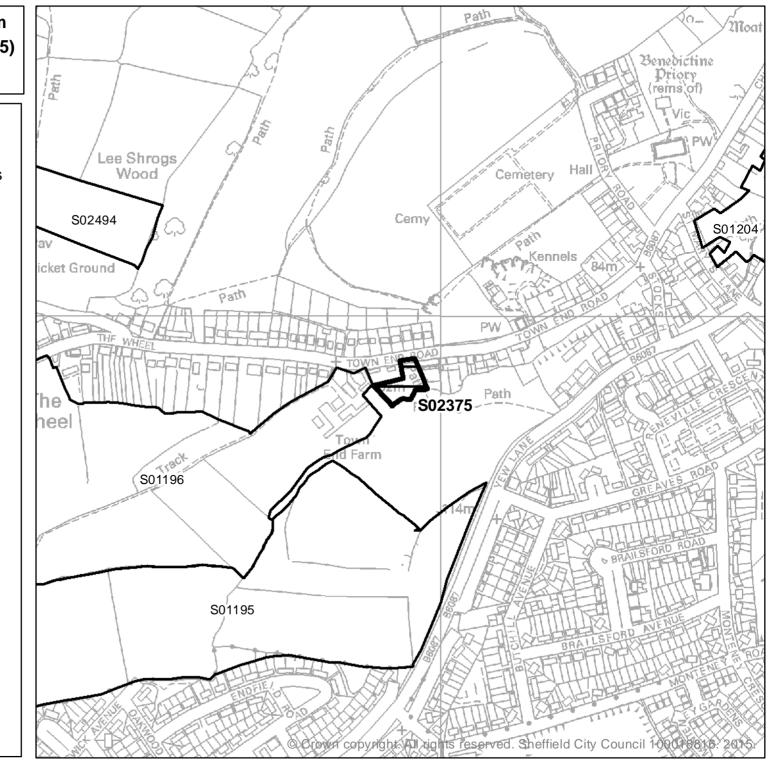
The suitability of sites in the Green Belt has <u>not</u> been assessed.

The SHLAA does <u>not</u> allocate land for housing development and does <u>not</u> make policy decisions on which sites should be developed.

Ward: East Ecclesfield Site Reference: S02375 Address: 75-103 Town End Road, Ecclesfield, S35 9YX Gross Area: 0.2ha









Site Suggested to the Council in the Green Belt


The suitability of sites in the Green Belt has <u>not</u> been assessed.

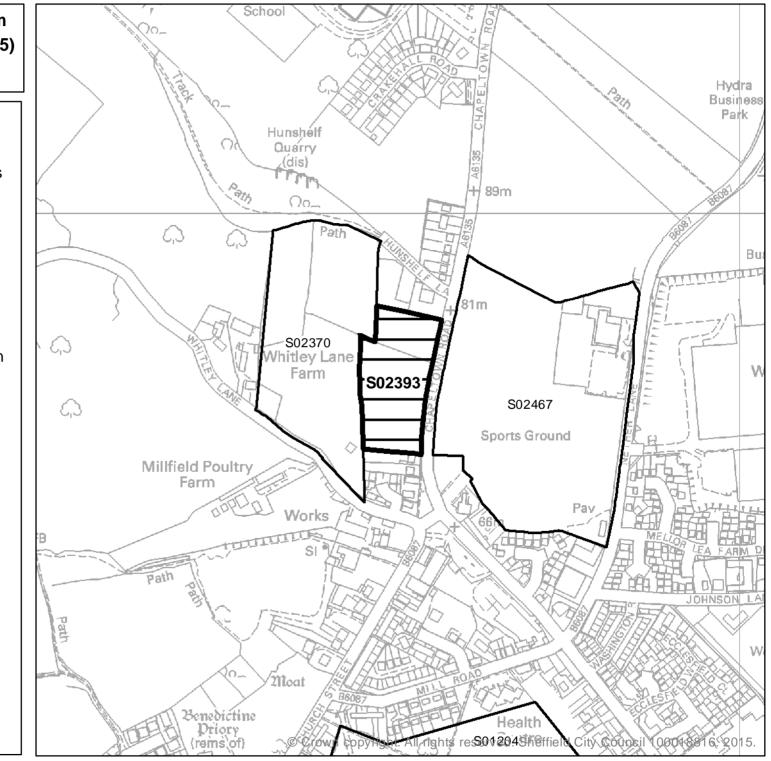
The SHLAA does <u>not</u> allocate land for housing development and does <u>not</u> make policy decisions on which sites should be developed.

Ward: East Ecclesfield Site Reference: S02393 Address: Land between 19-79 Chapeltown Road,Sheffield, S35 3WD Gross Area: 1.59ha



Scale: 1:5,000







Site Suggested to the Council in the Green Belt

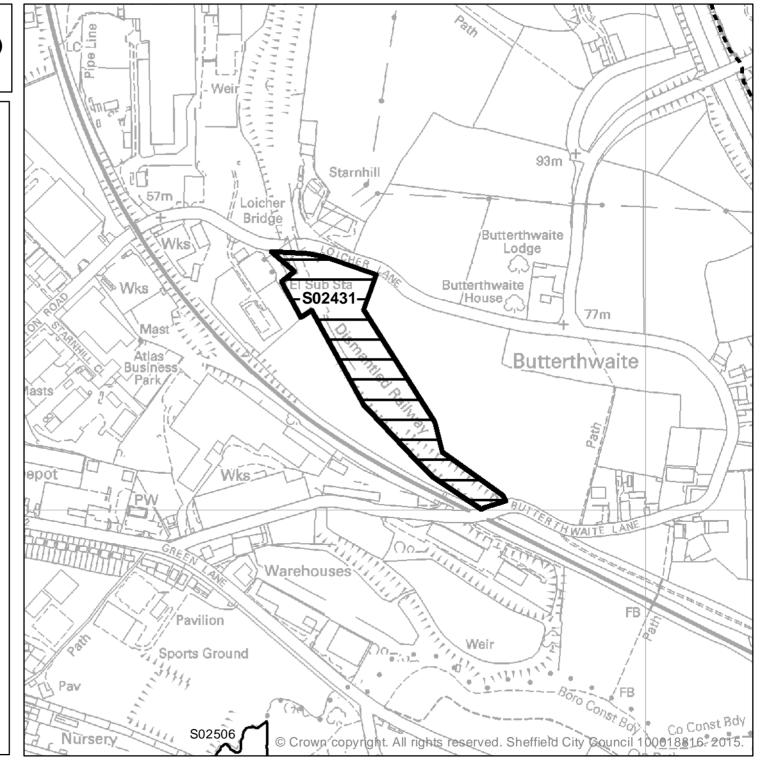
The suitability of sites in the Green Belt has <u>not</u> been assessed.

The SHLAA does <u>not</u> allocate land for housing development and does <u>not</u> make policy decisions on which sites should be developed.

Ward: East Ecclesfield Site Reference: S02431 Address: Land off Loicher Lane, west, northwest of Butterthwaite Farm, S35 9WA Gross Area: 2.45ha

Planning Authority Boundary

Scale: 1:5,000





Site Suggested to the Council in the Green Belt


The suitability of sites in the Green Belt has <u>not</u> been assessed.

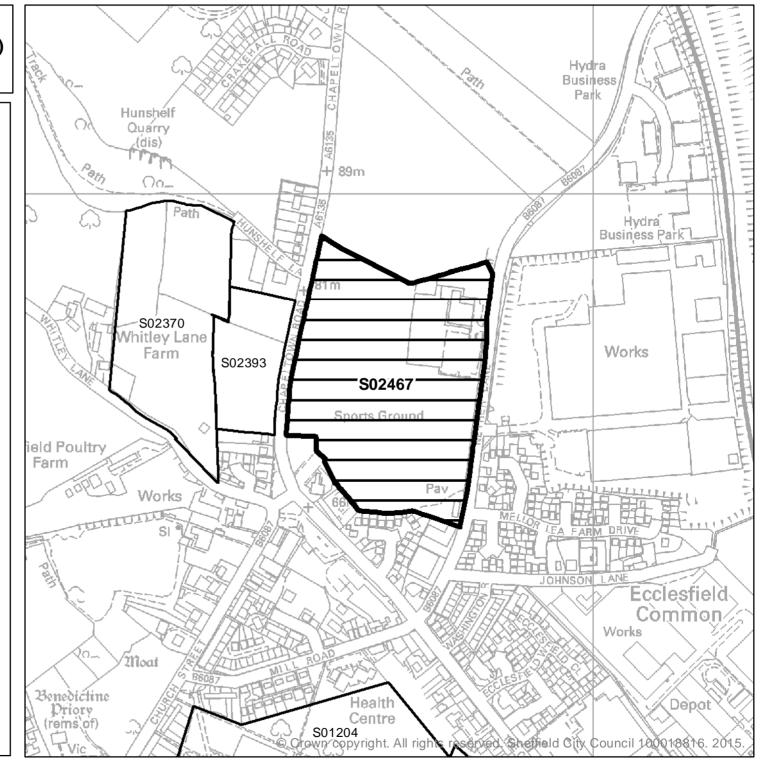
The SHLAA does <u>not</u> allocate land for housing development and does <u>not</u> make policy decisions on which sites should be developed.

Ward: East Ecclesfield Site Reference: S02467 Address: Shardlow Sports Ground, Nether Lane, Ecclesfield, S35 9ZX Gross Area: 7.41ha

Planning Authority Boundary

Scale: 1:5,000







Site Suggested to the Council in the Green Belt

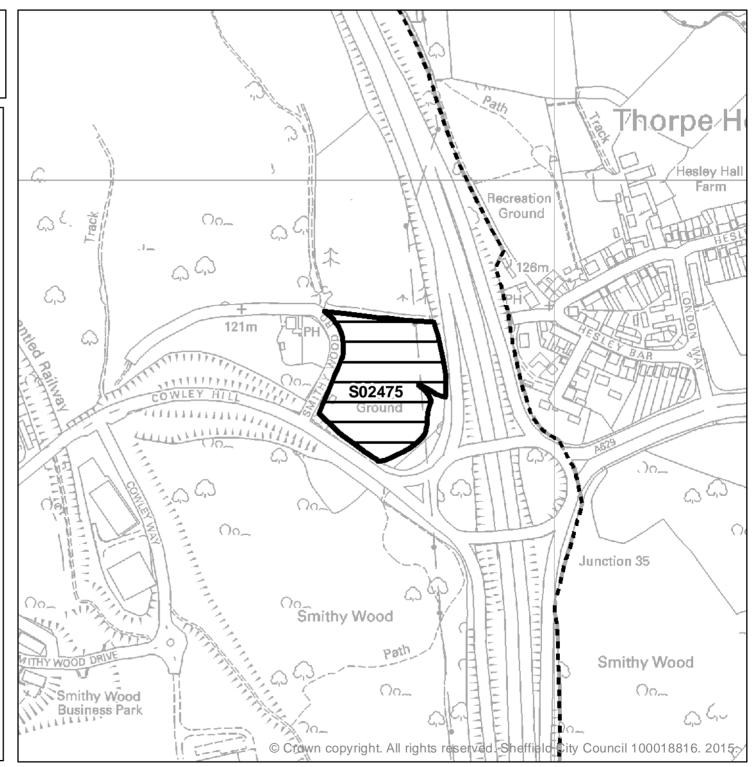
The suitability of sites in the Green Belt has <u>not</u> been assessed.

The SHLAA does <u>not</u> allocate land for housing development and does <u>not</u> make policy decisions on which sites should be developed.

Ward: East Ecclesfield Site Reference: S02475 Address: Thorpe Hesley Cricket Ground, Smithy Wood Road, Chapeltown, Sheffield, S61 2SE Gross Area: 2.32ha

Planning Authority Boundary

Scale: 1:5,000





Site Suggested to the Council in the Green Belt

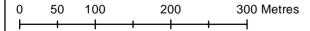
The suitability of sites in the Green Belt has <u>not</u> been assessed.

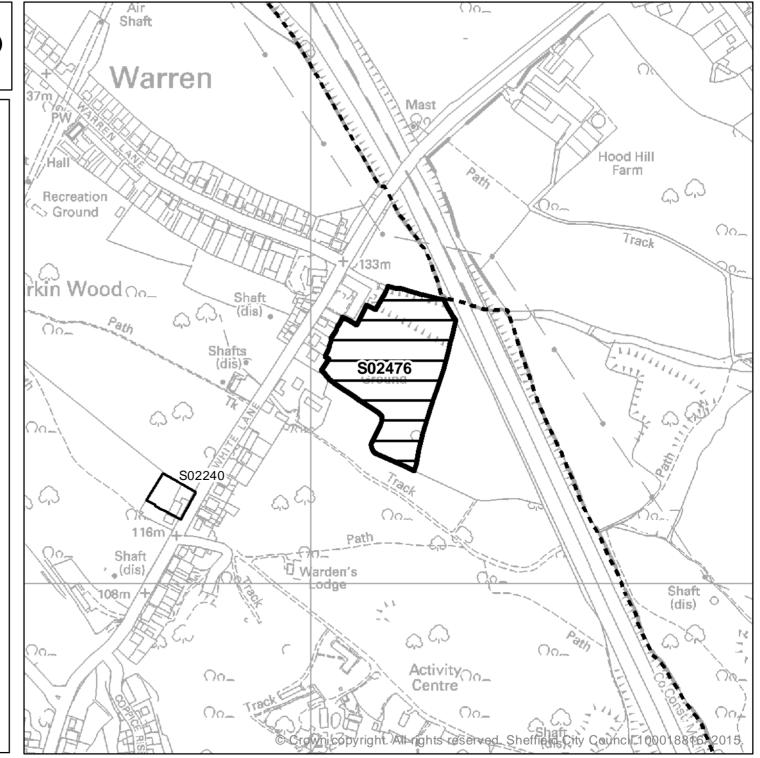
The SHLAA does <u>not</u> allocate land for housing development and does <u>not</u> make policy decisions on which sites should be developed.

Ward: East Ecclesfield Site Reference: S02476 Address: White Lane Cricket Club, White Lane, Chapeltown, Sheffield, S35 2YH Gross Area: 2.45ha

Planning Authority Boundary

Scale: 1:5,000







Site Suggested to the Council in the Green Belt

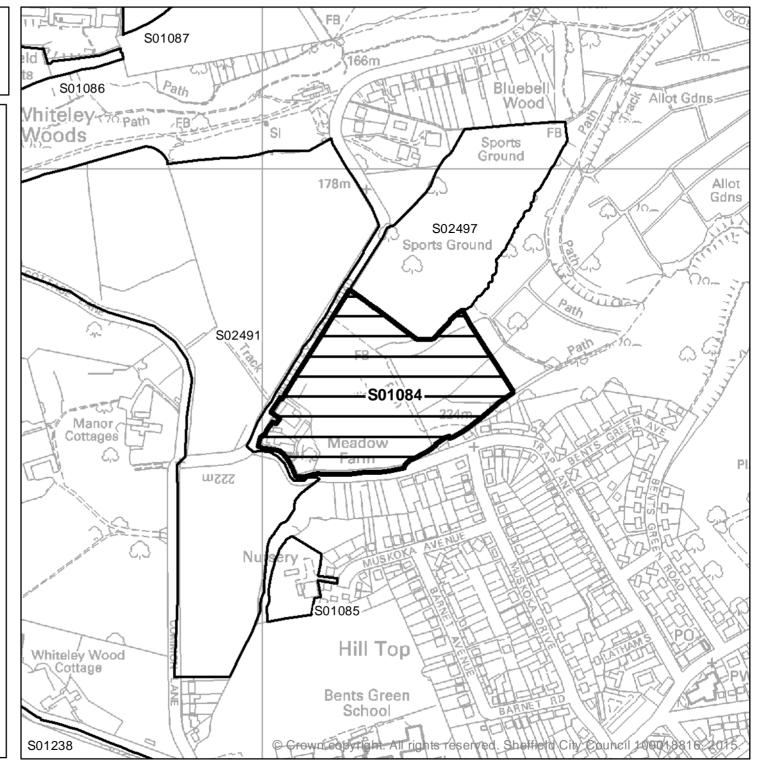
The suitability of sites in the Green Belt has <u>not</u> been assessed.

The SHLAA does <u>not</u> allocate land for housing development and does <u>not</u> make policy decisions on which sites should be developed.

Ward: Ecclesall Site Reference: S01084 Address: Land to east of Whiteley Wood Road, Sheffield, S11 Gross Area: 4.89ha

Planning Authority Boundary

Scale: 1:5,000





Site Suggested to the Council in the Green Belt

The suitability of sites in the Green Belt has <u>not</u> been assessed.

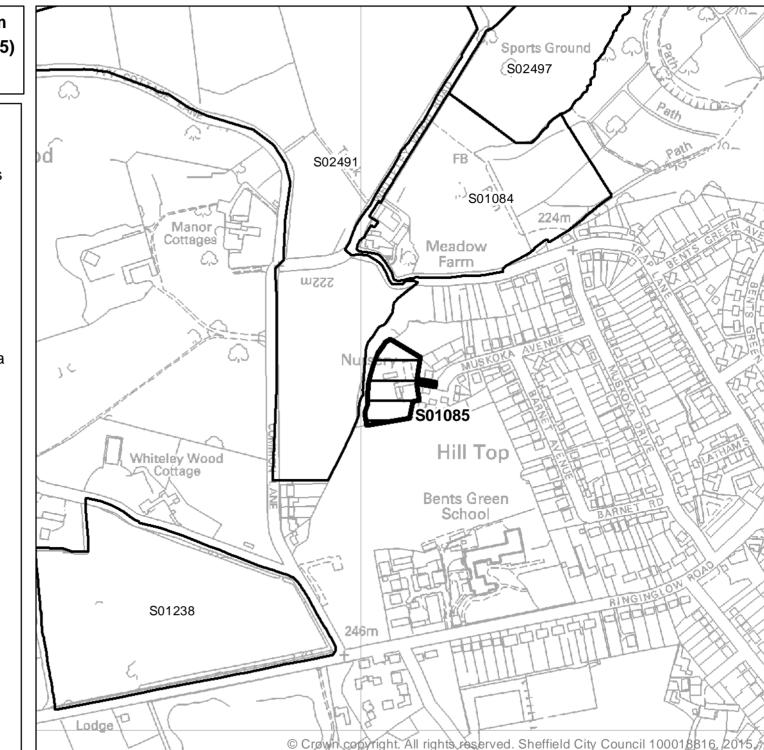
The SHLAA does <u>not</u> allocate land for housing development and does <u>not</u> make policy decisions on which sites should be developed.

Ward: Ecclesall Site Reference: S01085 Address: Bents Green Nurseries, Muskoka Avenue, Bents Green, S11 7RL Gross Area: 0.61ha



300 Metres

Scale: 1:5,000 0 50 100 200





Site Suggested to the Council in the Green Belt

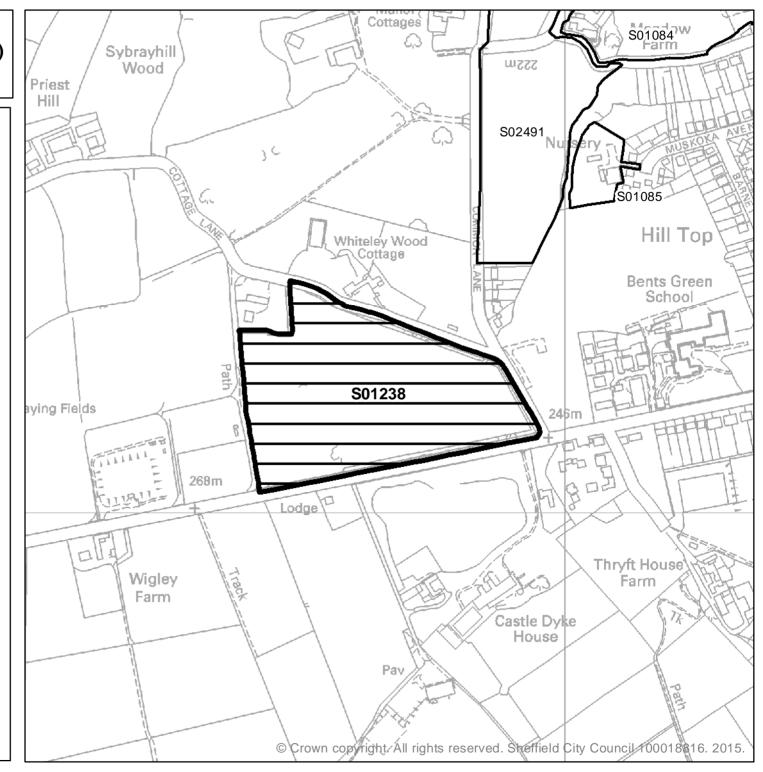
The suitability of sites in the Green Belt has <u>not</u> been assessed.

The SHLAA does <u>not</u> allocate land for housing development and does <u>not</u> make policy decisions on which sites should be developed.

Ward: Ecclesall Site Reference: S01238 Address: Land to the north of Ringinglow Road, Bents Green, Sheffield, S11 Gross Area: 6.76ha

Planning Authority Boundary

Scale: 1:5,000





Site Suggested to the Council in the Green Belt

The suitability of sites in the Green Belt has <u>not</u> been assessed.

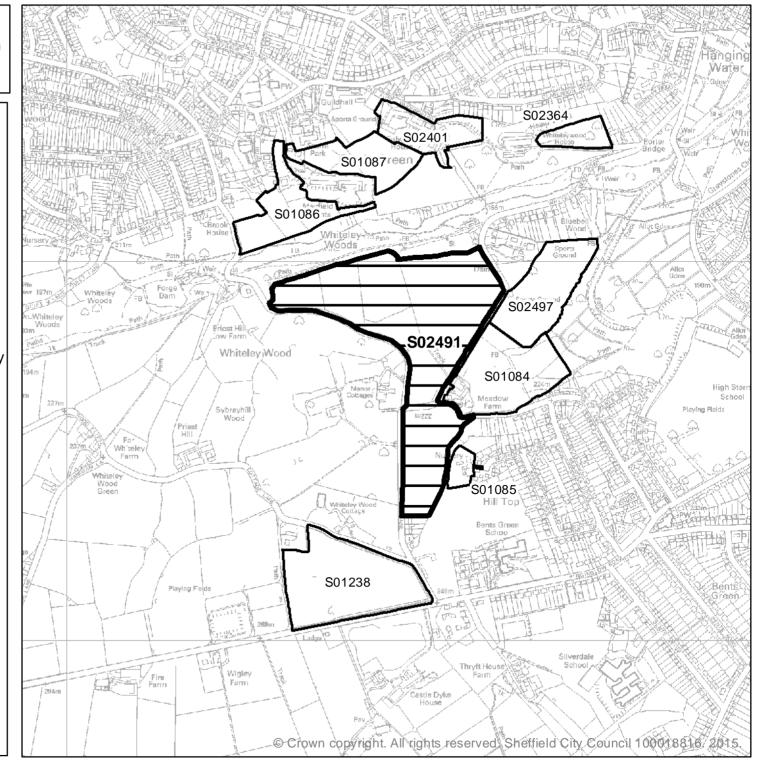
The SHLAA does <u>not</u> allocate land for housing development and does <u>not</u> make policy decisions on which sites should be developed.

Ward: Ecclesall Site Reference: S02491 Address: Land to south and west of Whiteley Wood Road, Sheffield, S11 7TJ Gross Area: 16.1ha

Planning Authority Boundary

Scale: 1:10,000

0 100 200 400 600 Metres





Site Suggested to the Council in the Green Belt

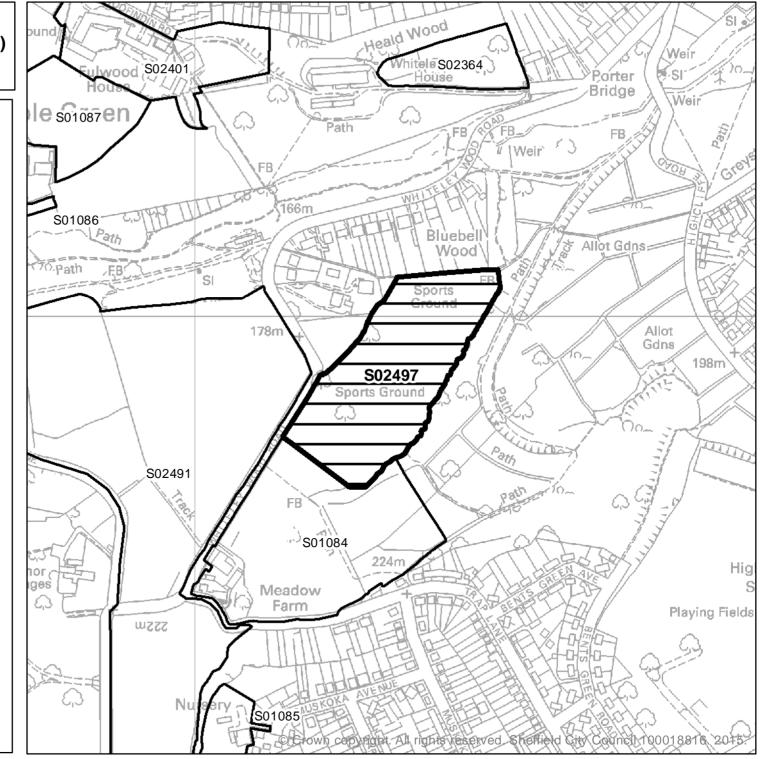
The suitability of sites in the Green Belt has <u>not</u> been assessed.

The SHLAA does <u>not</u> allocate land for housing development and does <u>not</u> make policy decisions on which sites should be developed.

Ward: Ecclesall Site Reference: S02497 Address: King Edward Playing Fields Whiteley Wood Road Sheffield S11 7FF Gross Area: 4.09ha

Planning Authority Boundary

Scale: 1:5,000





Site Suggested to the Council in the Green Belt

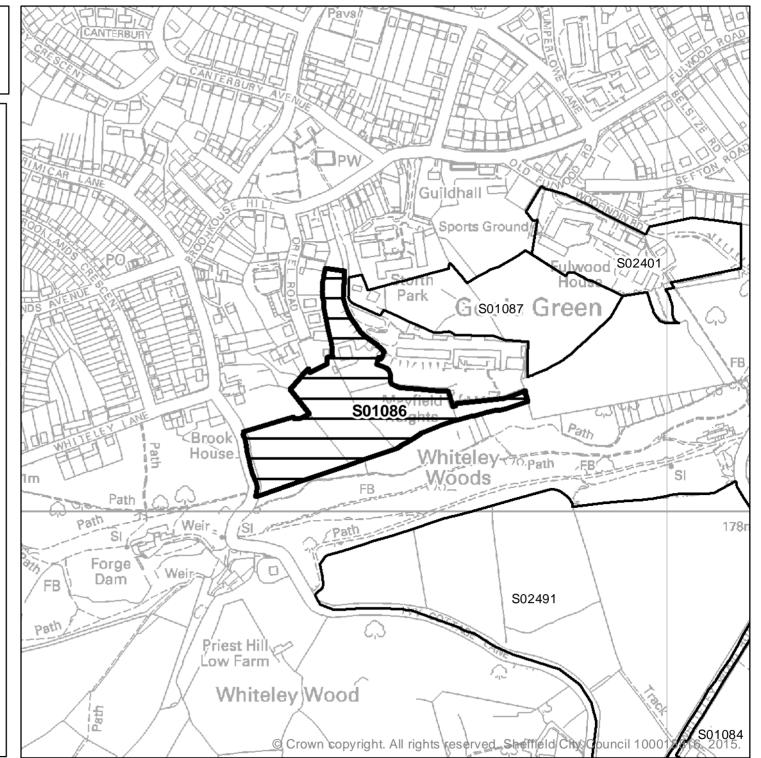
The suitability of sites in the Green Belt has <u>not</u> been assessed.

The SHLAA does <u>not</u> allocate land for housing development and does <u>not</u> make policy decisions on which sites should be developed.

Ward: Fulwood Site Reference: S01086 Address: Land off Brookhouse Hill, Fulwood, Sheffield, S10 Gross Area: 3.32ha

Planning Authority Boundary

Scale: 1:5,000





Site Suggested to the Council in the Green Belt

The suitability of sites in the Green Belt has <u>not</u> been assessed.

The SHLAA does <u>not</u> allocate land for housing development and does <u>not</u> make policy decisions on which sites should be developed.

Ward: Fulwood Site Reference: S01265 Address: Lodge Moor Sports Ground, Crimicar Lane, Sheffield, S10 4EP Gross Area: 3.77ha



Scale: 1:5,000





Site Suggested to the Council in the Green Belt

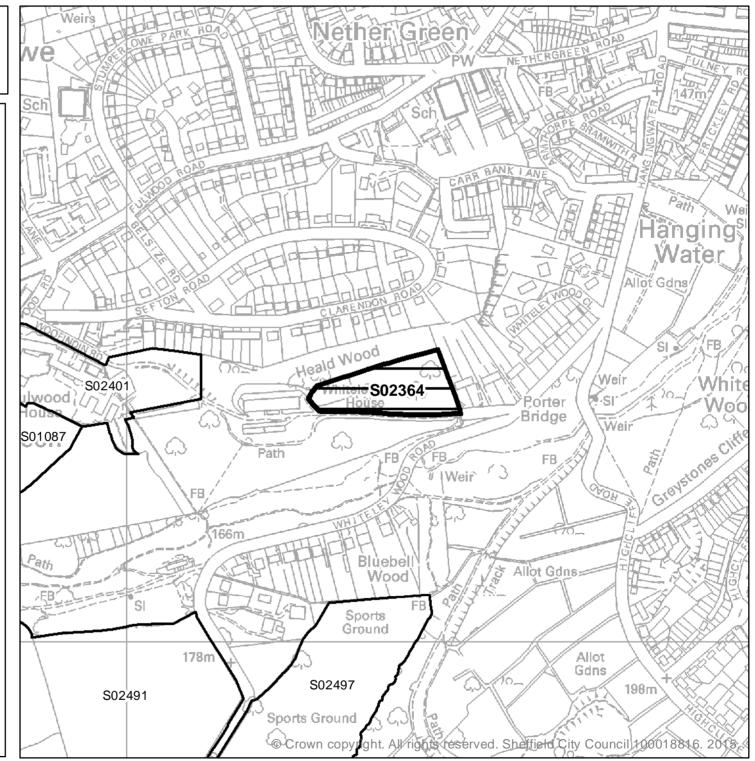
The suitability of sites in the Green Belt has <u>not</u> been assessed.

The SHLAA does <u>not</u> allocate land for housing development and does <u>not</u> make policy decisions on which sites should be developed.

Ward: Fulwood Site Reference: S02364 Address: Land north of Woofindin Avenue, Fulwood, Sheffield, S11 7FG Gross Area: 1.13ha

Planning Authority Boundary

Scale: 1:5,000





Site Suggested to the Council in the Green Belt

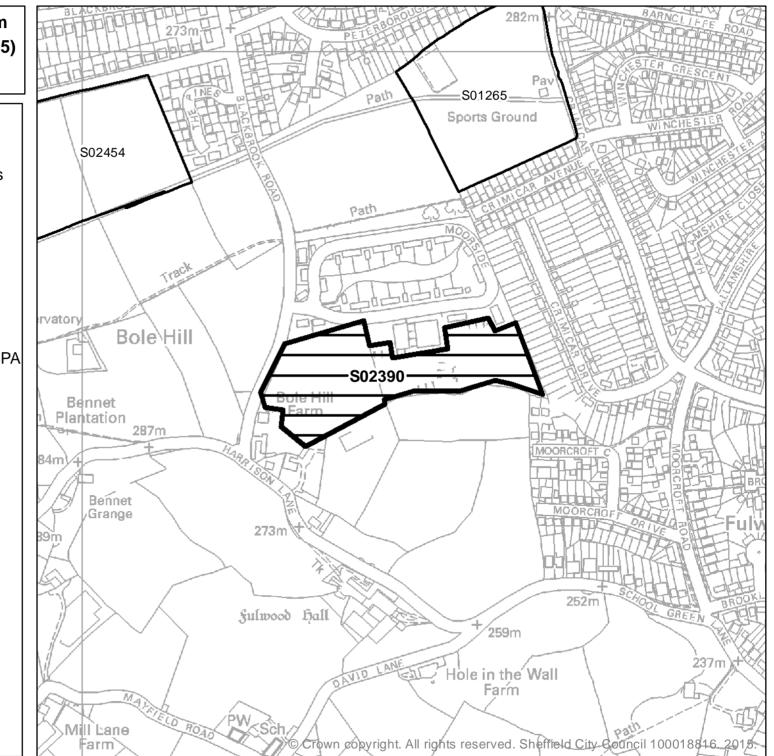
The suitability of sites in the Green Belt has <u>not</u> been assessed.

The SHLAA does <u>not</u> allocate land for housing development and does <u>not</u> make policy decisions on which sites should be developed.

Ward: Fulwood Site Reference: S02390 Address: Land of Blackbrook Road, S10 4PA Gross Area: 3.14ha

Planning Authority Boundary

Scale: 1:5,000





Site Suggested to the Council in the Green Belt


The suitability of sites in the Green Belt has <u>not</u> been assessed.

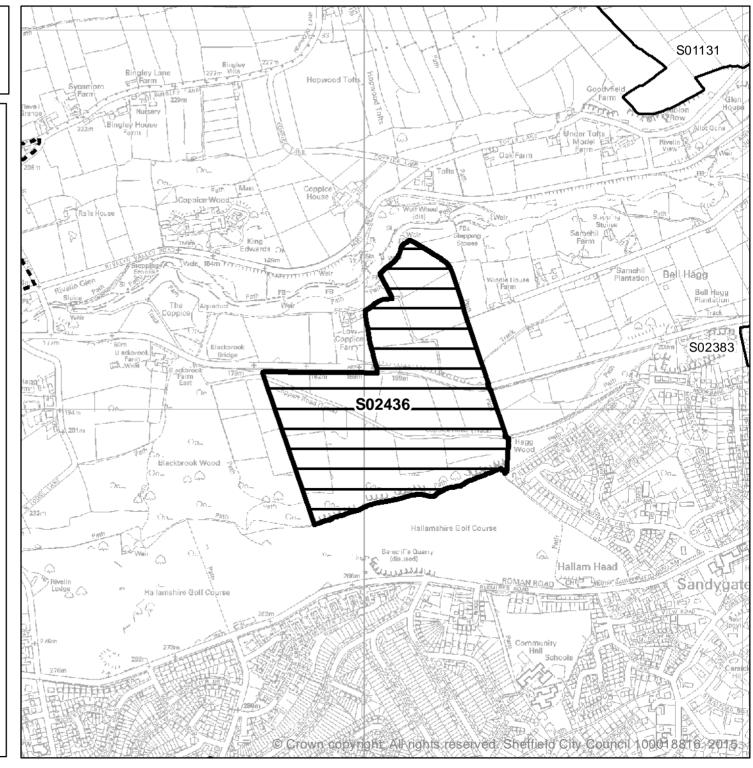
The SHLAA does <u>not</u> allocate land for housing development and does <u>not</u> make policy decisions on which sites should be developed.

Ward: Fulwood Site Reference: S02436 Address: Fields alongside A57 Manchester Rd, Crosspool, Sheffield, S10 Gross Area: 26.35ha



Scale: 1:10,000







Site Suggested to the Council in the Green Belt

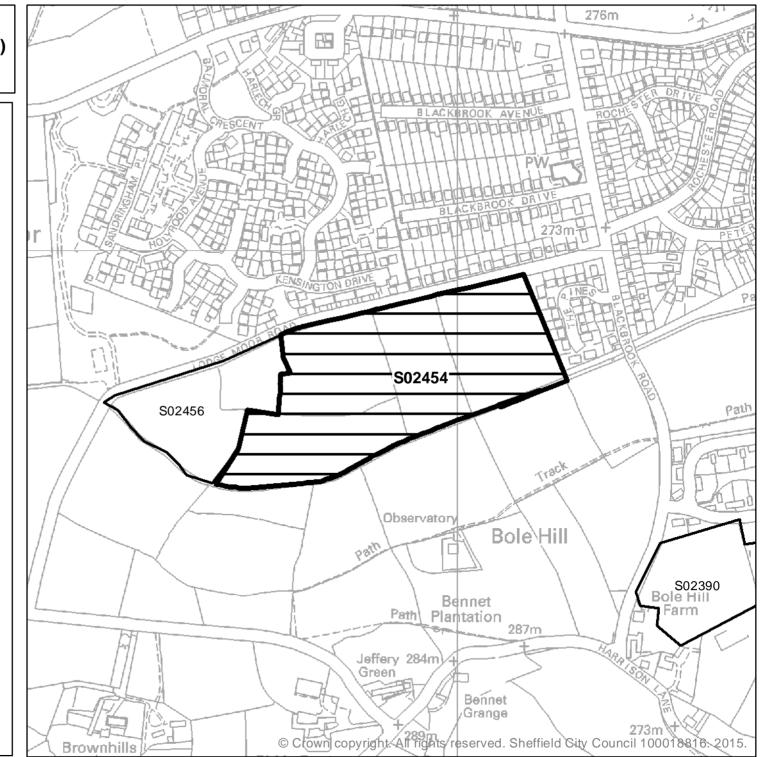
The suitability of sites in the Green Belt has <u>not</u> been assessed.

The SHLAA does <u>not</u> allocate land for housing development and does <u>not</u> make policy decisions on which sites should be developed.

Ward: Fulwood Site Reference: S02454 Address: Land at Lodge Moor Road, Sheffield, S10 4LU Gross Area: 7.01ha

Planning Authority Boundary

Scale: 1:5,000





Site Suggested to the Council in the Green Belt

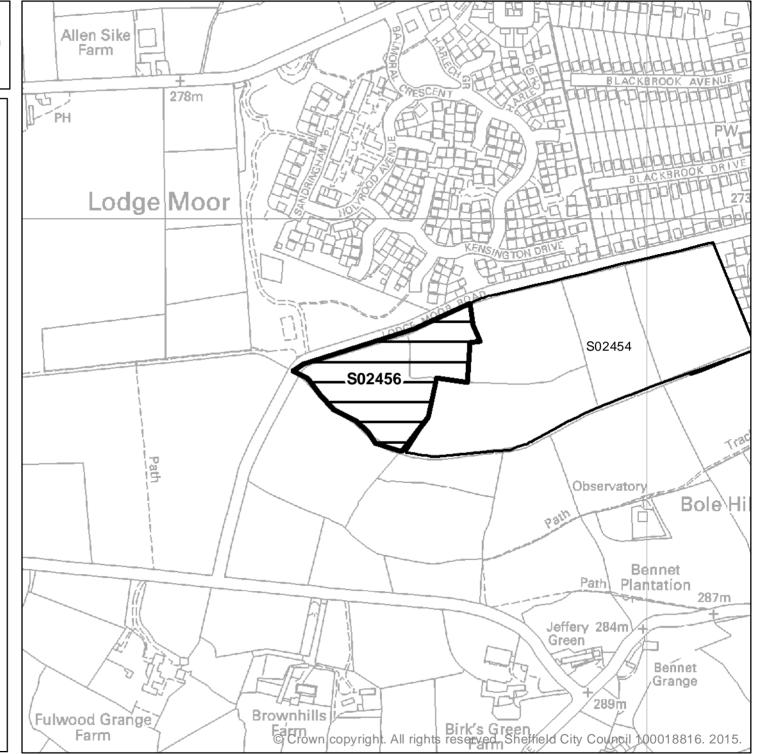
The suitability of sites in the Green Belt has <u>not</u> been assessed.

The SHLAA does <u>not</u> allocate land for housing development and does <u>not</u> make policy decisions on which sites should be developed.

Ward: Fulwood Site Reference: S02456 Address: Land to the south of Lodge Moor Road, Sheffield, S10 4LU Gross Area: 2.26ha

Planning Authority Boundary

Scale: 1:5,000





Site Suggested to the Council in the Green Belt

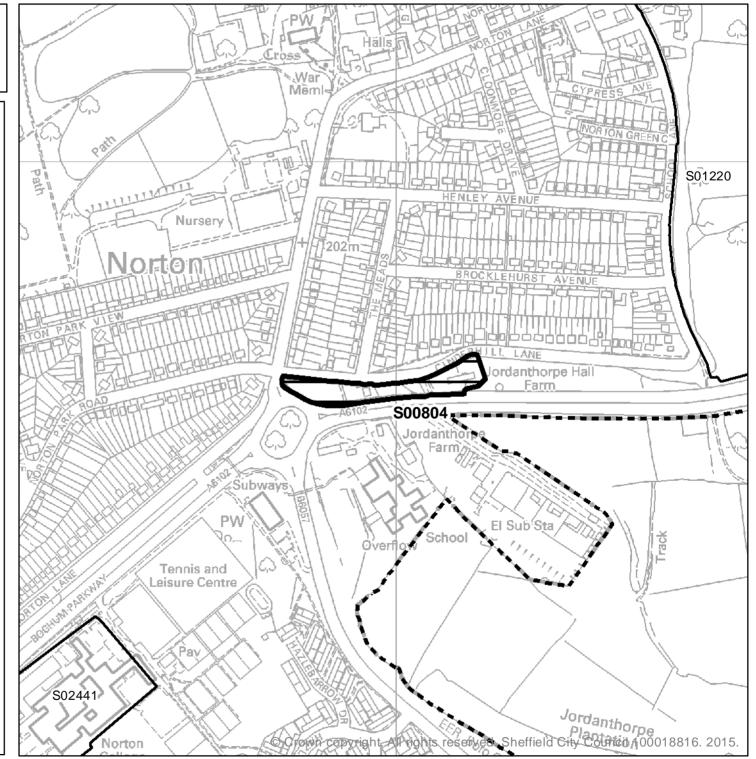
The suitability of sites in the Green Belt has <u>not</u> been assessed.

The SHLAA does <u>not</u> allocate land for housing development and does <u>not</u> make policy decisions on which sites should be developed.

Ward: Graves Park Site Reference: S00804 Address: Land off Cinderhill Lane, Norton, Sheffield S8 8JA Gross Area: 0.74ha



Scale: 1:5,000





Site Suggested to the Council in the Green Belt

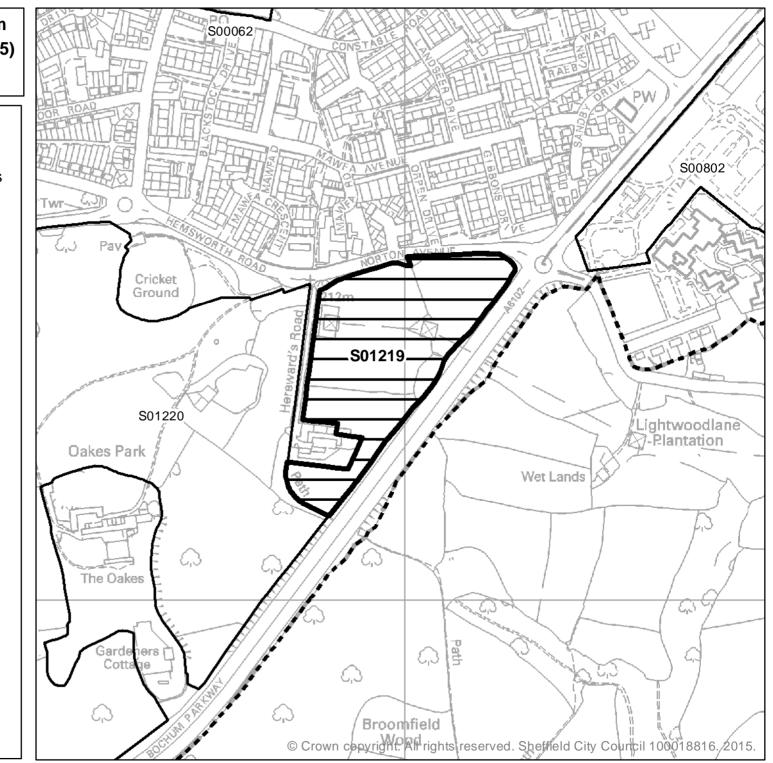
The suitability of sites in the Green Belt has <u>not</u> been assessed.

The SHLAA does <u>not</u> allocate land for housing development and does <u>not</u> make policy decisions on which sites should be developed.

Ward: Graves Park Site Reference: S01219 Address: Field To The West Of Bochum Parkway And South Of Norton Avenue, Sheffield, S14 1BP Gross Area: 4.85ha

Planning Authority Boundary

Scale: 1:5,000





Site Suggested to the Council in the Green Belt

The suitability of sites in the Green Belt has <u>not</u> been assessed.

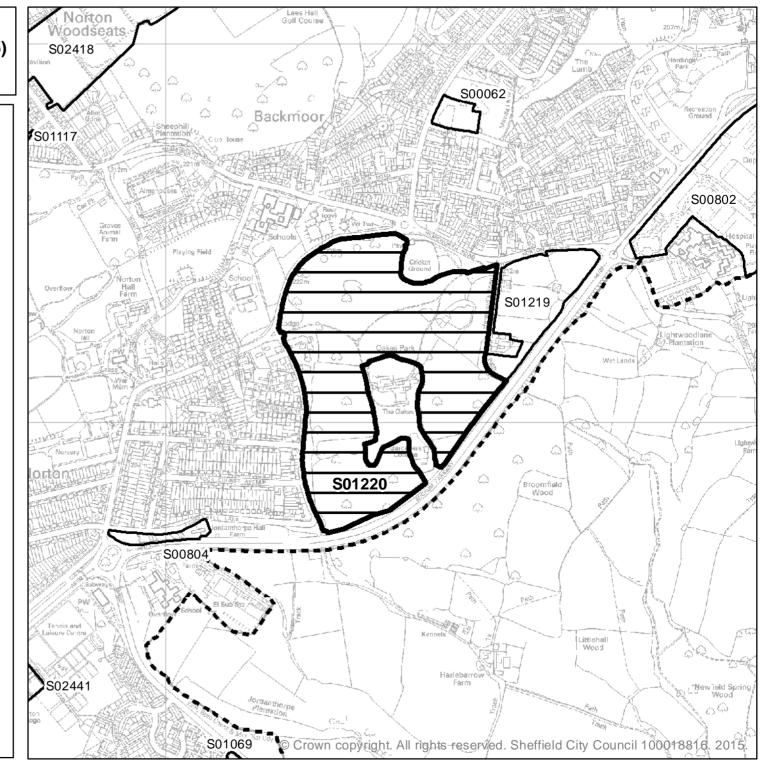
The SHLAA does <u>not</u> allocate land for housing development and does <u>not</u> make policy decisions on which sites should be developed.

Ward: Graves Park Site Reference: S01220 Address: Oakes Park off Bochum Parkway, Norton, Sheffield, S8 8BA Gross Area: 27.88ha



Scale: 1:10,000

0 100 200 400 600 Metres





Site Suggested to the Council in the Green Belt

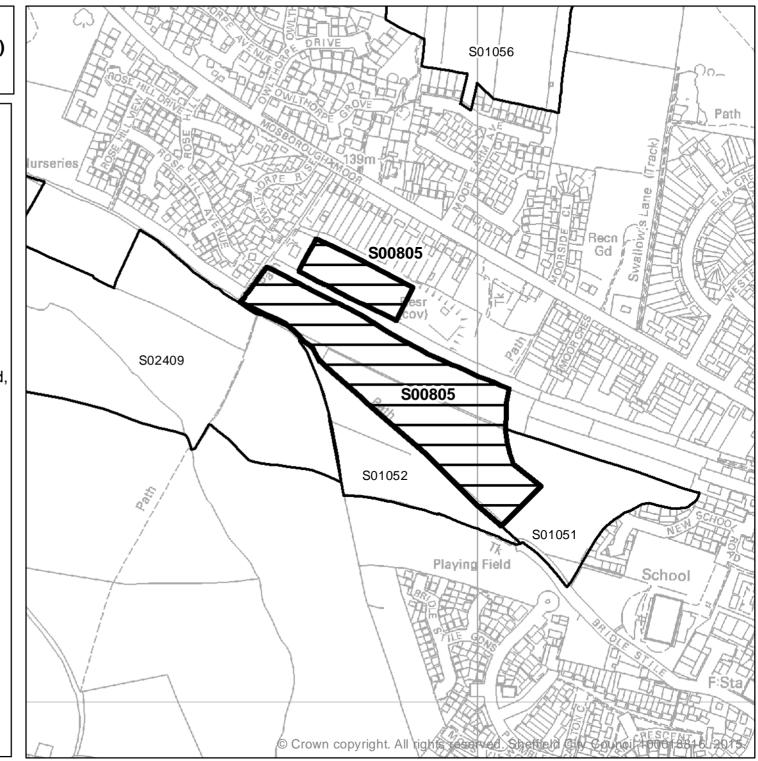
The suitability of sites in the Green Belt has <u>not</u> been assessed.

The SHLAA does <u>not</u> allocate land for housing development and does <u>not</u> make policy decisions on which sites should be developed.

Ward: Mosborough Site Reference: S00805 Address: Land to the South of Mosborough Moor and East of Rose Hill Avenue, Sheffield, S20 5AY Gross Area: 4.81ha

Planning Authority Boundary

Scale: 1:5,000





Site Suggested to the Council in the Green Belt

The suitability of sites in the Green Belt has <u>not</u> been assessed.

The SHLAA does <u>not</u> allocate land for housing development and does <u>not</u> make policy decisions on which sites should be developed.

Ward: Mosborough Site Reference: S01056 Address: Land to west of Elm Crescent, Mosborough, Sheffield, S20 5AS Gross Area: 23.19ha



Scale: 1:10,000

0 100 200 400 600 Metres





Site Suggested to the Council in the Green Belt

The suitability of sites in the Green Belt has <u>not</u> been assessed.

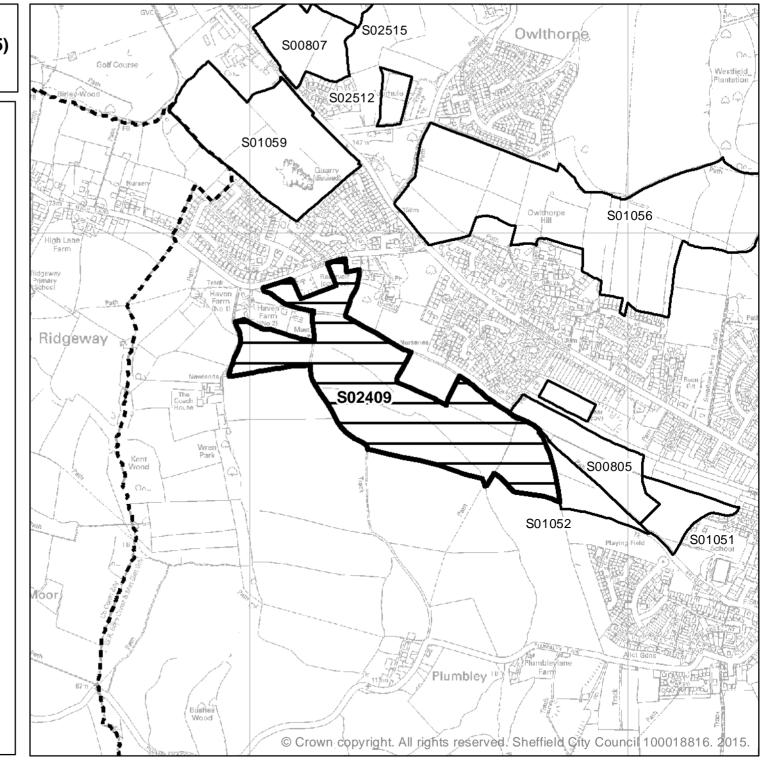
The SHLAA does <u>not</u> allocate land for housing development and does <u>not</u> make policy decisions on which sites should be developed.

Ward: Mosborough Site Reference: S02409 Address: Land at Haven Farm, Quarry Hill, S12 3XF Gross Area: 18.18ha

Planning Authority Boundary

Scale: 1:10,000

0 100 200 400 600 Metres





Site Suggested to the Council in the Green Belt

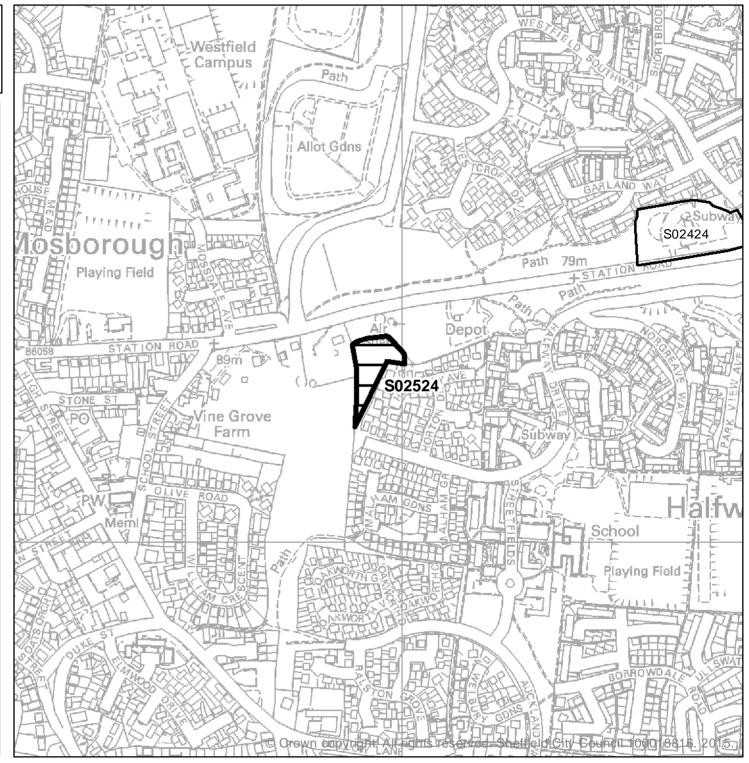
The suitability of sites in the Green Belt has <u>not</u> been assessed.

The SHLAA does <u>not</u> allocate land for housing development and does <u>not</u> make policy decisions on which sites should be developed.

Ward: Mosborough Site Reference: S02524 Address: Land West of Helmsley Avenue Sheffield, Sheffield, S20 Gross Area: 0.35ha

Planning Authority Boundary

Scale: 1:5,000





Site Suggested to the Council in the Green Belt

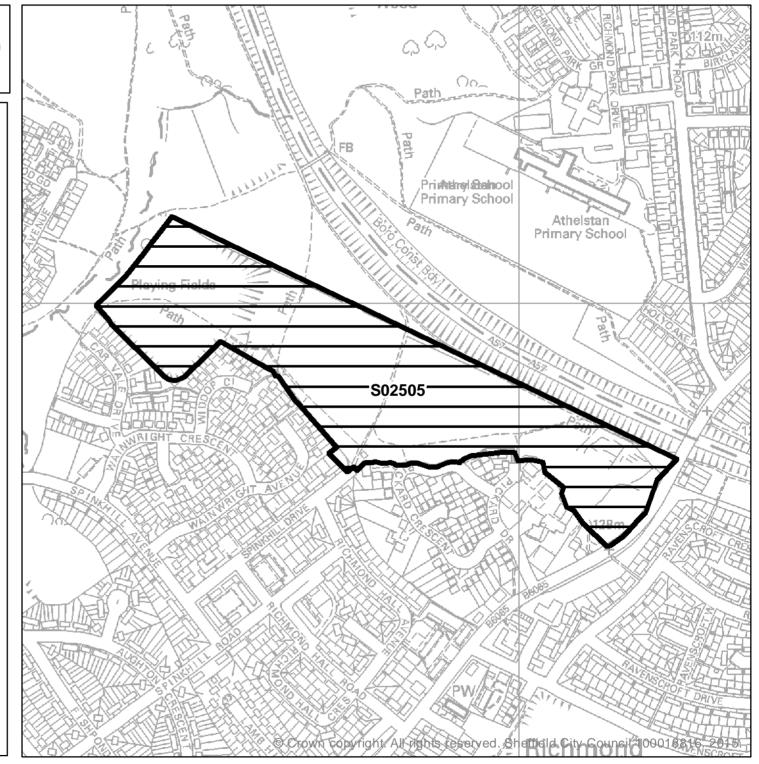
The suitability of sites in the Green Belt has <u>not</u> been assessed.

The SHLAA does <u>not</u> allocate land for housing development and does <u>not</u> make policy decisions on which sites should be developed.

Ward: Richmond Site Reference: S02505 Address: Land adjacent to Spinkhill Drive, Sheffield S13 Gross Area: 10.74ha

Planning Authority Boundary

Scale: 1:5,000





Site Suggested to the Council in the Green Belt

The suitability of sites in the Green Belt has <u>not</u> been assessed.

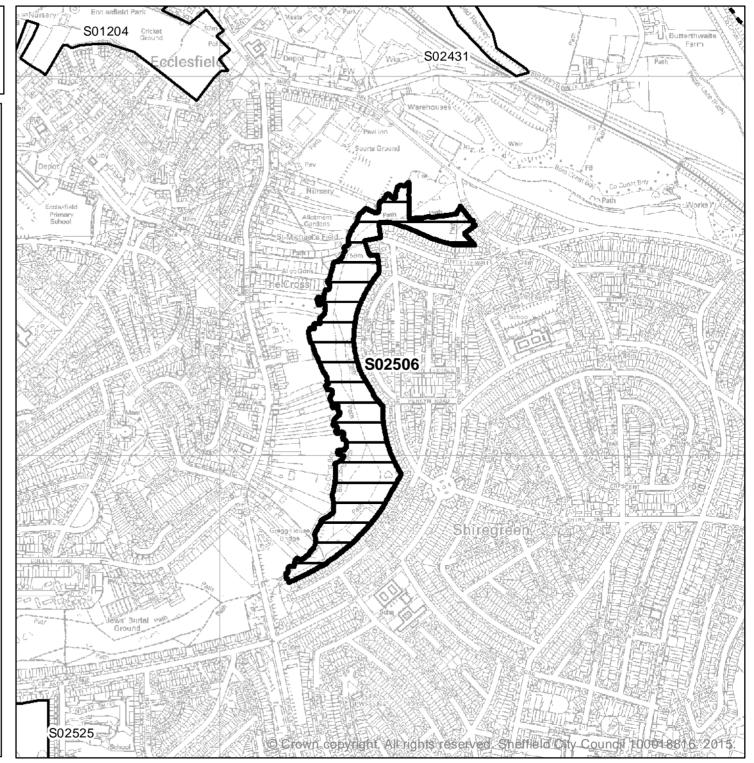
The SHLAA does <u>not</u> allocate land for housing development and does <u>not</u> make policy decisions on which sites should be developed.

Ward: Shiregreen and Brightside Site Reference: S02506 Address: Land to rear of Hartley Brook Avenue and Godric Road, Sheffield, S5 Gross Area: 12.27ha

Planning Authority Boundary

Scale: 1:10,000

0 100 200 400 600 Metres



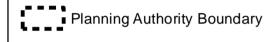


Site Suggested to the Council in the Green Belt

The suitability of sites in the Green Belt has <u>not</u> been assessed.

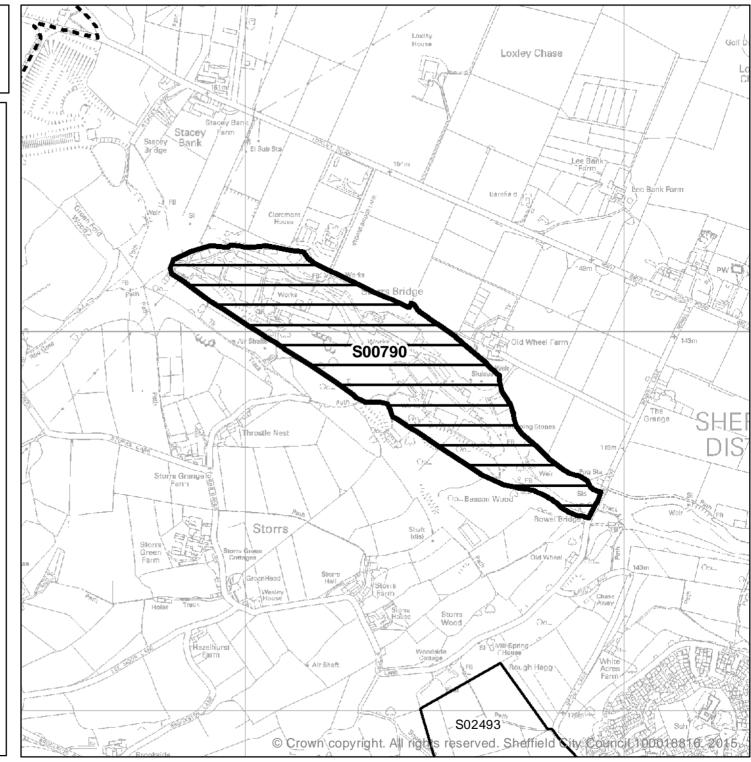
The SHLAA does <u>not</u> allocate land for housing development and does <u>not</u> make policy decisions on which sites should be developed.

Ward: Stannington Site Reference: S00790 Address: Hepworth's Refractory, off Rowell Lane, Loxley, Sheffield, S6 6SX Gross Area: 25.33ha



Scale: 1:10,000

0 100 200 400 600 Metres





Site Suggested to the Council in the Green Belt

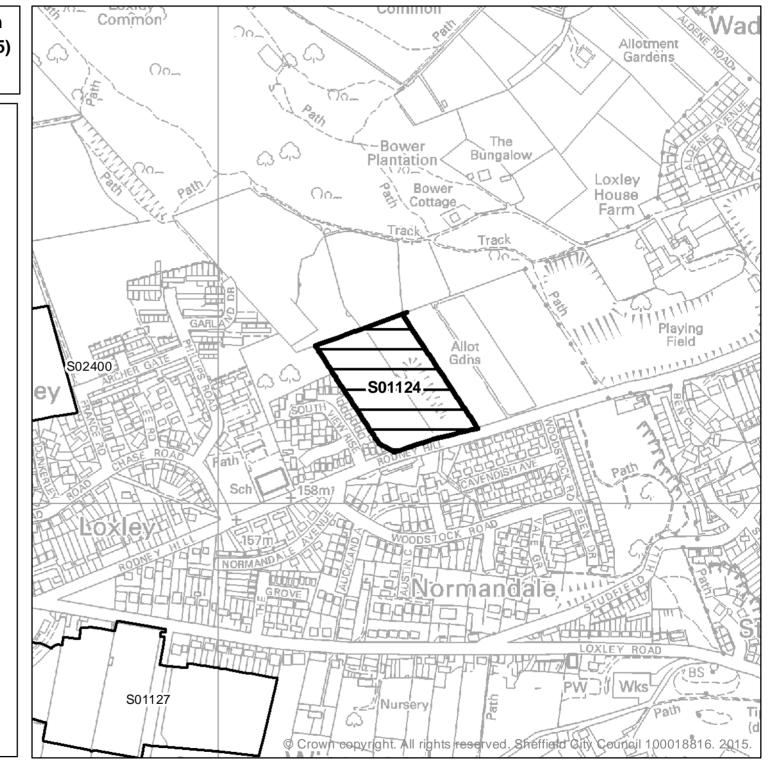
The suitability of sites in the Green Belt has <u>not</u> been assessed.

The SHLAA does <u>not</u> allocate land for housing development and does <u>not</u> make policy decisions on which sites should be developed.

Ward: Stannington Site Reference: S01124 Address: Land east of South View Rise/ north of Rodney Hill, Loxley, Sheffield, S6 6SG Gross Area: 2.08ha

Planning Authority Boundary

Scale: 1:5,000





Site Suggested to the Council in the Green Belt

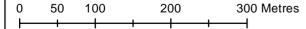
The suitability of sites in the Green Belt has <u>not</u> been assessed.

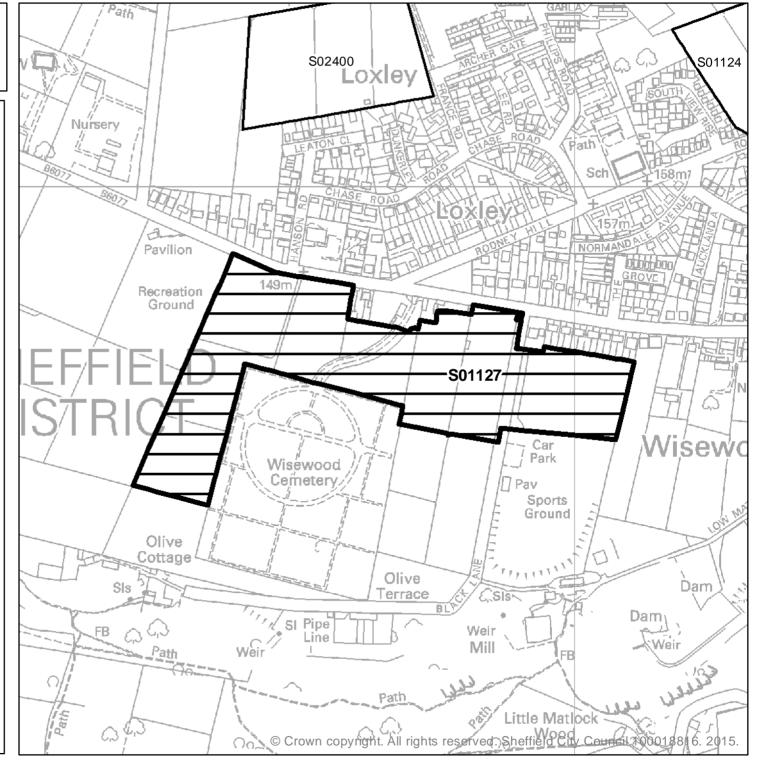
The SHLAA does <u>not</u> allocate land for housing development and does <u>not</u> make policy decisions on which sites should be developed.

Ward: Stannington Site Reference: S01127 Address: Land to the south of Loxley Road, Loxley, Sheffield, S6 6RR Gross Area: 8.81ha



Scale: 1:5,000







Site Suggested to the Council in the Green Belt

The suitability of sites in the Green Belt has <u>not</u> been assessed.

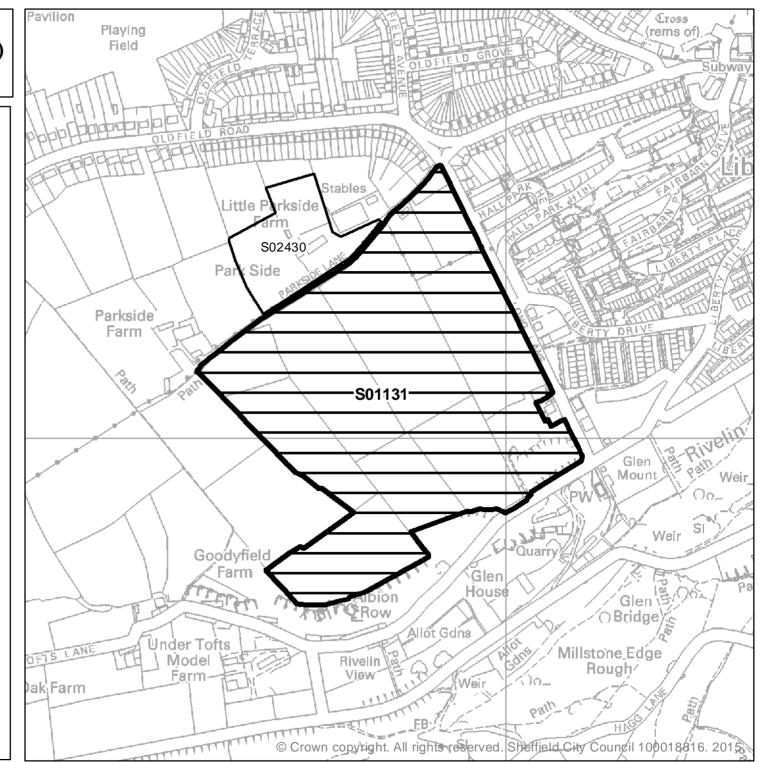
The SHLAA does <u>not</u> allocate land for housing development and does <u>not</u> make policy decisions on which sites should be developed.

Ward: Stannington Site Reference: S01131 Address: Land to the west of Long Lane, Stannington, Sheffield, S6 6ED Gross Area: 14.55ha

Planning Authority Boundary

300 Metres

Scale: 1:5,000





Site Suggested to the Council in the Green Belt

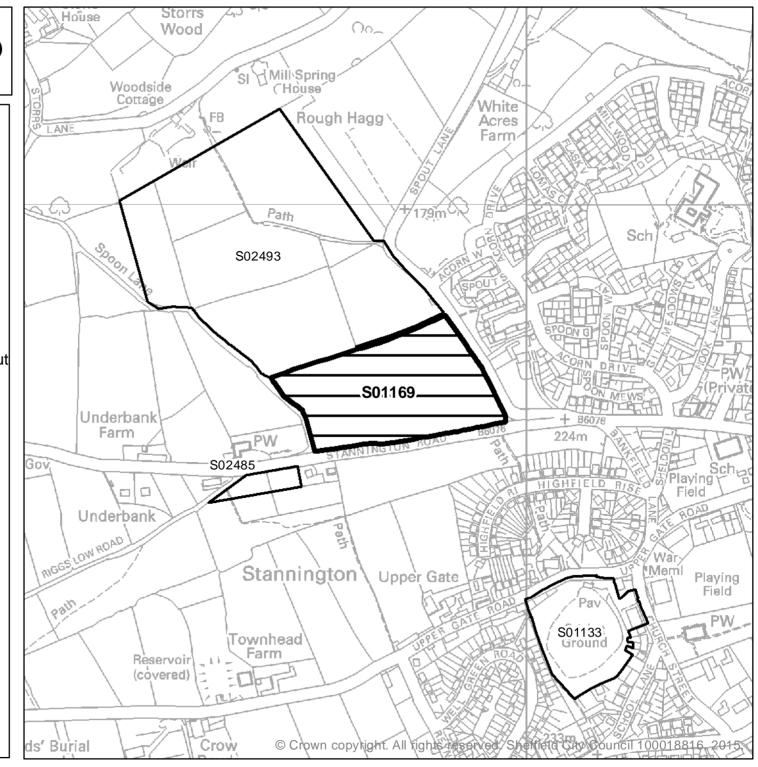
The suitability of sites in the Green Belt has <u>not</u> been assessed.

The SHLAA does <u>not</u> allocate land for housing development and does <u>not</u> make policy decisions on which sites should be developed.

Ward: Stannington Site Reference: S01169 Address: Land Opposite Spout House, Spout Lane, Sheffield S6 6EF Sheffield, S6 6EF Gross Area: 3.29ha

Planning Authority Boundary

Scale: 1:5,000





Site Suggested to the Council in the Green Belt

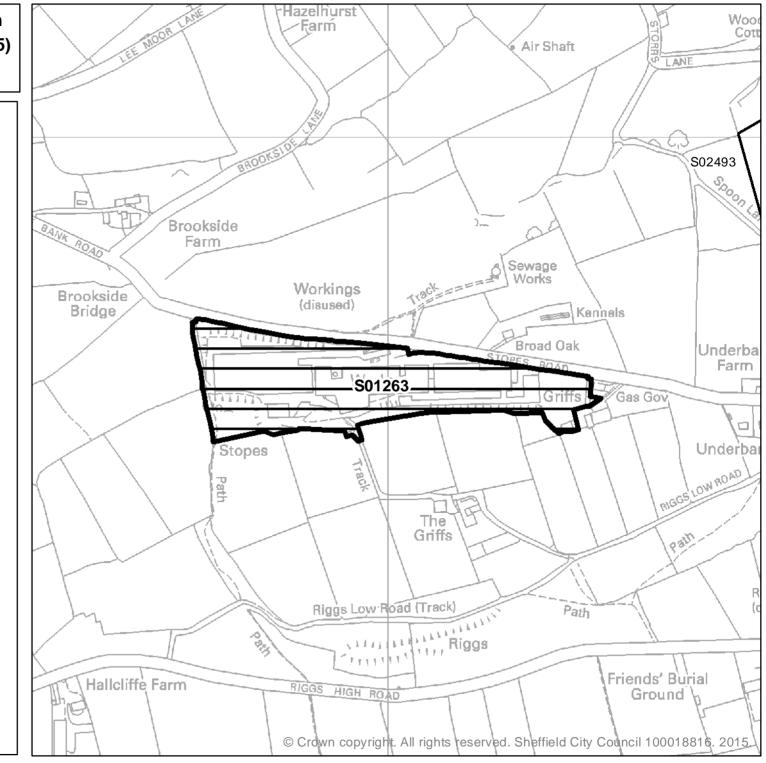
The suitability of sites in the Green Belt has <u>not</u> been assessed.

The SHLAA does <u>not</u> allocate land for housing development and does <u>not</u> make policy decisions on which sites should be developed.

Ward: Stannington Site Reference: S01263 Address: Griff Works, Stopes Road, Stannington, S6 6BW Gross Area: 5.03ha

Planning Authority Boundary

Scale: 1:5,000





Site Suggested to the Council in the Green Belt

The suitability of sites in the Green Belt has <u>not</u> been assessed.

The SHLAA does <u>not</u> allocate land for housing development and does <u>not</u> make policy decisions on which sites should be developed.

Ward: Stannington Site Reference: S02362 Address: Land north east side of Worrall Road, Worrall Sheffield, S35 Gross Area: 13.02ha

Planning Authority Boundary

Scale: 1:5,000





Site Suggested to the Council in the Green Belt

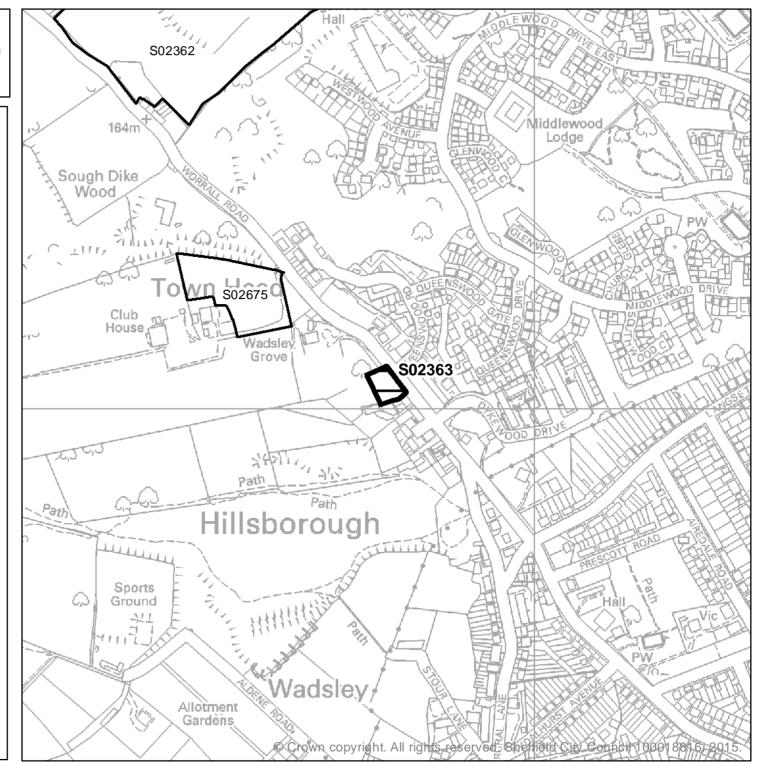
The suitability of sites in the Green Belt has <u>not</u> been assessed.

The SHLAA does <u>not</u> allocate land for housing development and does <u>not</u> make policy decisions on which sites should be developed.

Ward: Stannington Site Reference: S02363 Address: Land between Wadsley Grove and 325 Worrall Road, Wadsley, S64BE Gross Area: 0.15ha

Planning Authority Boundary

Scale: 1:5,000





Site Suggested to the Council in the Green Belt

The suitability of sites in the Green Belt has <u>not</u> been assessed.

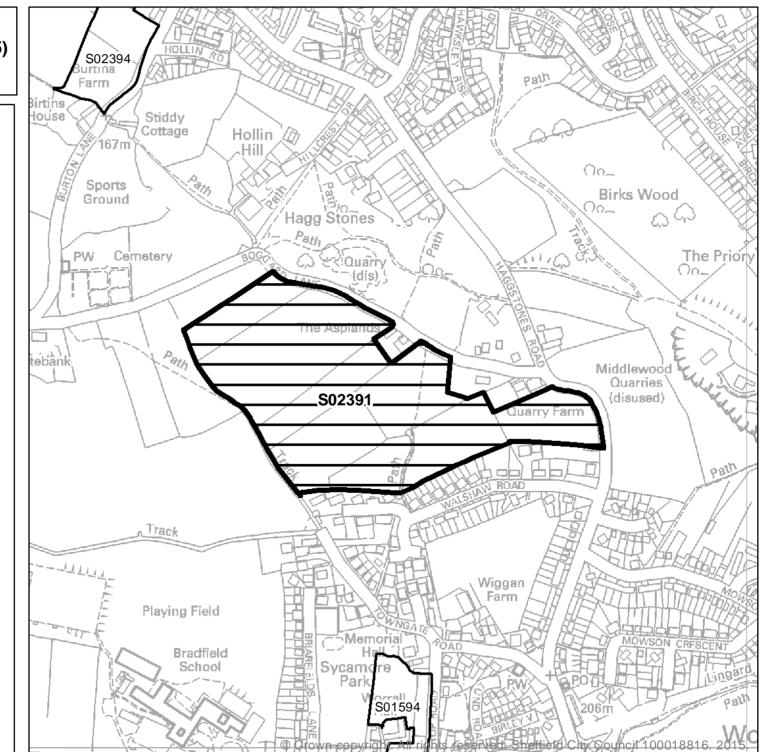
The SHLAA does <u>not</u> allocate land for housing development and does <u>not</u> make policy decisions on which sites should be developed.

Ward: Stannington Site Reference: S02391 Address: Land off Boggard Lane, Worrall, S35 Gross Area: 8.12ha

Planning Authority Boundary

300 Metres

Scale: 1:5,000





Site Suggested to the Council in the Green Belt

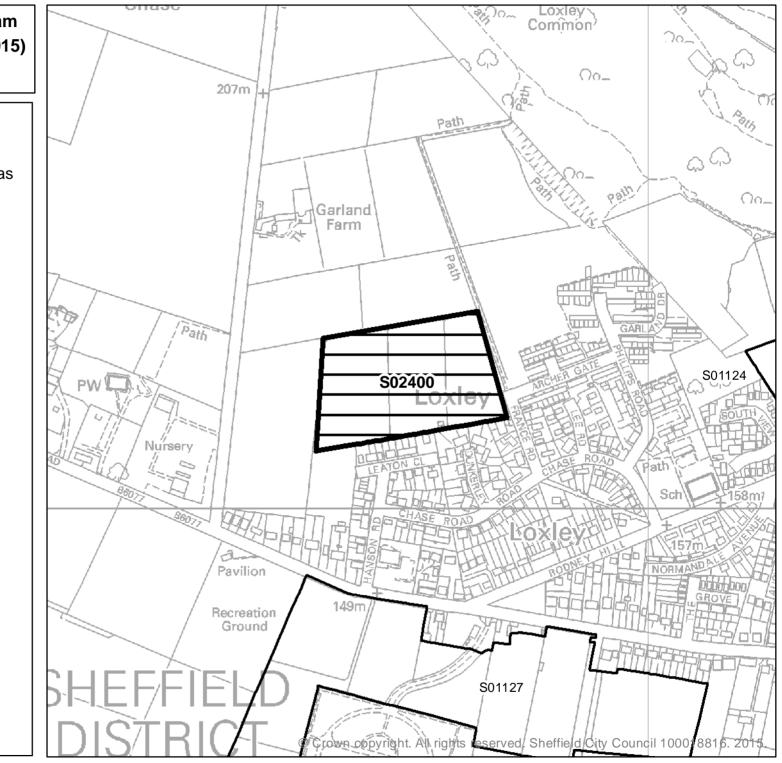
The suitability of sites in the Green Belt has <u>not</u> been assessed.

The SHLAA does <u>not</u> allocate land for housing development and does <u>not</u> make policy decisions on which sites should be developed.

Ward: Stannington Site Reference: S02400 Address: Land to West of France Road, Loxley, Sheffield, S6 Gross Area: 3.38ha

Planning Authority Boundary

Scale: 1:5,000





Site Suggested to the Council in the Green Belt

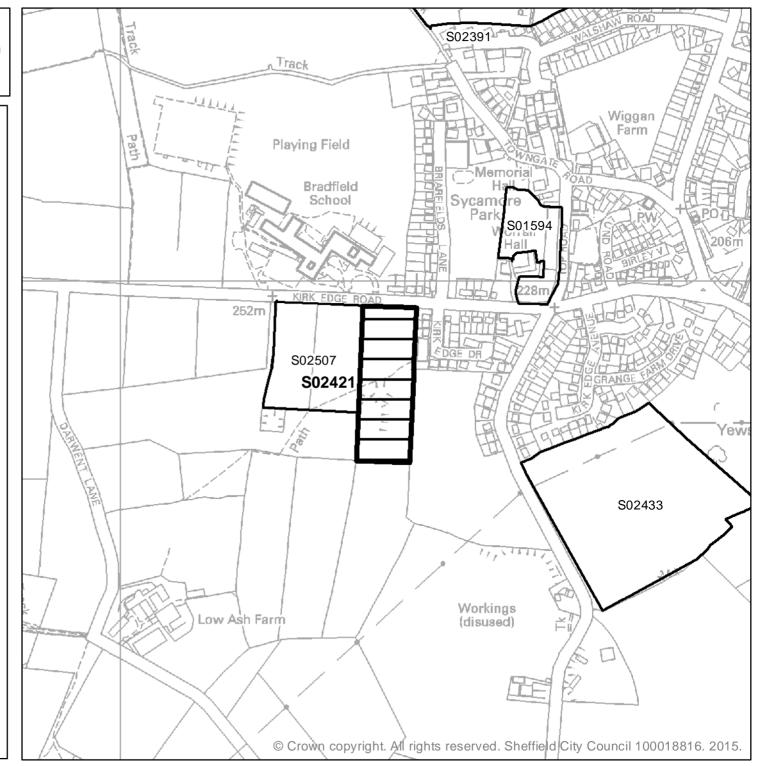
The suitability of sites in the Green Belt has <u>not</u> been assessed.

The SHLAA does <u>not</u> allocate land for housing development and does <u>not</u> make policy decisions on which sites should be developed.

Ward: Stannington Site Reference: S02421 Address: Land off Kirk Edge Road, Worrall, Sheffield, S35 Gross Area: 1.44ha

Planning Authority Boundary

Scale: 1:5,000





Site Suggested to the Council in the Green Belt

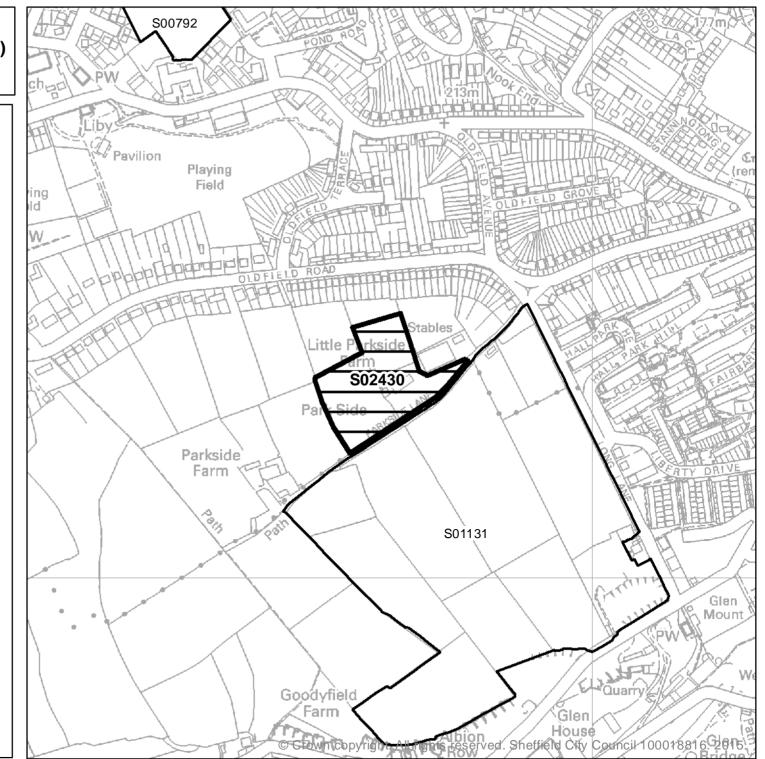
The suitability of sites in the Green Belt has <u>not</u> been assessed.

The SHLAA does <u>not</u> allocate land for housing development and does <u>not</u> make policy decisions on which sites should be developed.

Ward: Stannington Site Reference: S02430 Address: Land at Little Parkside Farm, Parkside Lane, Stannington, Sheffield, S6 6ED Gross Area: 1.71ha

Planning Authority Boundary

Scale: 1:5,000





Site Suggested to the Council in the Green Belt

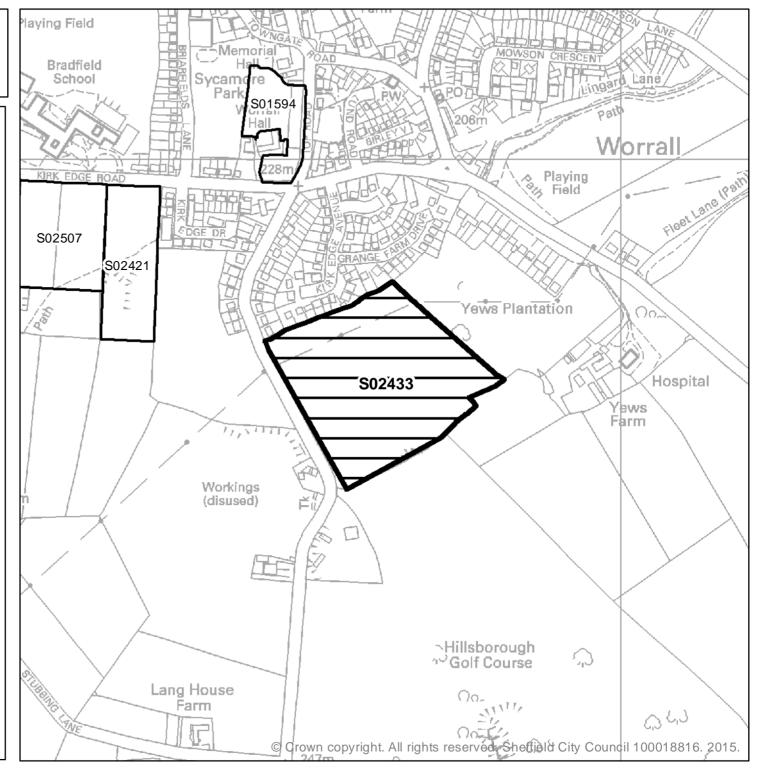
The suitability of sites in the Green Belt has <u>not</u> been assessed.

The SHLAA does <u>not</u> allocate land for housing development and does <u>not</u> make policy decisions on which sites should be developed.

Ward: Stannington Site Reference: S02433 Address: land opposite 114 Long Lane, Worrall S35 0AF Gross Area: 4.6ha

Planning Authority Boundary

Scale: 1:5,000





Site Suggested to the Council in the Green Belt

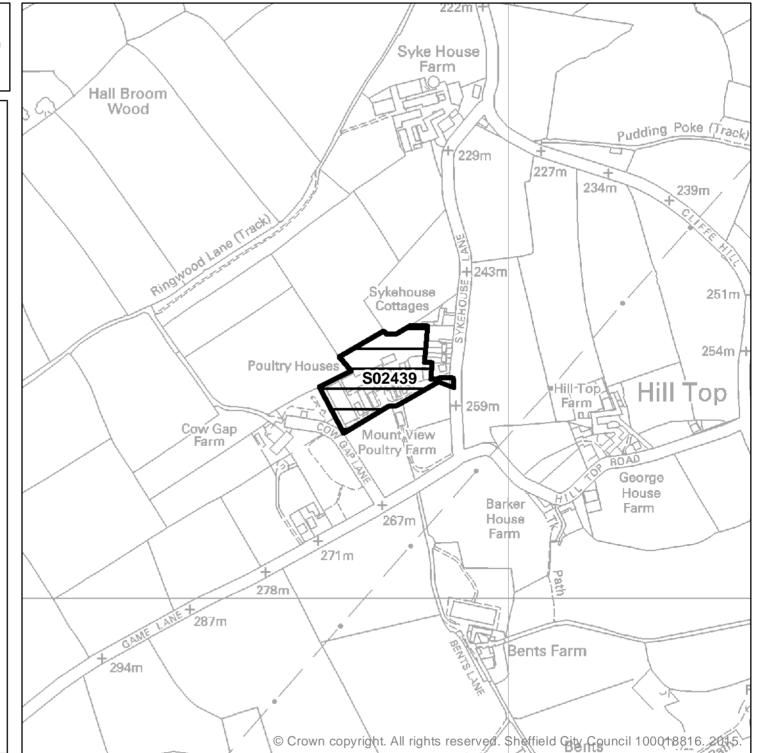
The suitability of sites in the Green Belt has <u>not</u> been assessed.

The SHLAA does <u>not</u> allocate land for housing development and does <u>not</u> make policy decisions on which sites should be developed.

Ward: Stannington Site Reference: S02439 Address: Mount View Farm, Sykehouse Lane, Sheffield S6 6HG Gross Area: 1.23ha

Planning Authority Boundary

Scale: 1:5,000





Site Suggested to the Council in the Green Belt

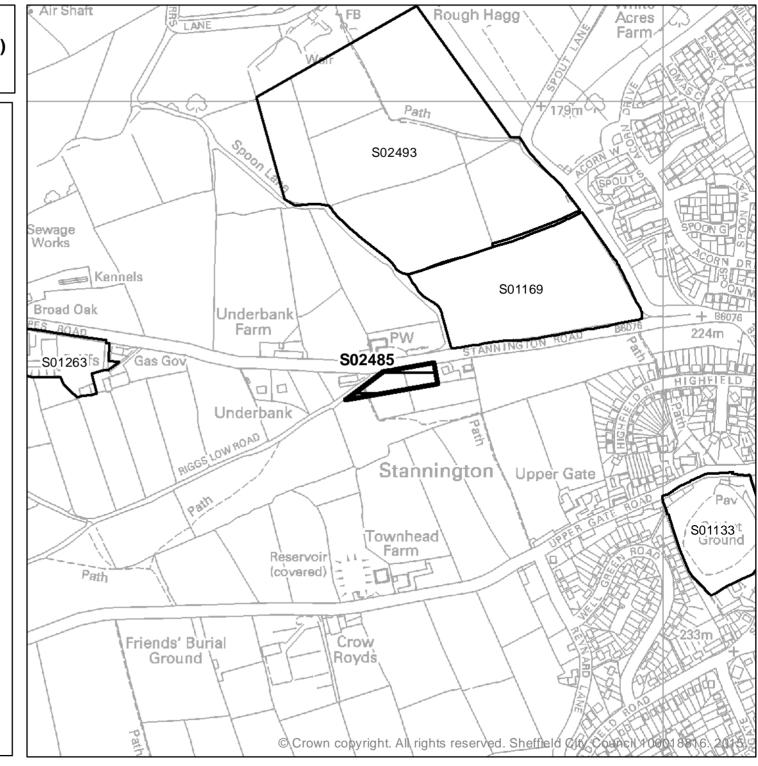
The suitability of sites in the Green Belt has <u>not</u> been assessed.

The SHLAA does <u>not</u> allocate land for housing development and does <u>not</u> make policy decisions on which sites should be developed.

Ward: Stannington Site Reference: S02485 Address: Land to west of 823 Stannington Road, Sheffield, S6 6AP Gross Area: 0.27ha



Scale: 1:5,000





Site Suggested to the Council in the Green Belt

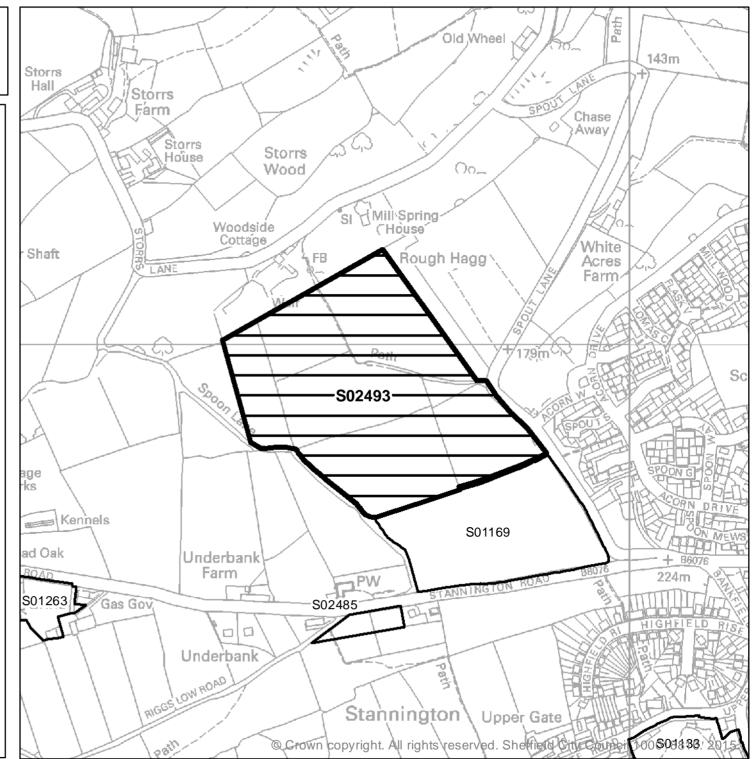
The suitability of sites in the Green Belt has <u>not</u> been assessed.

The SHLAA does <u>not</u> allocate land for housing development and does <u>not</u> make policy decisions on which sites should be developed.

Ward: Stannington Site Reference: S02493 Address: Land off Spout Lane, Sheffield, S6 Gross Area: 8.32ha

Planning Authority Boundary

Scale: 1:5,000





Site Suggested to the Council in the Green Belt

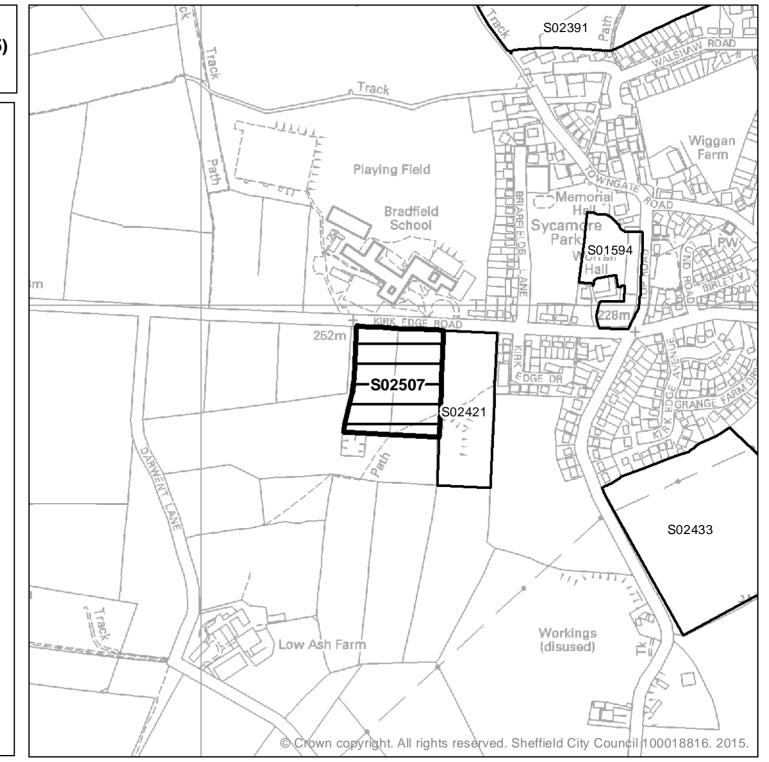
The suitability of sites in the Green Belt has <u>not</u> been assessed.

The SHLAA does <u>not</u> allocate land for housing development and does <u>not</u> make policy decisions on which sites should be developed.

Ward: Stannington Site Reference: S02507 Address: land to South of Kirk Edge Road, Worrall, Sheffield, S35 Gross Area: 1.66ha

Planning Authority Boundary

Scale: 1:5,000





Site Suggested to the Council in the Green Belt

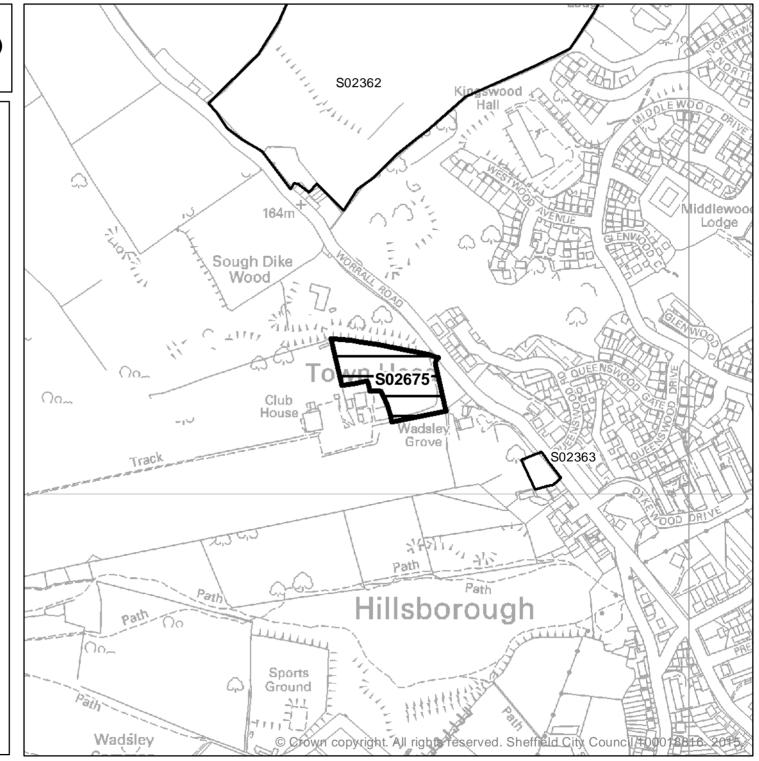
The suitability of sites in the Green Belt has <u>not</u> been assessed.

The SHLAA does <u>not</u> allocate land for housing development and does <u>not</u> make policy decisions on which sites should be developed.

Ward: Stannington Site Reference: S02675 Address: Land at Hillsborough Golf Club, Worrall Road, Sheffield, S6 4BE Gross Area: 1ha

Planning Authority Boundary

Scale: 1:5,000





Site Suggested to the Council in the Green Belt

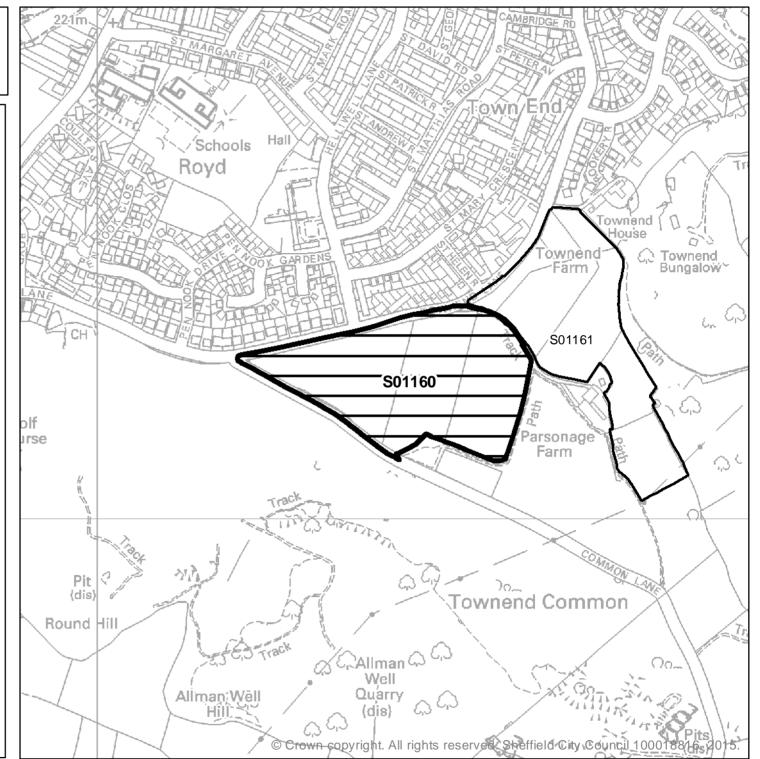
The suitability of sites in the Green Belt has <u>not</u> been assessed.

The SHLAA does <u>not</u> allocate land for housing development and does <u>not</u> make policy decisions on which sites should be developed.

Ward: Stocksbridge and Upper Don Site Reference: S01160 Address: Land off Townend Lane (west site), Deepcar, Sheffield, S36 Gross Area: 4.82ha

Planning Authority Boundary

Scale: 1:5,000





Site Suggested to the Council in the Green Belt

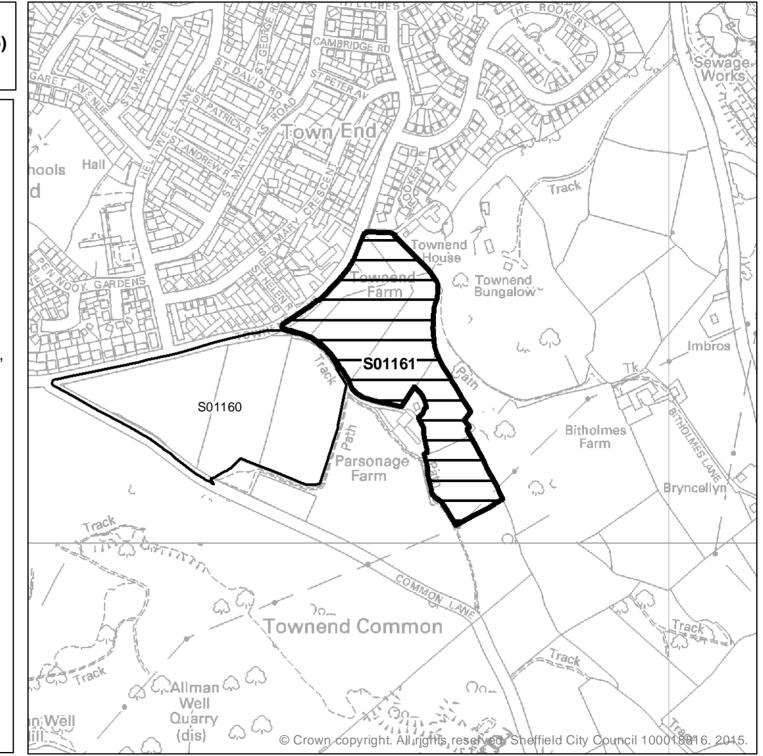
The suitability of sites in the Green Belt has <u>not</u> been assessed.

The SHLAA does <u>not</u> allocate land for housing development and does <u>not</u> make policy decisions on which sites should be developed.

Ward: Stocksbridge and Upper Don Site Reference: S01161 Address: Land off Townend Lane (east site), Deepcar, Sheffield, S36 Gross Area: 3.99ha

Planning Authority Boundary

Scale: 1:5,000





Site Suggested to the Council in the Green Belt

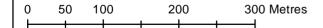
The suitability of sites in the Green Belt has <u>not</u> been assessed.

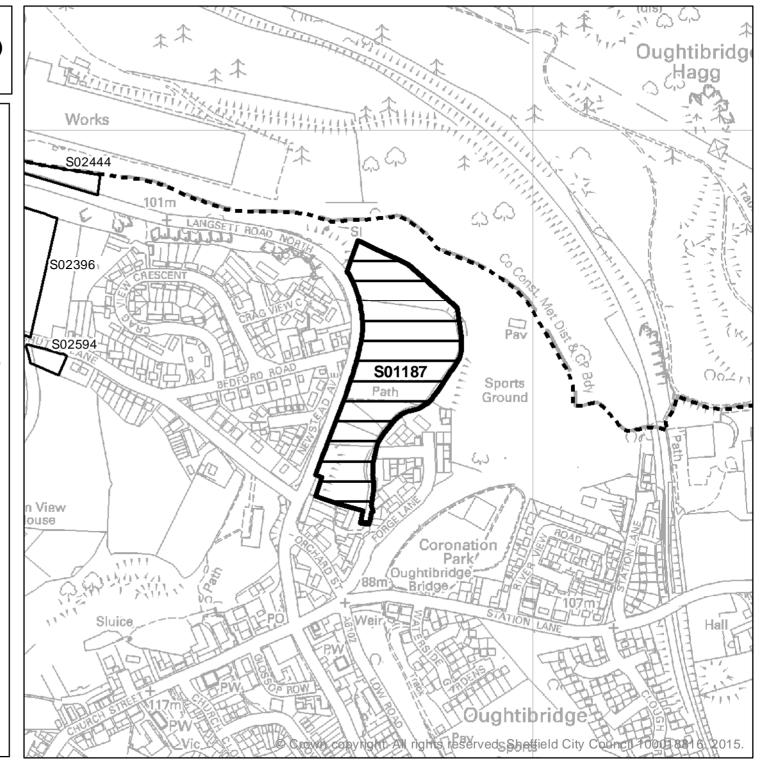
The SHLAA does <u>not</u> allocate land for housing development and does <u>not</u> make policy decisions on which sites should be developed.

Ward: Stocksbridge and Upper Don Site Reference: S01187 Address: Land east of Langsett Road North, Oughtibridge, Sheffield, S35 0DN Gross Area: 3.36ha

Planning Authority Boundary

Scale: 1:5,000







Site Suggested to the Council in the Green Belt

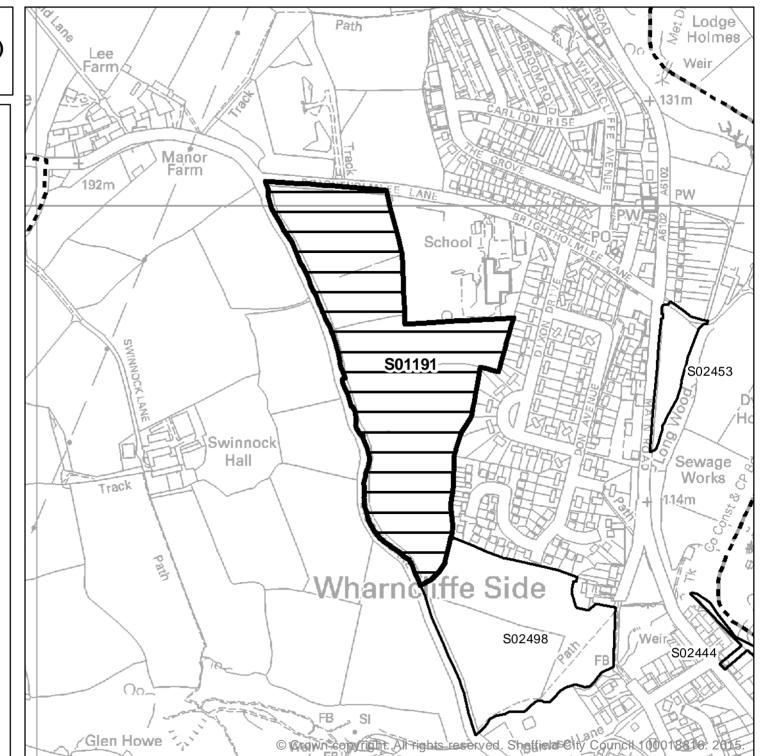
The suitability of sites in the Green Belt has <u>not</u> been assessed.

The SHLAA does <u>not</u> allocate land for housing development and does <u>not</u> make policy decisions on which sites should be developed.

Ward: Stocksbridge and Upper Don Site Reference: S01191 Address: Land To West And South Of Wharncliffe Side Primary School, Brightholmlee Lane, Sheffield, S35 0DD Gross Area: 7.12ha

Planning Authority Boundary

Scale: 1:5,000





Site Suggested to the Council in the Green Belt

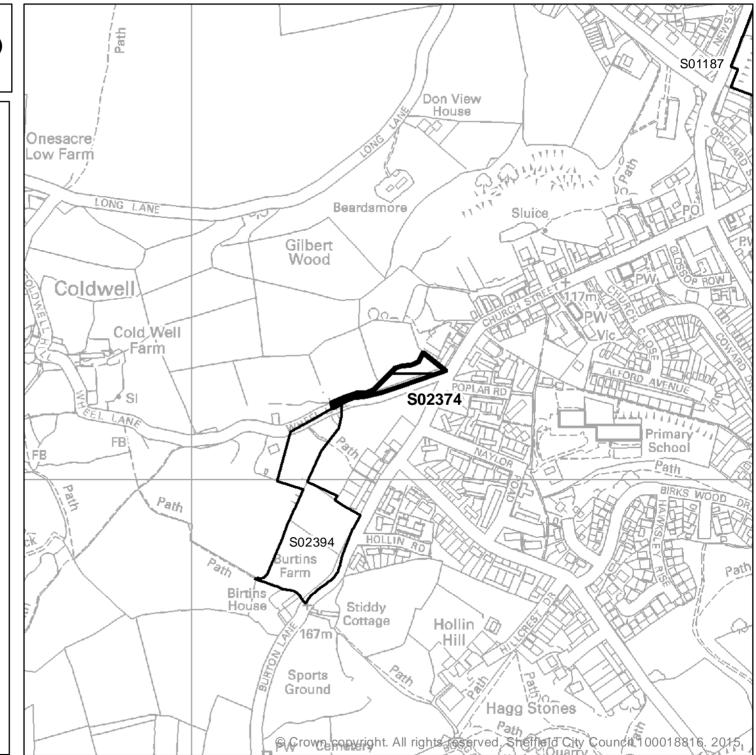
The suitability of sites in the Green Belt has <u>not</u> been assessed.

The SHLAA does <u>not</u> allocate land for housing development and does <u>not</u> make policy decisions on which sites should be developed.

Ward: Stocksbridge and Upper Don Site Reference: S02374 Address: Land north of Wheel Lane Oughtibridge Sheffield S35 0HU Gross Area: 0.23ha

Planning Authority Boundary

Scale: 1:5,000





Site Suggested to the Council in the Green Belt

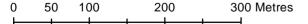
The suitability of sites in the Green Belt has <u>not</u> been assessed.

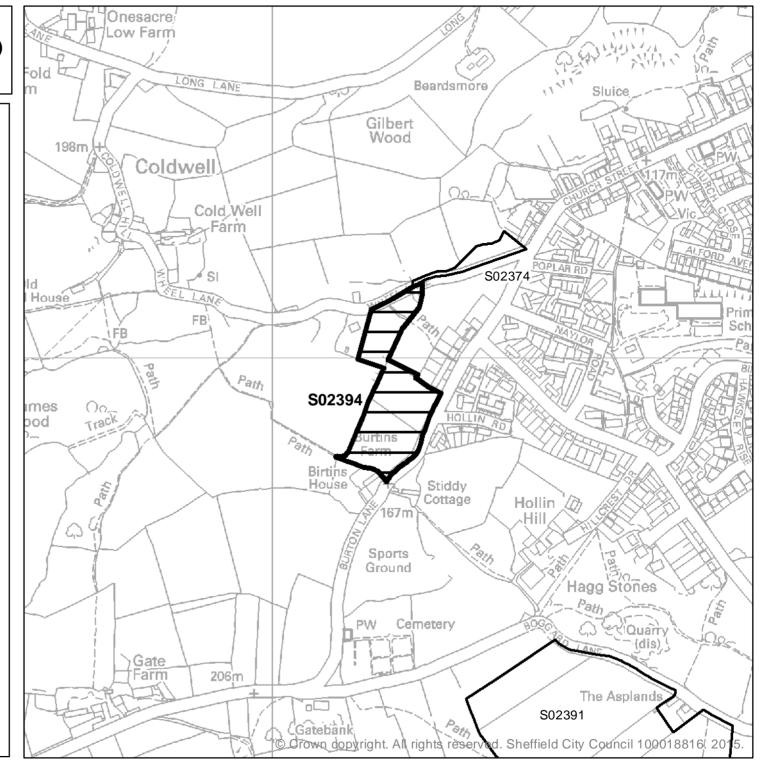
The SHLAA does <u>not</u> allocate land for housing development and does <u>not</u> make policy decisions on which sites should be developed.

Ward: Stocksbridge and Upper Don Site Reference: S02394 Address: Land Adjacent To Briarwood, Wheel Lane, Oughtibridge, Sheffield, S35 0HU Gross Area: 1.55ha

Planning Authority Boundary

Scale: 1:5,000





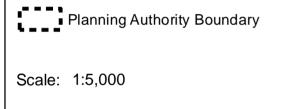


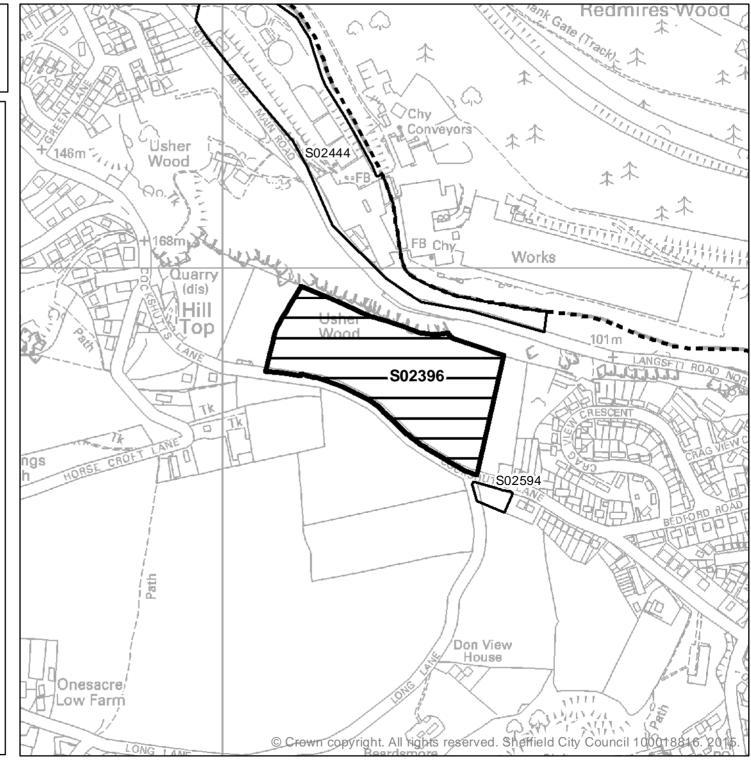
Site Suggested to the Council in the Green Belt

The suitability of sites in the Green Belt has <u>not</u> been assessed.

The SHLAA does <u>not</u> allocate land for housing development and does <u>not</u> make policy decisions on which sites should be developed.

Ward: Stocksbridge and Upper Don Site Reference: S02396 Address: Land at Cockshutts Lane, Sheffield, S35 0FX Gross Area: 3.72ha







Site Suggested to the Council in the Green Belt

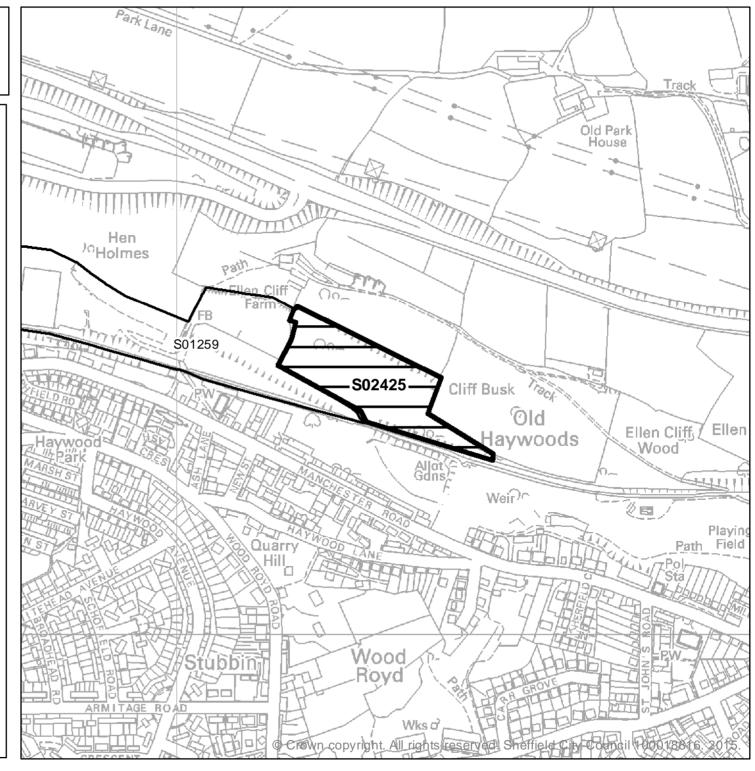
The suitability of sites in the Green Belt has <u>not</u> been assessed.

The SHLAA does <u>not</u> allocate land for housing development and does <u>not</u> make policy decisions on which sites should be developed.

Ward: Stocksbridge and Upper Don Site Reference: S02425 Address: Land East of Former Steelworks, Stocksbridge, S36 2TB Gross Area: 2.01ha

Planning Authority Boundary

Scale: 1:5,000



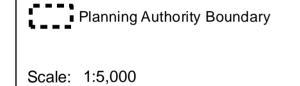


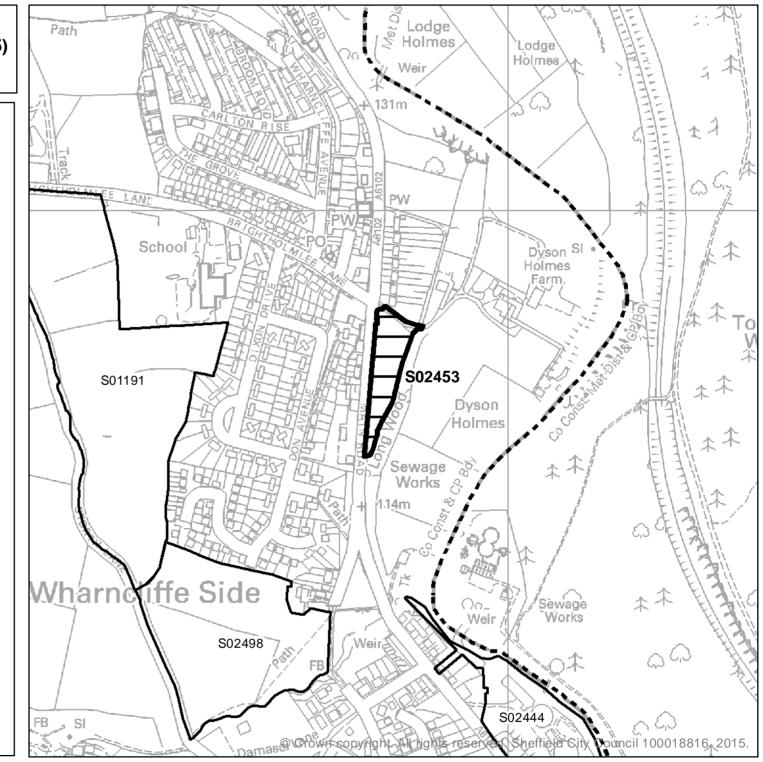
Site Suggested to the Council in the Green Belt

The suitability of sites in the Green Belt has <u>not</u> been assessed.

The SHLAA does <u>not</u> allocate land for housing development and does <u>not</u> make policy decisions on which sites should be developed.

Ward: Stocksbridge and Upper Don Site Reference: S02453 Address: Land east of main road, S35 Gross Area: 0.61ha







Site Suggested to the Council in the Green Belt

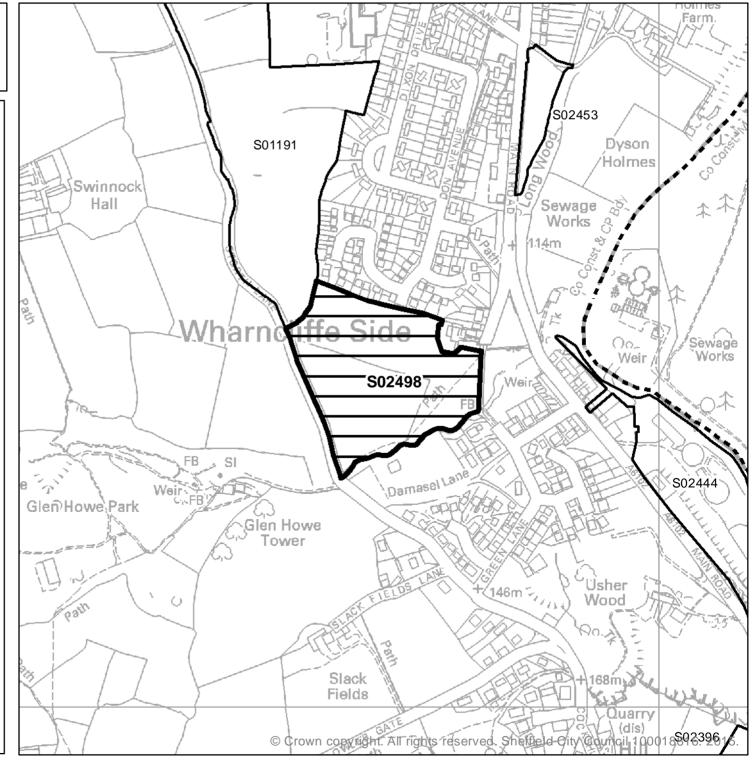
The suitability of sites in the Green Belt has <u>not</u> been assessed.

The SHLAA does <u>not</u> allocate land for housing development and does <u>not</u> make policy decisions on which sites should be developed.

Ward: Stocksbridge and Upper Don Site Reference: S02498 Address: Land north of Damasel Lane, Wharncliffe Side, Sheffield S35 Gross Area: 3.95ha

Planning Authority Boundary

Scale: 1:5,000





Site Suggested to the Council in the Green Belt

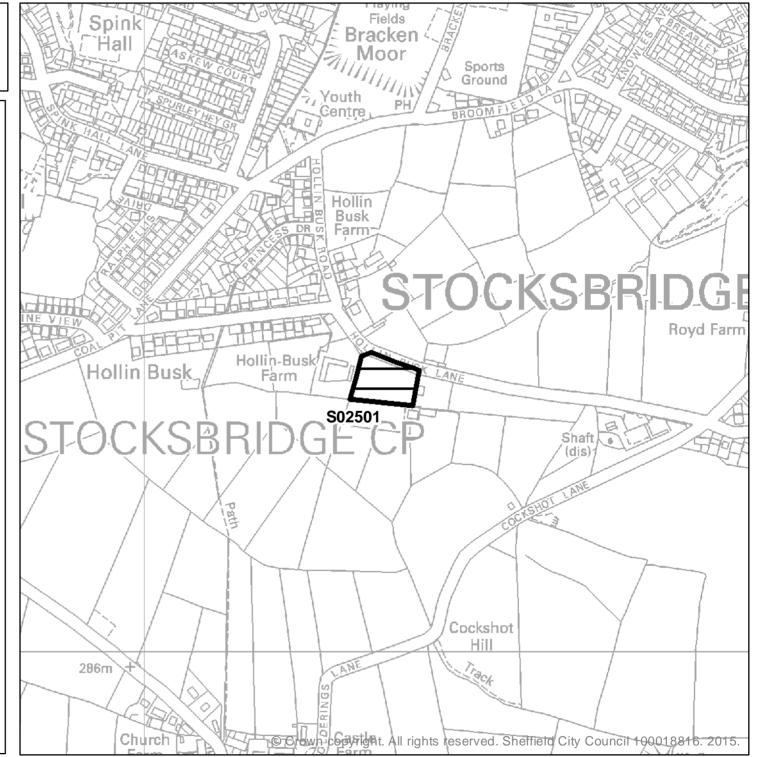
The suitability of sites in the Green Belt has <u>not</u> been assessed.

The SHLAA does <u>not</u> allocate land for housing development and does <u>not</u> make policy decisions on which sites should be developed.

Ward: Stocksbridge and Upper Don Site Reference: S02501 Address: Land to west of Hollin Bust Farm, Hollin Busk Lane, Stocksbridge, S36 Gross Area: 0.46ha

Planning Authority Boundary

Scale: 1:5,000





Site Suggested to the Council in the Green Belt

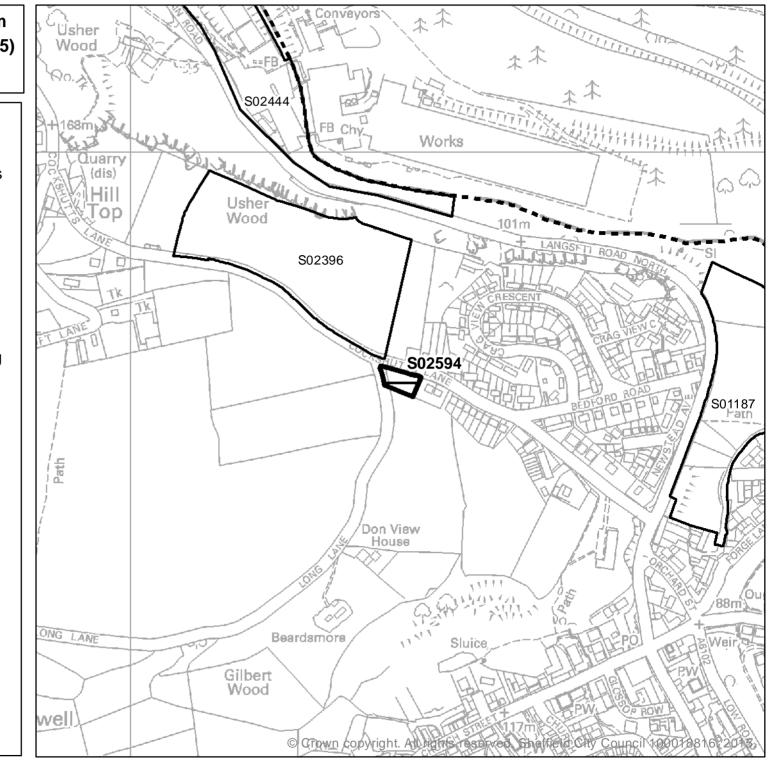
The suitability of sites in the Green Belt has <u>not</u> been assessed.

The SHLAA does <u>not</u> allocate land for housing development and does <u>not</u> make policy decisions on which sites should be developed.

Ward: Stocksbridge and Upper Don Site Reference: S02594 Address: Land between junction with Long Lane and Cockshutts Lane, Sheffield, S35 0FX Gross Area: 0.12ha

Planning Authority Boundary

Scale: 1:5,000





Site Suggested to the Council in the Green Belt

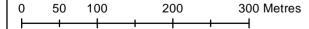
The suitability of sites in the Green Belt has <u>not</u> been assessed.

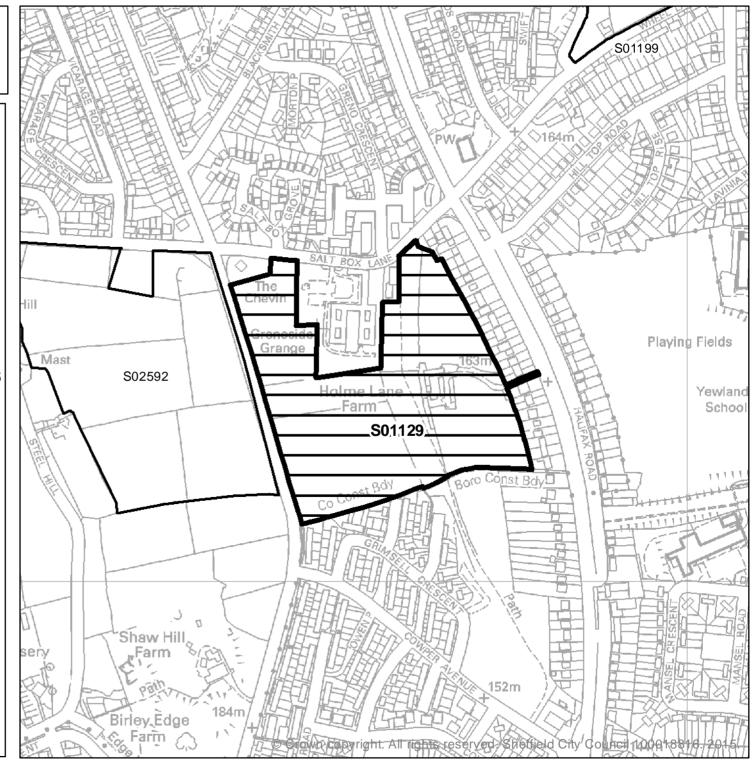
The SHLAA does <u>not</u> allocate land for housing development and does <u>not</u> make policy decisions on which sites should be developed.

Ward: West Ecclesfield Site Reference: S01129 Address: Holme Lane Farm, off Salt Box Lane/ Fox Hill Road, Grenoside, Sheffield, S6 1HF Gross Area: 7.95ha

Planning Authority Boundary

Scale: 1:5,000







Site Suggested to the Council in the Green Belt

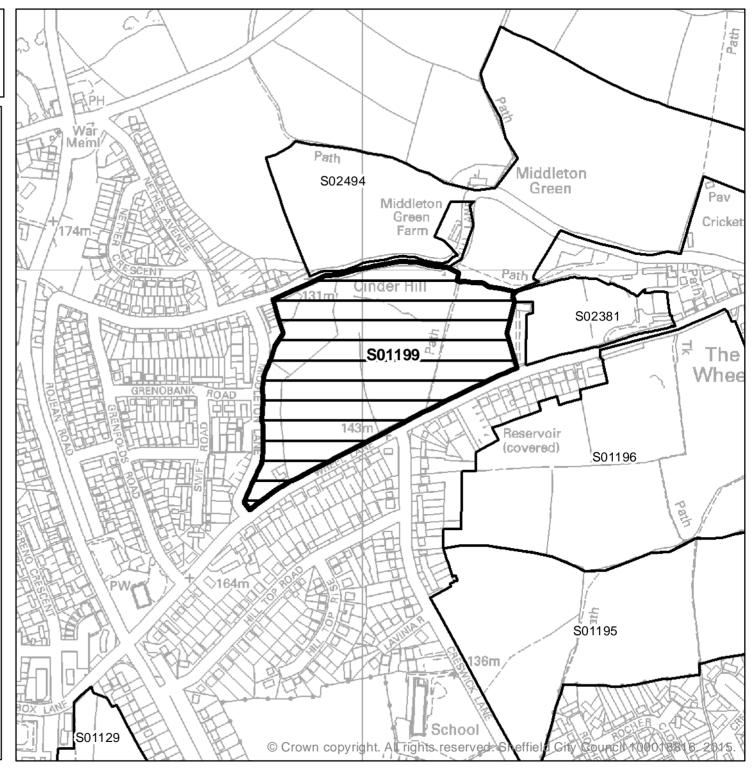
The suitability of sites in the Green Belt has <u>not</u> been assessed.

The SHLAA does <u>not</u> allocate land for housing development and does <u>not</u> make policy decisions on which sites should be developed.

Ward: West Ecclesfield Site Reference: S01199 Address: Land to the north of Wheel Lane, Grenoside, Sheffield, S35 8RN Gross Area: 6.65ha



Scale: 1:5,000





Site Suggested to the Council in the Green Belt

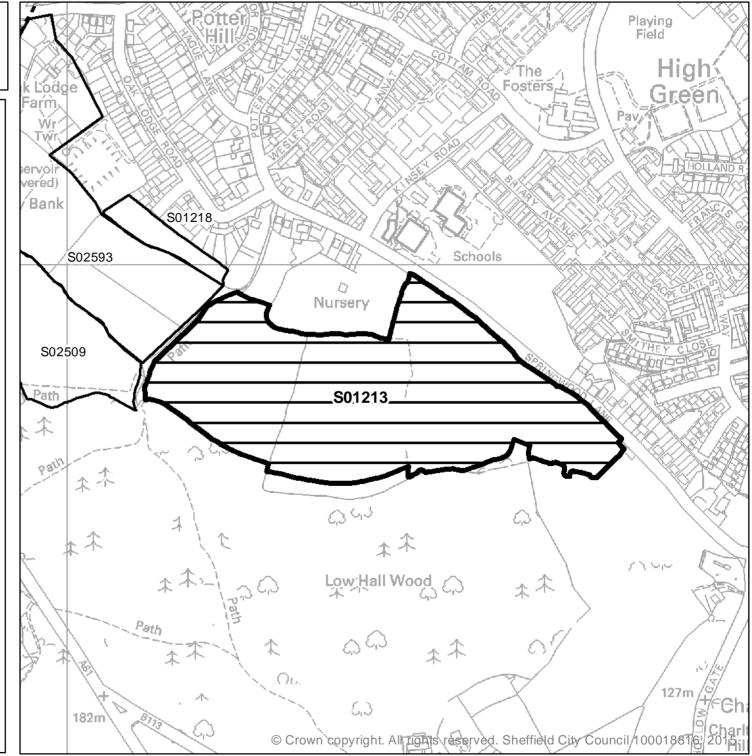
The suitability of sites in the Green Belt has <u>not</u> been assessed.

The SHLAA does <u>not</u> allocate land for housing development and does <u>not</u> make policy decisions on which sites should be developed.

Ward: West Ecclesfield Site Reference: S01213 Address: Land to the south of Springwood Lane, High Green, Sheffield S35 4JQ Gross Area: 10.24ha

Planning Authority Boundary

Scale: 1:5,000





Site Suggested to the Council in the Green Belt

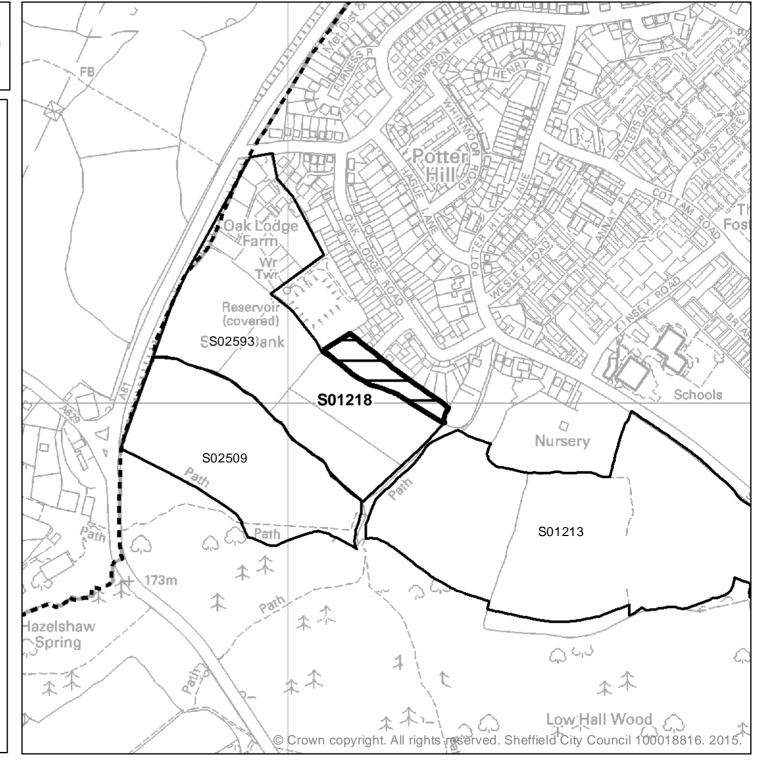
The suitability of sites in the Green Belt has <u>not</u> been assessed.

The SHLAA does <u>not</u> allocate land for housing development and does <u>not</u> make policy decisions on which sites should be developed.

Ward: West Ecclesfield Site Reference: S01218 Address: Land off Oak Lodge Road, High Green, Sheffield, S35 4QB Gross Area: 0.54ha

Planning Authority Boundary

Scale: 1:5,000





Site Suggested to the Council in the Green Belt

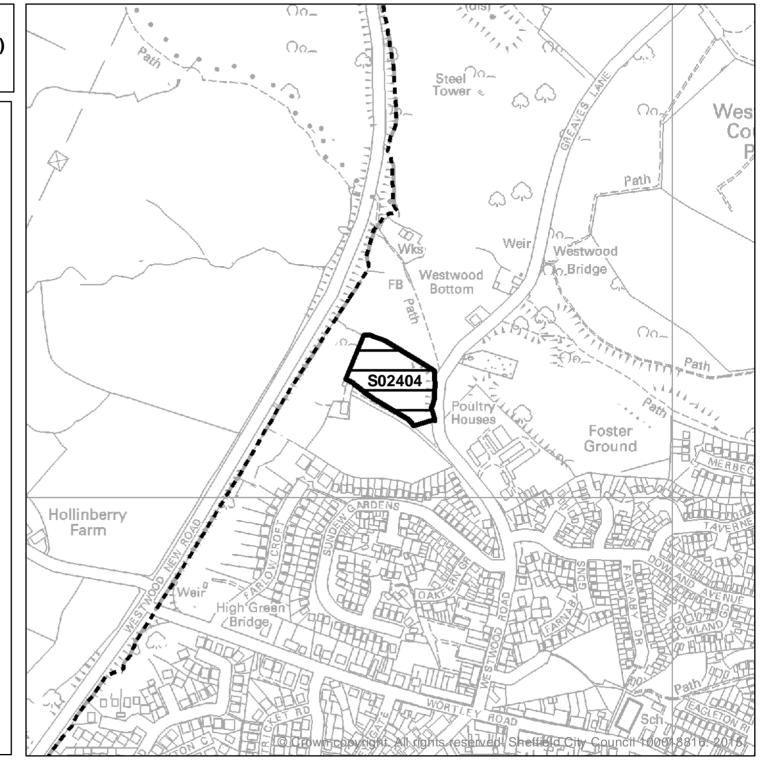
The suitability of sites in the Green Belt has <u>not</u> been assessed.

The SHLAA does <u>not</u> allocate land for housing development and does <u>not</u> make policy decisions on which sites should be developed.

Ward: West Ecclesfield Site Reference: S02404 Address: Land to west of Greaves Lane, High Green, Sheffield, S35 4GR Gross Area: 0.85ha

Planning Authority Boundary

Scale: 1:5,000






Site Suggested to the Council in the Green Belt

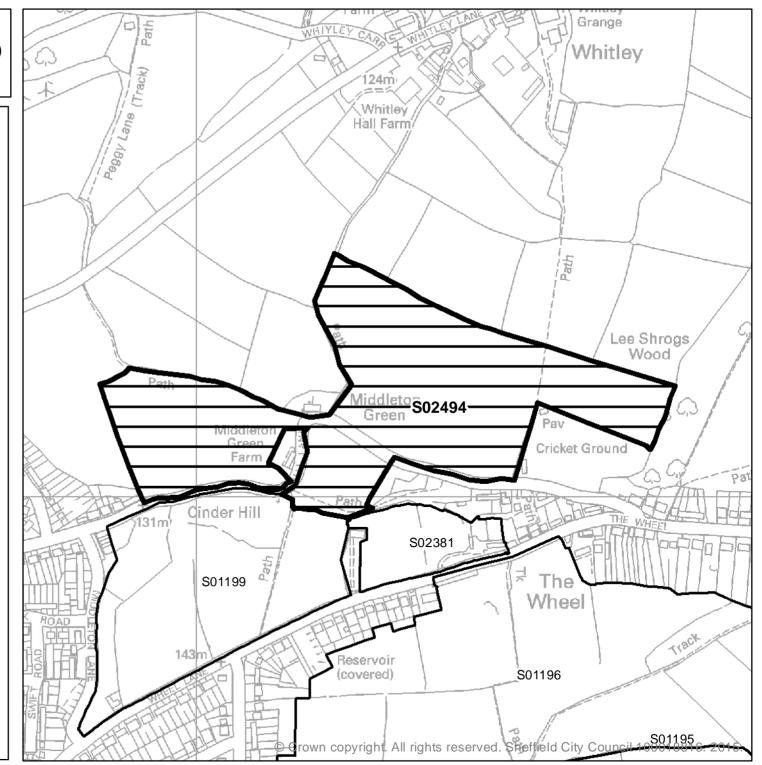
The suitability of sites in the Green Belt has <u>not</u> been assessed.

The SHLAA does <u>not</u> allocate land for housing development and does <u>not</u> make policy decisions on which sites should be developed.

Ward: West Ecclesfield Site Reference: S02494 Address: land North Cinder Hill Lane, Sheffield, S35 Gross Area: 11.38ha



Scale: 1:5,000





Site Suggested to the Council in the Green Belt

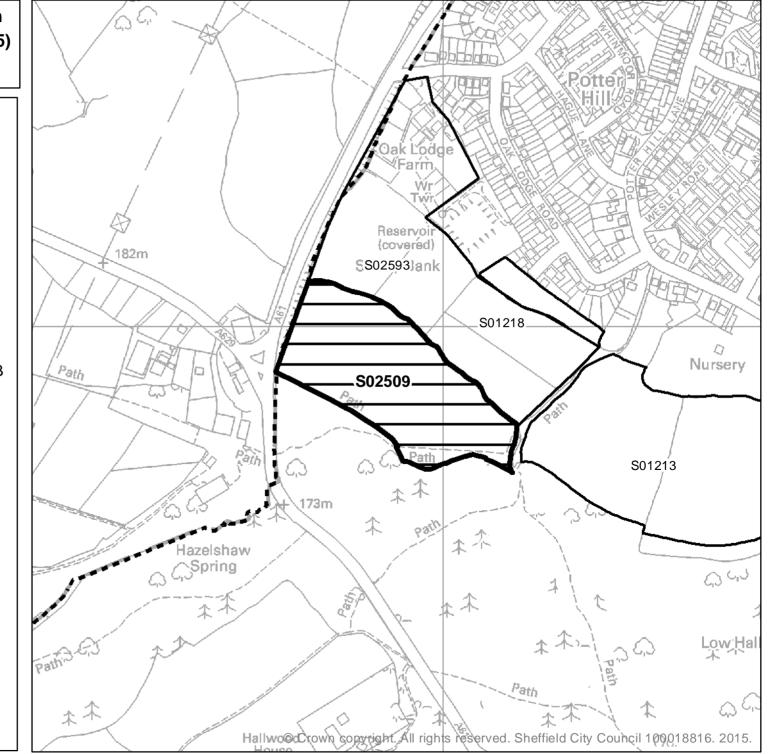
The suitability of sites in the Green Belt has <u>not</u> been assessed.

The SHLAA does <u>not</u> allocate land for housing development and does <u>not</u> make policy decisions on which sites should be developed.

Ward: West Ecclesfield Site Reference: S02509 Address: Field Opposite Crown Filling Station, Potter Hill Lane, Sheffield, S35 4QB Gross Area: 4.13ha

Planning Authority Boundary

Scale: 1:5,000





Site Suggested to the Council in the Green Belt

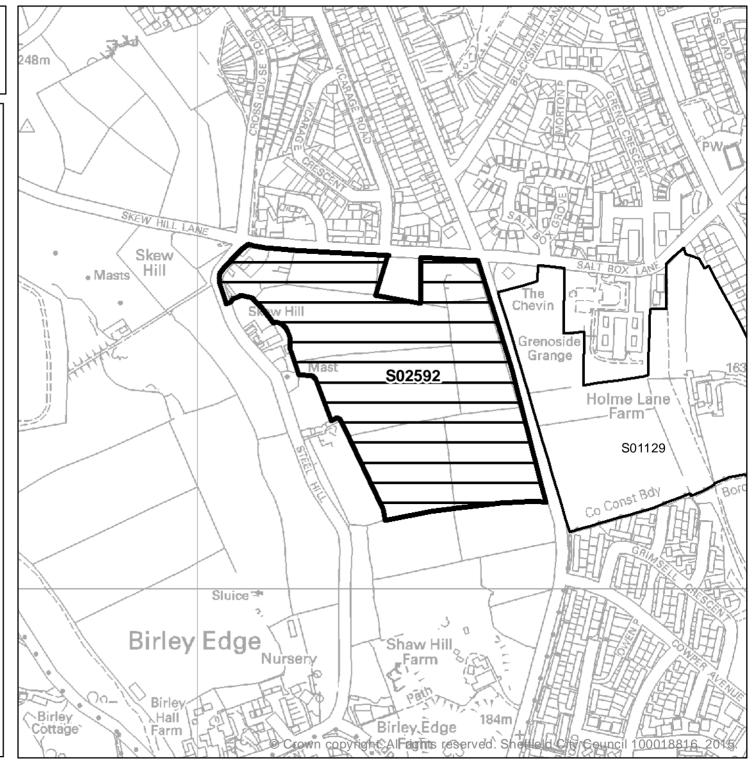
The suitability of sites in the Green Belt has <u>not</u> been assessed.

The SHLAA does <u>not</u> allocate land for housing development and does <u>not</u> make policy decisions on which sites should be developed.

Ward: West Ecclesfield Site Reference: S02592 Address: Land Fronting Skew Hill Lane and Fox Hill Road, Grenoside, Sheffield, S35 8QW Gross Area: 8.89ha

Planning Authority Boundary

Scale: 1:5,000





Site Suggested to the Council in the Green Belt

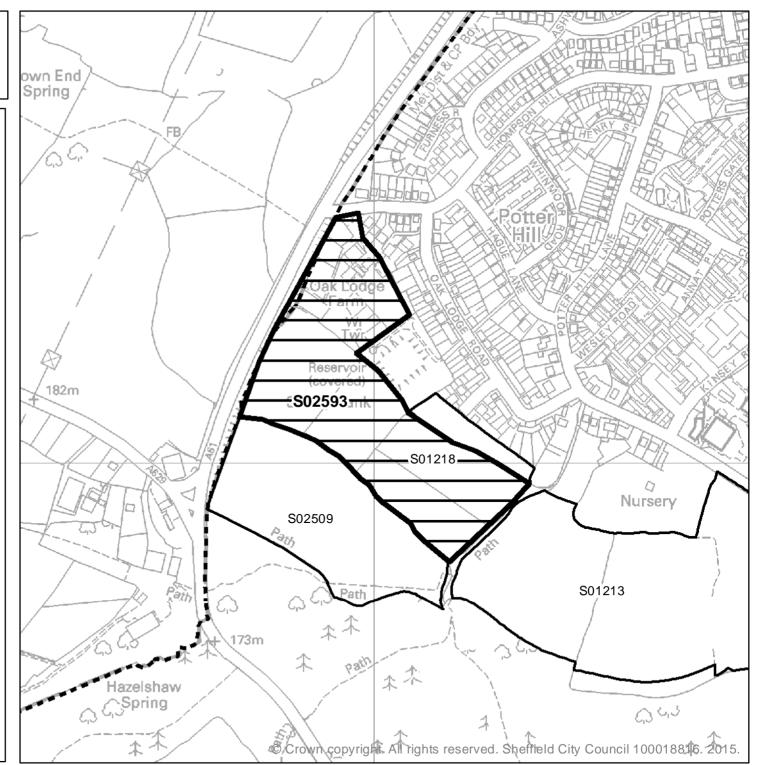
The suitability of sites in the Green Belt has <u>not</u> been assessed.

The SHLAA does <u>not</u> allocate land for housing development and does <u>not</u> make policy decisions on which sites should be developed.

Ward: West Ecclesfield Site Reference: S02593 Address: Oak Lodge Farm, Thompson Hill, High Green, Sheffield, S35 4JT Gross Area: 6.4ha

Planning Authority Boundary

Scale: 1:5,000





Site Suggested to the Council in the Green Belt

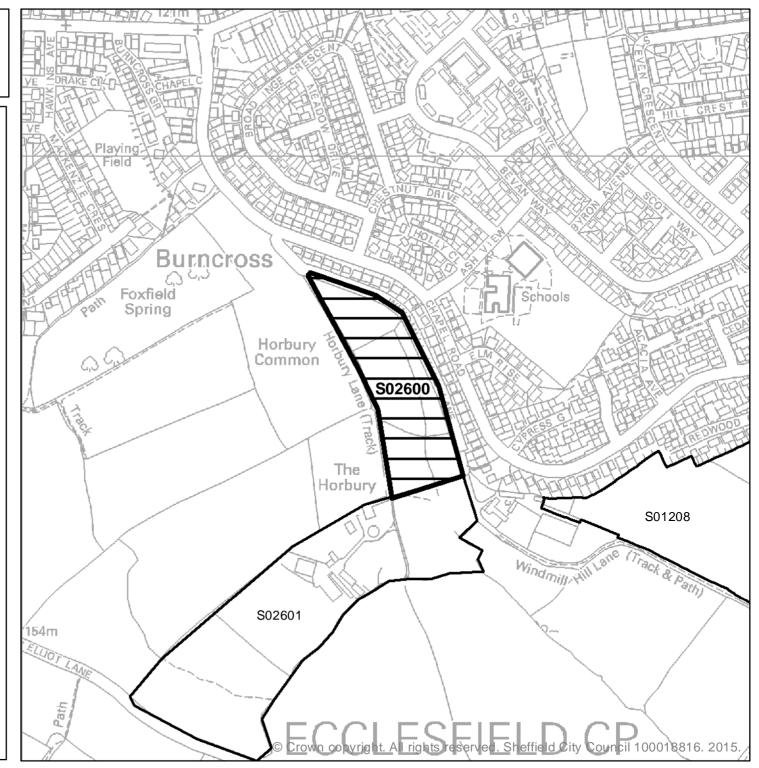
The suitability of sites in the Green Belt has <u>not</u> been assessed.

The SHLAA does <u>not</u> allocate land for housing development and does <u>not</u> make policy decisions on which sites should be developed.

Ward: West Ecclesfield Site Reference: S02600 Address: Land to East of Horbury Lane, Sheffield, S35 1UB Gross Area: 2.5ha

Planning Authority Boundary

Scale: 1:5,000





Site Suggested to the Council in the Green Belt

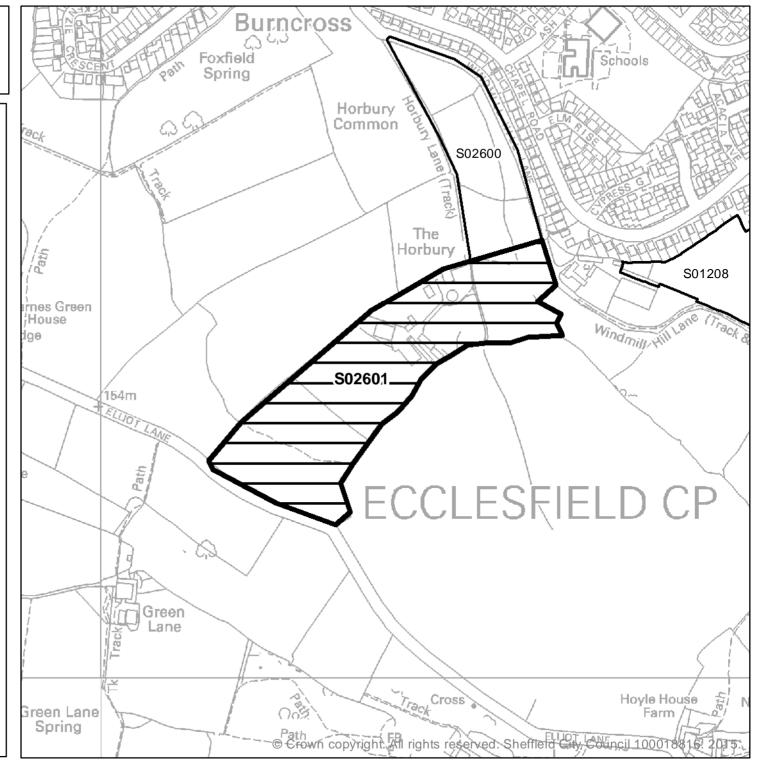
The suitability of sites in the Green Belt has <u>not</u> been assessed.

The SHLAA does <u>not</u> allocate land for housing development and does <u>not</u> make policy decisions on which sites should be developed.

Ward: West Ecclesfield Site Reference: S02601 Address: Land to South of Horbury Lane, Sheffield S35 1UB Gross Area: 6.23ha

Planning Authority Boundary

Scale: 1:5,000





Site Suggested to the Council in the Green Belt

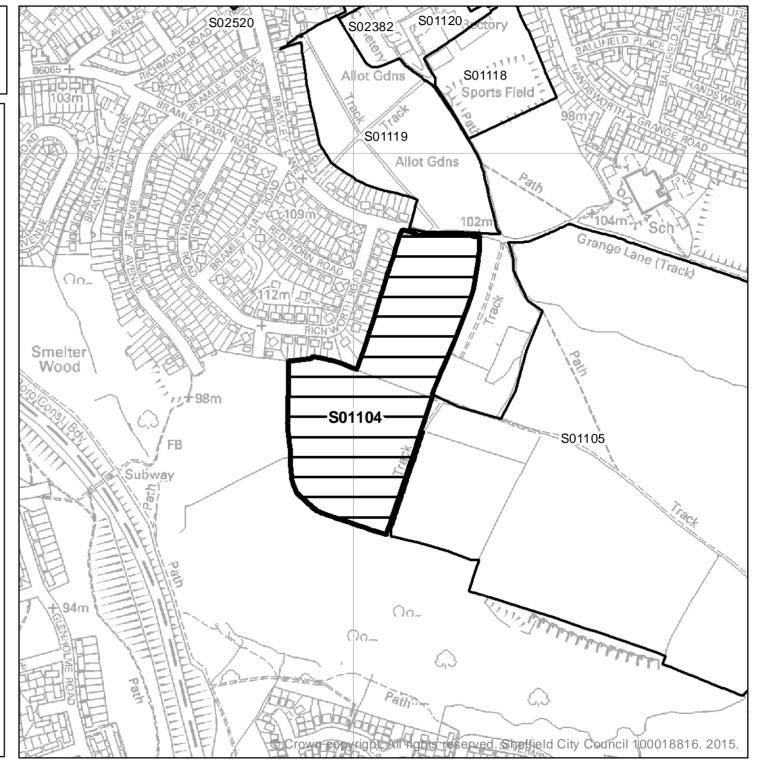
The suitability of sites in the Green Belt has <u>not</u> been assessed.

The SHLAA does <u>not</u> allocate land for housing development and does <u>not</u> make policy decisions on which sites should be developed.

Ward: Woodhouse Site Reference: S01104 Address: Land to the east of Bramley Lane/ Ritchworth Road, Handsworth, Sheffield, S13 Gross Area: 5.42ha

Planning Authority Boundary

Scale: 1:5,000





Site Suggested to the Council in the Green Belt

The suitability of sites in the Green Belt has <u>not</u> been assessed.

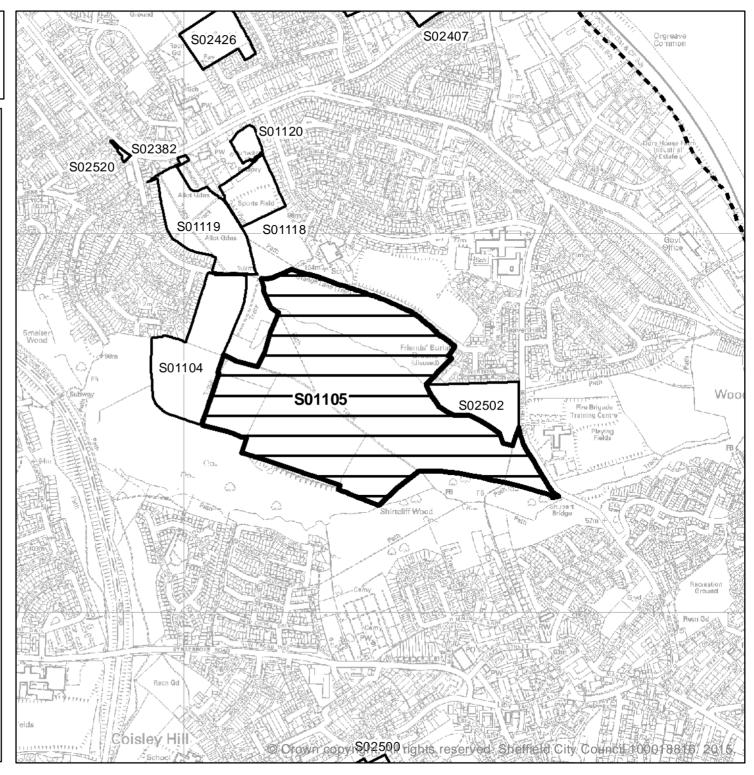
The SHLAA does <u>not</u> allocate land for housing development and does <u>not</u> make policy decisions on which sites should be developed.

Ward: Woodhouse Site Reference: S01105 Address: Land to west of Beaver Hill Road/ Beaver Avenue, Handsworth, Sheffield, S13 Gross Area: 29.42ha

Planning Authority Boundary

Scale: 1:10,000

0 100 200 400 600 Metres





Site Suggested to the Council in the **Green Belt**

The suitability of sites in the Green Belt has not been assessed.

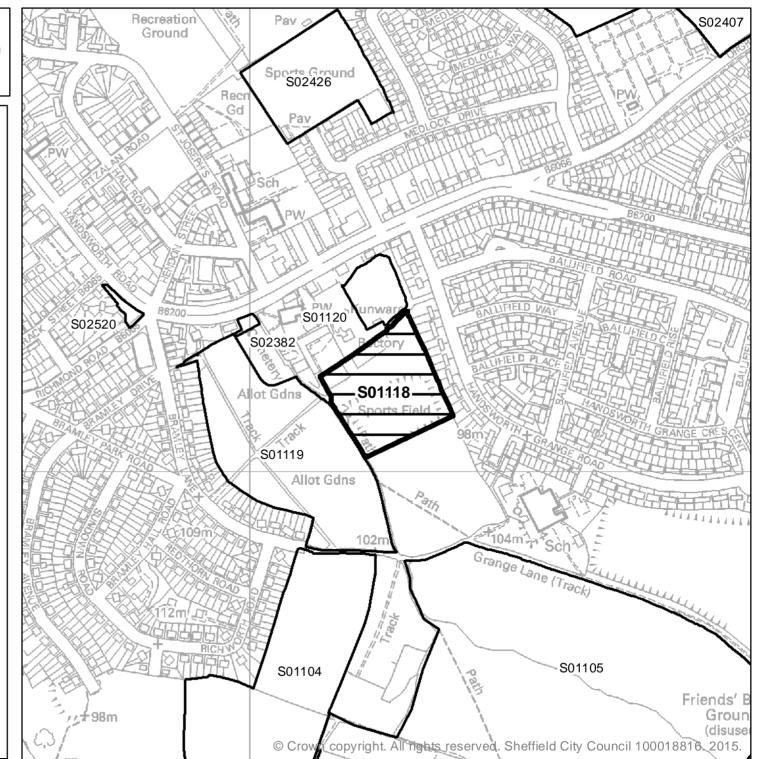
The SHLAA does not allocate land for housing development and does not make policy decisions on which sites should be developed.

Ward: Woodhouse Site Reference: S01118 Address: Sports Field behind Handsworth Grange Road, Handsworth, Sheffield, S13 9B7 Gross Area: 1.81ha

Planning Authority Boundary

Scale: 1:5,000

200 100 300 Metres 50





Site Suggested to the Council in the Green Belt

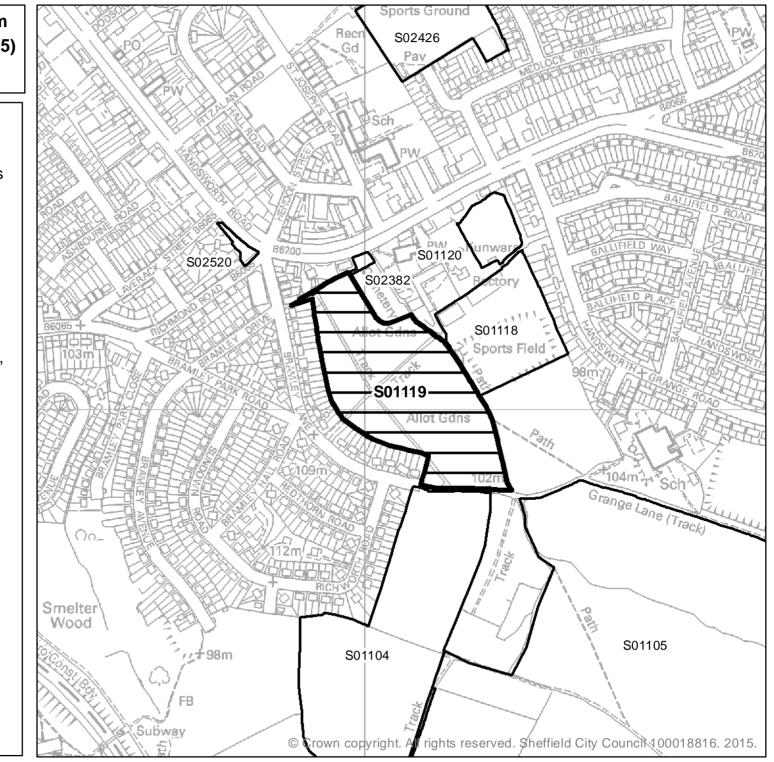
The suitability of sites in the Green Belt has <u>not</u> been assessed.

The SHLAA does <u>not</u> allocate land for housing development and does <u>not</u> make policy decisions on which sites should be developed.

Ward: Woodhouse Site Reference: S01119 Address: Allotments off Handsworth Road, Handsworth, Sheffield, S13 9BZ Gross Area: 3.95ha

Planning Authority Boundary

Scale: 1:5,000





Site Suggested to the Council in the Green Belt

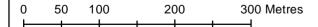
The suitability of sites in the Green Belt has <u>not</u> been assessed.

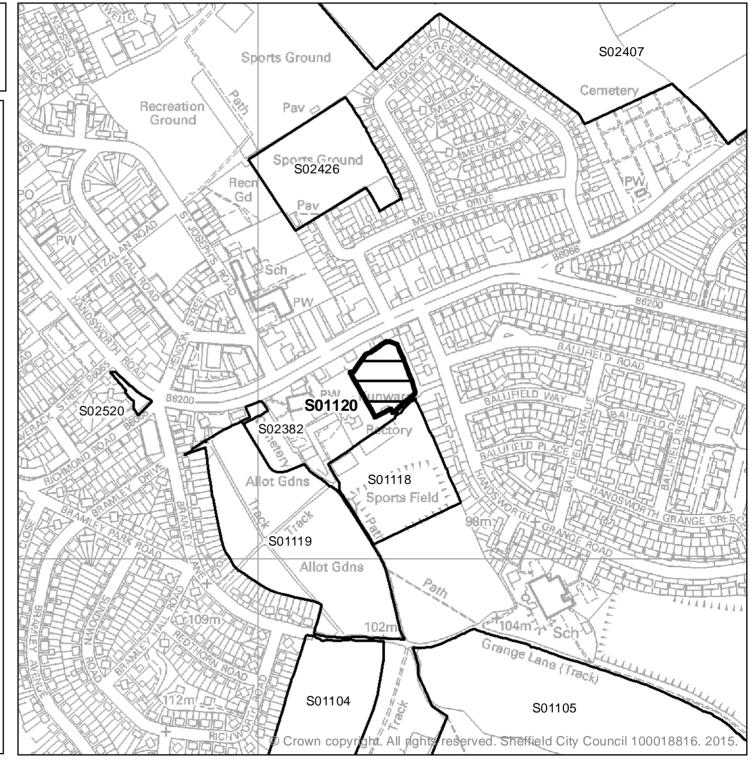
The SHLAA does <u>not</u> allocate land for housing development and does <u>not</u> make policy decisions on which sites should be developed.

Ward: Woodhouse Site Reference: S01120 Address: Orchard Field behind Handsworth Grange Road, Handsworth, Sheffield, S13 Gross Area: 0.52ha

Planning Authority Boundary

Scale: 1:5,000







Site Suggested to the Council in the Green Belt

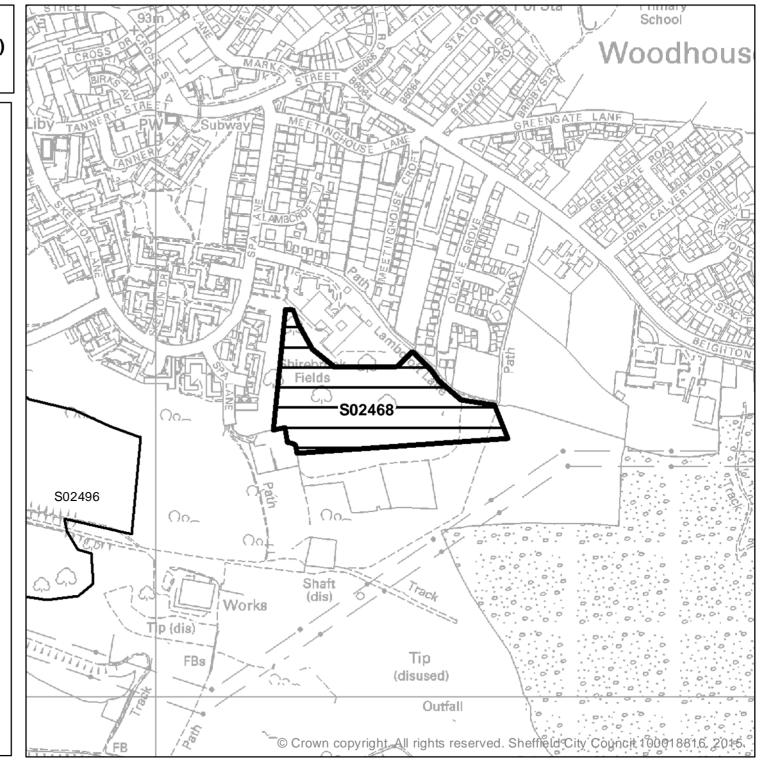
The suitability of sites in the Green Belt has <u>not</u> been assessed.

The SHLAA does <u>not</u> allocate land for housing development and does <u>not</u> make policy decisions on which sites should be developed.

Ward: Woodhouse Site Reference: S02468 Address: Shirebrook Fields, Spa Lane, Sheffield, S13 Gross Area: 3.02ha

Planning Authority Boundary

Scale: 1:5,000





Site Suggested to the Council in the Green Belt

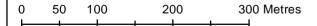
The suitability of sites in the Green Belt has <u>not</u> been assessed.

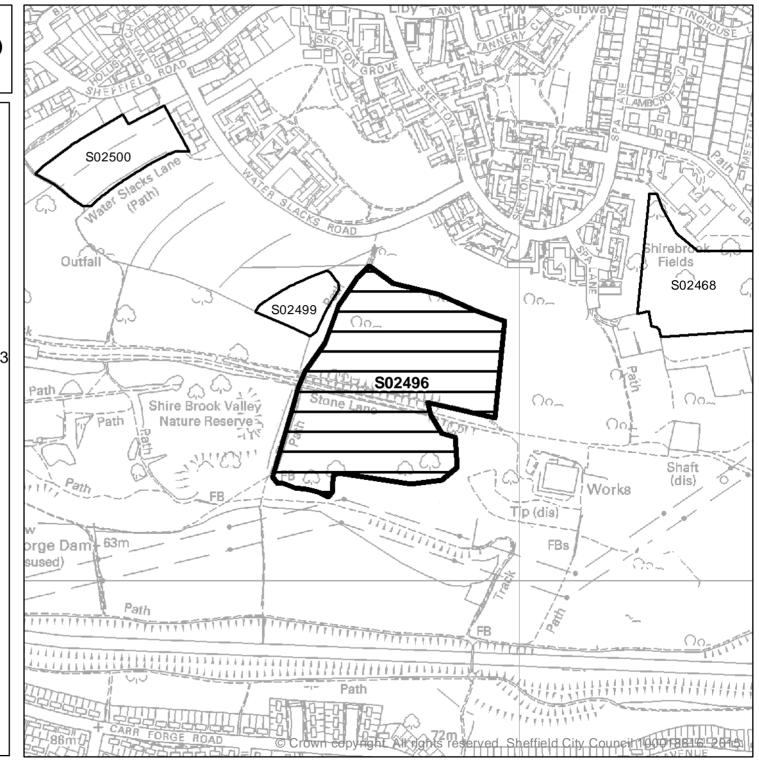
The SHLAA does <u>not</u> allocate land for housing development and does <u>not</u> make policy decisions on which sites should be developed.

Ward: Woodhouse Site Reference: S02496 Address: Land off Stone Lane, Sheffield, S13 Gross Area: 5.84ha

Planning Authority Boundary

Scale: 1:5,000







Site Suggested to the Council in the Green Belt

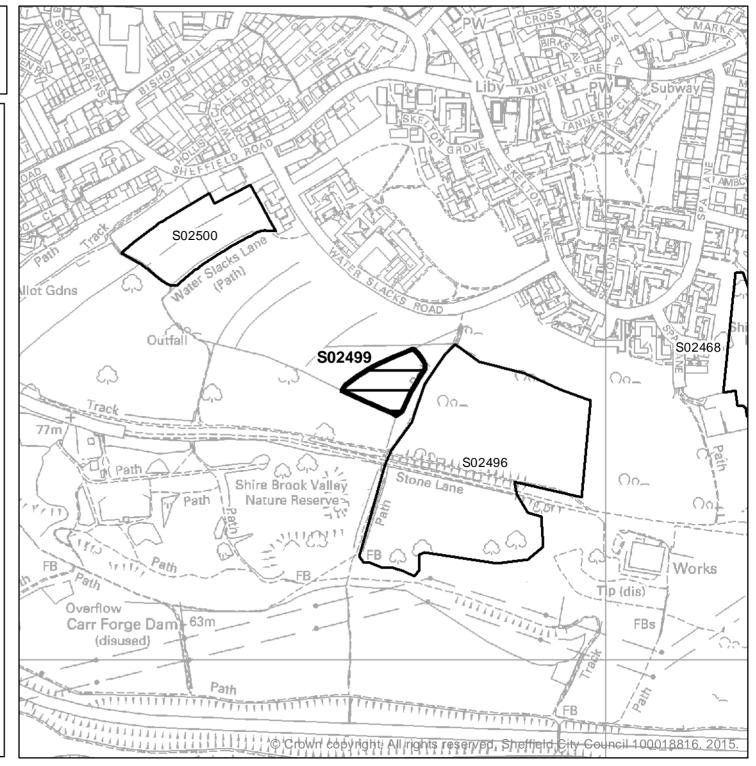
The suitability of sites in the Green Belt has <u>not</u> been assessed.

The SHLAA does <u>not</u> allocate land for housing development and does <u>not</u> make policy decisions on which sites should be developed.

Ward: Woodhouse Site Reference: S02499 Address: Site to south of Water Slacks Road, Sheffield, S13 Gross Area: 0.51ha

Planning Authority Boundary

Scale: 1:5,000



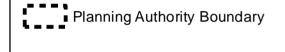


Site Suggested to the Council in the Green Belt

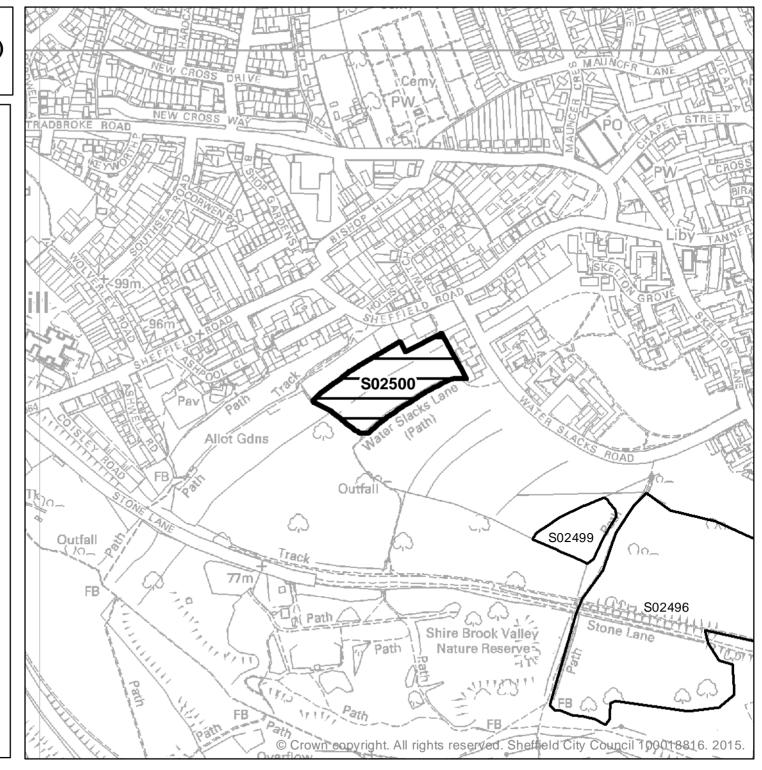
The suitability of sites in the Green Belt has <u>not</u> been assessed.

The SHLAA does <u>not</u> allocate land for housing development and does <u>not</u> make policy decisions on which sites should be developed.

Ward: Woodhouse Site Reference: S02500 Address: Land to north of Water Slacks Lane, Sheffield, S13 Gross Area: 1.25ha



Scale: 1:5,000





Site Suggested to the Council in the Green Belt

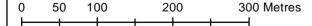
The suitability of sites in the Green Belt has <u>not</u> been assessed.

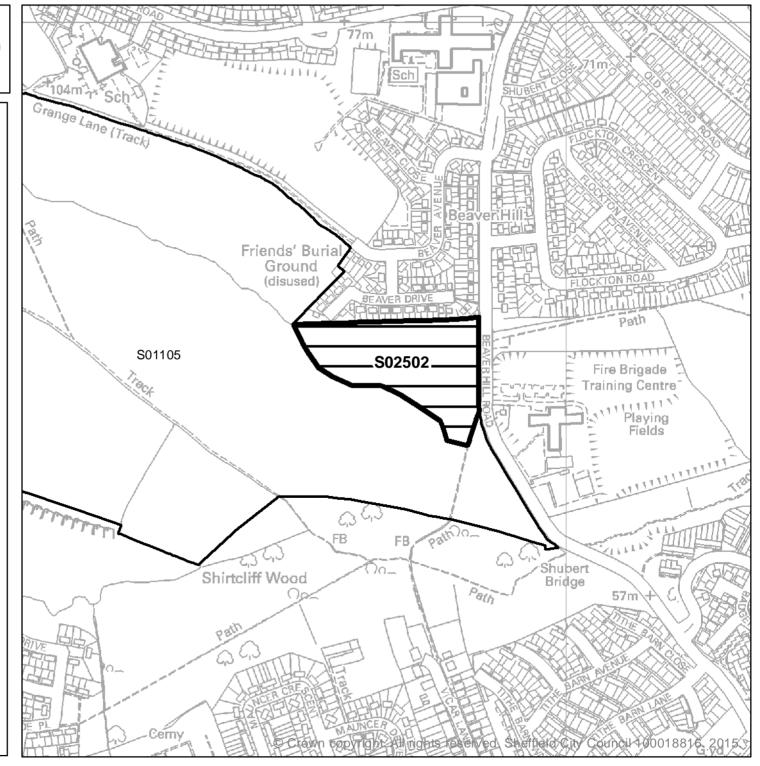
The SHLAA does <u>not</u> allocate land for housing development and does <u>not</u> make policy decisions on which sites should be developed.

Ward: Woodhouse Site Reference: S02502 Address: land to west of Beaver Hill Road, Sheffield, S13 Gross Area: 2.37ha



Scale: 1:5,000





Mix of Green Belt and existing urban area site suggestions

Where respondents to the 'Call for Sites' suggested sites in which the boundary is within both the Green Belt and existing urban area, the Green Belt part of the site has been deducted from the developable area and will be assessed as part of the Green Belt Review (see *Green Belt site suggestions* section).

The remaining part of the site within the existing urban area has been assessed for suitability (see *Existing urban area site suggestions* section in *Appendix 7 – Part 2*). If the remaining developable area in the existing urban area is insignificant in size, the site has not been assessed for development potential.

Table 3 provides information on the mix of Green Belt and existing urban area sites suggested to the Council. The gross site area has been provided, but no assessment of potential development capacity has been made on the Green Belt part. The net sites area, the planning status and estimated number of dwellings refers only to the part of the site in the existing urban area that is suitable for development (e.g. removes areas of the site within excluded, environmentally sensitive or constrained areas).

Table 3: Mix of Green Belt and Existing Urban Area Sites suggested to the Council

Note: The City Council does not consider that the Green Belt part of the site to be part of the current potential supply. Location maps for these sites are included.

Excluded/ Constrained Category – for definitions see paragraph 2.22 to 2.23 of SHLAA methodology *Planning Status* – refers only to the part of the site within the existing urban area. For definitions see Table 4. *Estimated Number of Dwellings* - refers only to the part of the site within the existing urban area that is suitable *Suitability, Availability, Achievability* – for definitions see pages 17, 20 and 22 of SHLAA methodology

Ward	SHLAA Site Reference	Site Address	Gross Site Area (ha)	Within Excluded/ Constrained Area?	Excluded/ Constrained Category	Net Site Area (ha) Existing Urban Area Only	Planning Status	Suitability	Availability	Achievability	Estimated Number of Dwellings	Greenfield or Brownfield
Beighton	S02366	Land adjacent to Woodhouse Lane, Beighton, Sheffield, S20 1AE	11.41	In part	LNS, Open Space, Flood zone	0.29	Identified opportunity site	Yes but with policy constraints	Available	Possible	8	Greenfield/ Brownfield
Darnall	S02426	Land off Medlock Close , Handsworth, S13 9BA	1.84	In part	Outdoor Sport	0.12	Identified opportunity site	Yes	Available now	Possible	5	Greenfield
Darnall	S02452	Land at Former Sheffield Airport north of Sheffield Parkway, S9 1XZ	18.56	In part	Open Space	5.80	Long term option	No	Available now	Not achievable	174	Greenfield/ Brownfield
Fulwood	S01087	Land to the south of Woofindin Road, Fulwood, Sheffield S10	2.83	No		0.17	Identified opportunity site	Yes	Available now	Possible	5	Greenfield/ Brownfield

Ward	SHLAA Site Reference	Site Address	Gross Site Area (ha)	Within Excluded/ Constrained Area?	Excluded/ Constrained Category	Net Site Area (ha) Existing Urban Area Only	Planning Status	Suitability	Availability	Achievability	Estimated Number of Dwellings	Greenfield or Brownfield
Fulwood	S02401	Fulwood House, Old Fulwood Road, S10 3TH	2.49	In part	Local Nature Site	1.98	Identified opportunity site	Yes	Available after year 6	Highly likely	69	Greenfield/ Brownfield
Stannington	S00036	22 Stannington Road, Malin Bridge Sports and Social Club and land to the side and rear, Sheffield S6 5FL	4.81	In part	Local Nature Site, Outdoor Sport	0.75	Identified opportunity site	Yes but with policy constraints	Available	Possible	30	Greenfield/ Brownfield
Stocksbridge & Upper Don	S02444	Oughtibridge Mill, Main Road, Oughtibridge, Sheffield, S35 0DN	4.38	In part	Local Nature Site, Flood zone	3.40	Long term option	No	Available now	Not achievable	119	Greenfield/ Brownfield
West Ecclesfield	S02381	348 The Wheel, Sheffield, S35 9ZB	1.53	In part	Local Nature Site	0.18	Identified opportunity site	Yes	Available now	Possible	5	Greenfield/ Brownfield
Woodhouse	S02088	Woodhouse East, Junction Road, Woodhouse, Sheffield S13	6.36	In part	Local Nature Reserve, Local Nature Site	0.70	Long term option	Suitable within plan period	Available after year 6	Not achievable	21	Greenfield



Site Suggested to the Council in a Mix of Green Belt and Existing Urban Area

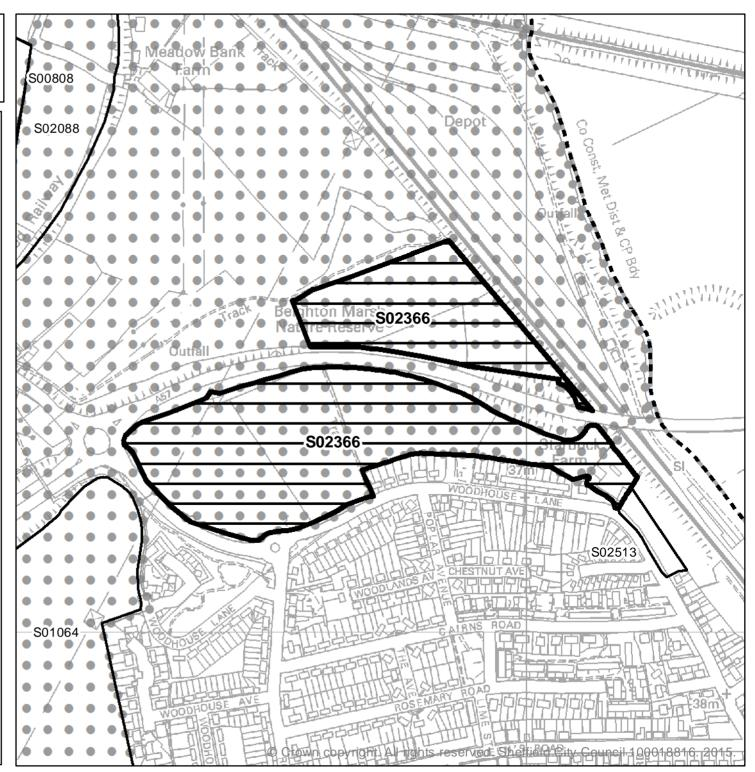
The suitability of sites in the Green Belt has <u>not</u> been assessed.

The SHLAA does <u>not</u> allocate land for housing development and does <u>not</u> make policy decisions on which sites should be developed.

Ward: Beighton Site Reference: S02366 Address: Land adjacent to Woodhouse Lane, Beighton, Sheffield, S20 1AE Gross Area: 11.41ha



Scale: 1:5,000





Site Suggested to the Council in a Mix of Green Belt and Existing Urban Area

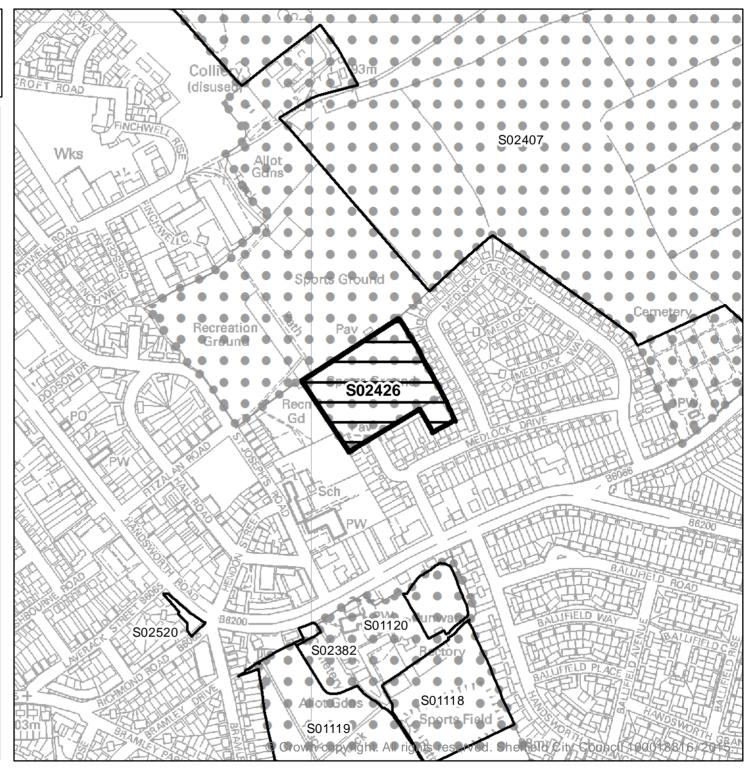
The suitability of sites in the Green Belt has <u>not</u> been assessed.

The SHLAA does <u>not</u> allocate land for housing development and does <u>not</u> make policy decisions on which sites should be developed.

Ward: Darnall Site Reference: S02426 Address: Land off Medlock Close , Handsworth, S13 9BA Gross Area: 1.84ha



Scale: 1:5,000





Site Suggested to the Council in a Mix of Green Belt and Existing Urban Area

The suitability of sites in the Green Belt has <u>not</u> been assessed.

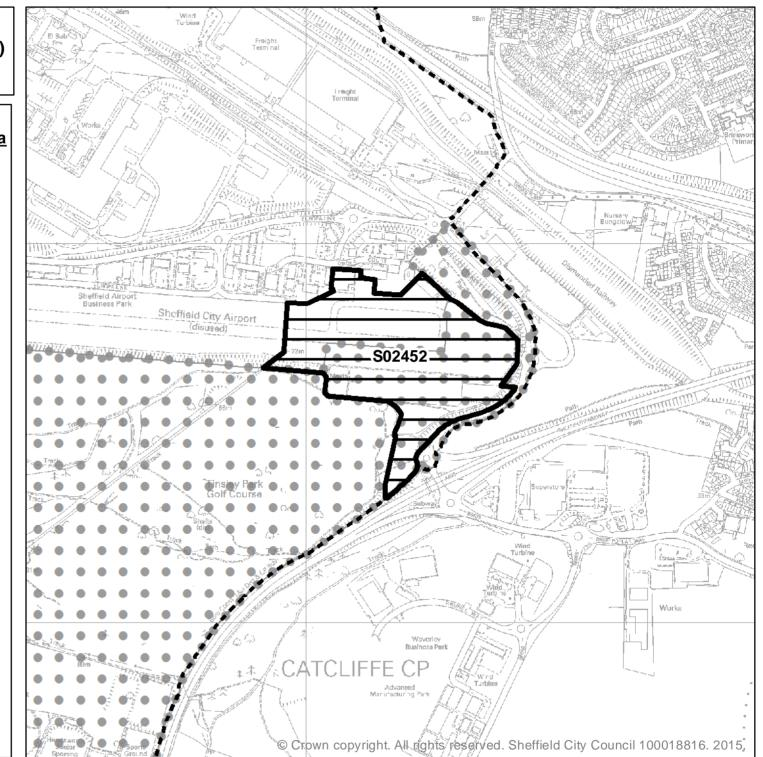
The SHLAA does <u>not</u> allocate land for housing development and does <u>not</u> make policy decisions on which sites should be developed.

Ward: Darnall Site Reference: S02452 Address: Land at Former Sheffield Airport north of Sheffield Parkway, S9 1XZ Gross Area: 18.56ha



Scale: 1:10,000

0 100 200 400 600 Metres





Site Suggested to the Council in a Mix of Green Belt and Existing Urban Area

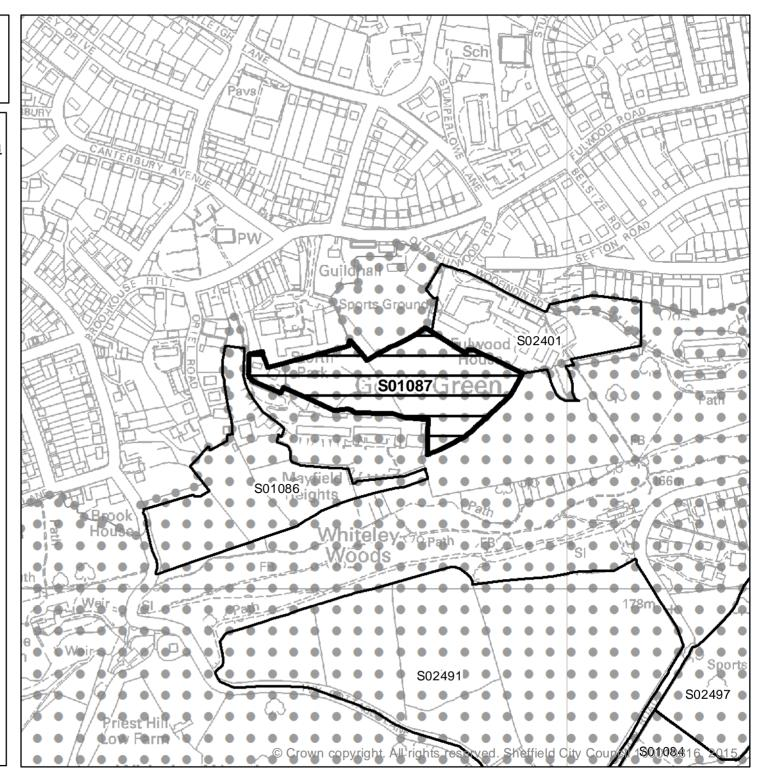
The suitability of sites in the Green Belt has <u>not</u> been assessed.

The SHLAA does <u>not</u> allocate land for housing development and does <u>not</u> make policy decisions on which sites should be developed.

Ward: Fulwood Site Reference: S01087 Address: Land to the south of Woofindin Road, Fulwood, Sheffield S10 Gross Area: 2.83ha



Scale: 1:5,000





Site Suggested to the Council in a Mix of Green Belt and Existing Urban Area

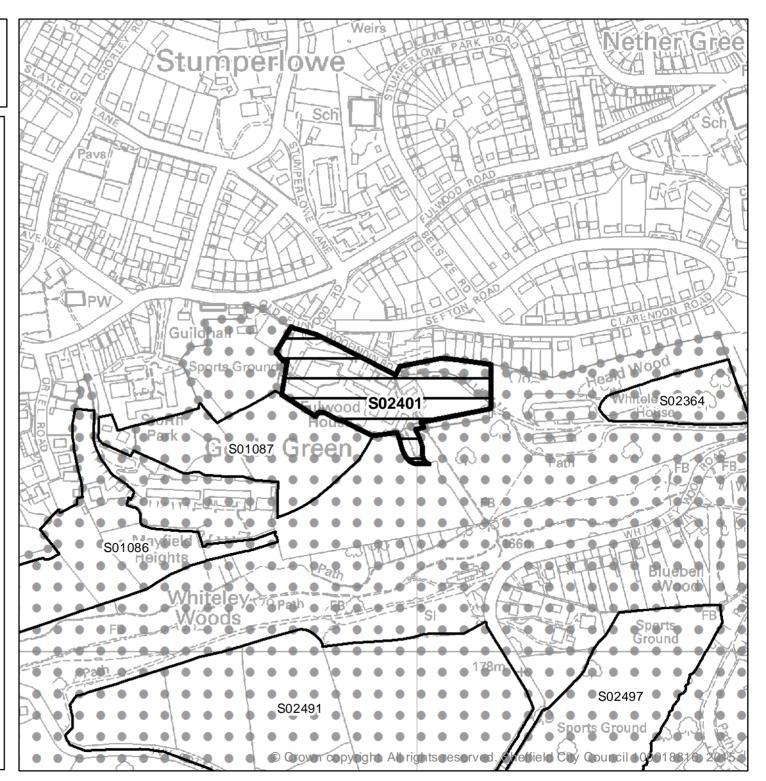
The suitability of sites in the Green Belt has <u>not</u> been assessed.

The SHLAA does <u>not</u> allocate land for housing development and does <u>not</u> make policy decisions on which sites should be developed.

Ward: Fulwood Site Reference: S02401 Address: Fulwood House, Old Fulwood Road, S10 3TH Gross Area: 2.49ha



Scale: 1:5,000





Site Suggested to the Council in a Mix of Green Belt and Existing Urban Area

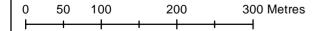
The suitability of sites in the Green Belt has <u>not</u> been assessed.

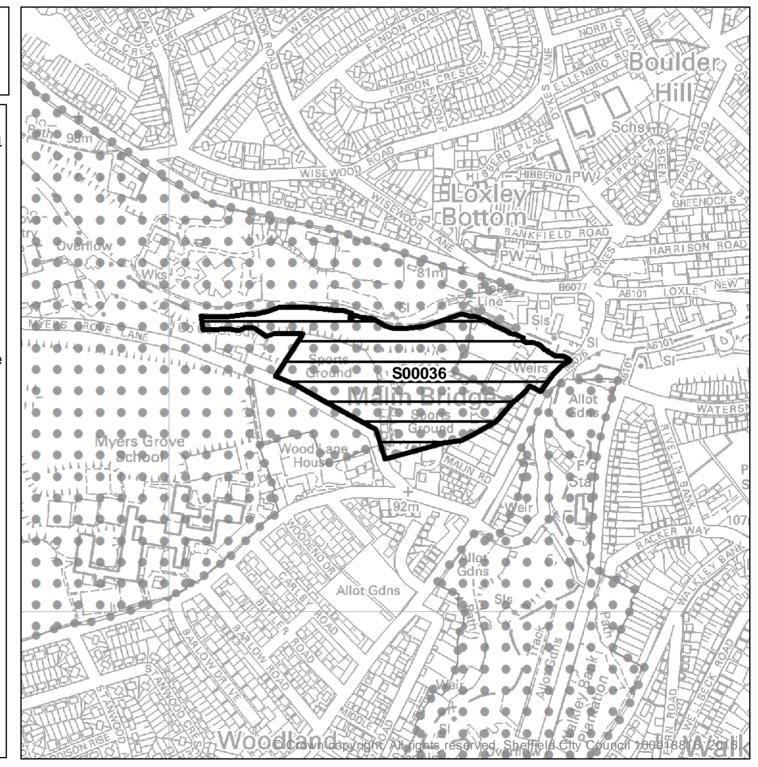
The SHLAA does <u>not</u> allocate land for housing development and does <u>not</u> make policy decisions on which sites should be developed.

Ward: Stannington Site Reference: S00036 Address: 22 Stannington Road, Malin Bridge Sports and Social Club and land to the side and rear, Sheffield S6 5FL Gross Area: 4.81ha



Scale: 1:5,000







Site Suggested to the Council in a Mix of Green Belt and Existing Urban Area

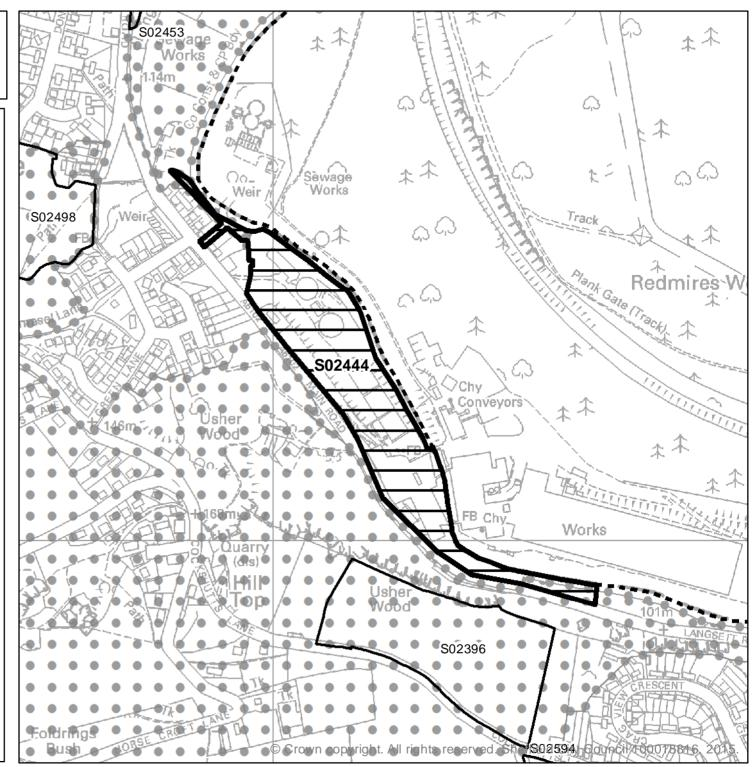
The suitability of sites in the Green Belt has <u>not</u> been assessed.

The SHLAA does <u>not</u> allocate land for housing development and does <u>not</u> make policy decisions on which sites should be developed.

Ward: Stocksbridge and Upper Don Site Reference: S02444 Address: Oughtibridge Mill, Main Road, Oughtibridge, Sheffield, S35 0DN Gross Area: 4.38ha



Scale: 1:5,000





Site Suggested to the Council in a Mix of Green Belt and Existing Urban Area

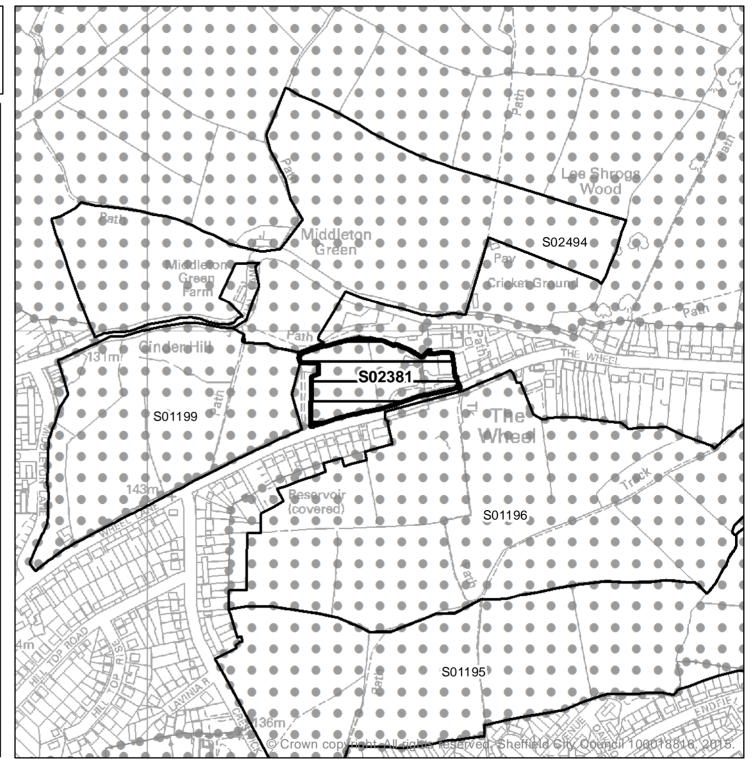
The suitability of sites in the Green Belt has <u>not</u> been assessed.

The SHLAA does <u>not</u> allocate land for housing development and does <u>not</u> make policy decisions on which sites should be developed.

Ward: West Ecclesfield Site Reference: S02381 Address: 348 The Wheel, sheffield, S35 9ZB Gross Area: 1.53ha



Scale: 1:5,000



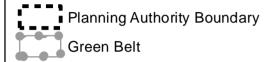


Site Suggested to the Council in a Mix of Green Belt and Existing Urban Area

The suitability of sites in the Green Belt has <u>not</u> been assessed.

The SHLAA does <u>not</u> allocate land for housing development and does <u>not</u> make policy decisions on which sites should be developed.

Ward: Woodhouse Site Reference: S02088 Address: Woodhouse East, Junction Road, Woodhouse, Sheffield S13 Gross Area: 6.36ha



Scale: 1:5,000

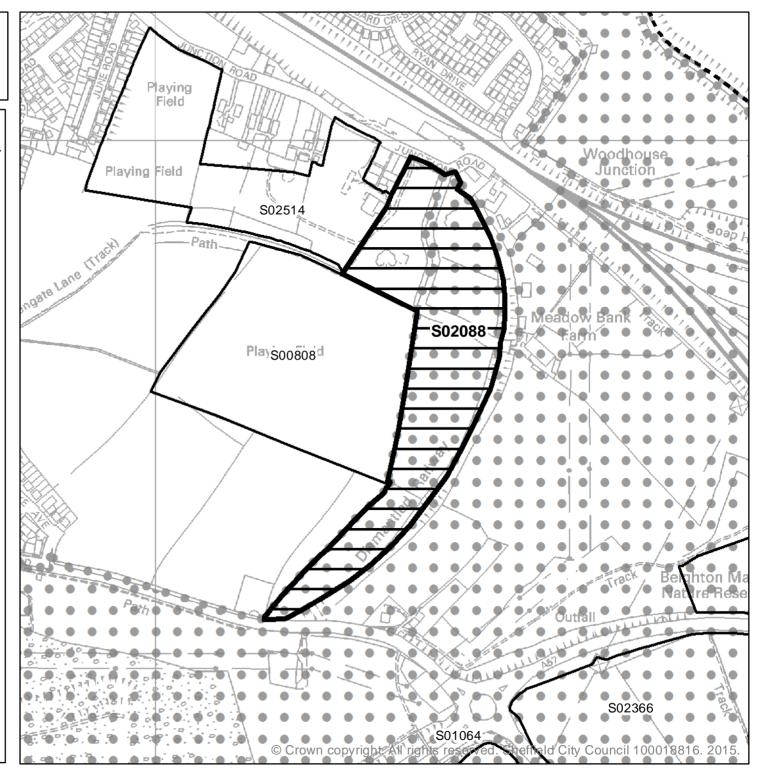


Table 4: Key to Planning Status

Status	Definition
Completed	Sites where all dwellings fully
	completed during 2014/15
Under construction	Sites with full planning permission
	that were actively under construction
	in summer 2015
Construction suspended	Sites with full planning permission
	where construction has started but
	where it had been suspended in
	summer 2015
Full permission not started (including	Sites with extant full planning
office to Residential Prior Notification	permission but where construction
approval)	had not started in summer 2015
Outline permission	Sites with extant outline planning
	permission
Proposed Local Plan Allocation	Proposed for housing allocation in the
	Draft Pre-submission City Policies
	and Sites document (2013)
Proposed Local Plan Allocation -	Sites where construction has started
construction suspended	but currently haltered, and proposed
	for housing allocation in the Draft Pre-
	submission City Policies and Sites
	document (2013)
Proposed Local Plan Allocation - full	Sites with full permission but where
permission not started	development has not yet started, and
	proposed for housing allocation in the
	Draft Pre-submission City Policies
	and Sites document (2013)
Proposed Local Plan Allocation -	Sites with extant outline planning
outline permission	permission, and proposed for housing
	allocation in the Draft Pre-submission
	City Policies and Sites document
	(2013)
Identified opportunity site	Sites assessed as being suitable for
	housing or sites that could become
	suitable in the future. They do not
	have planning permission for housing
	and are not proposed for housing
	allocation in the Local Plan.
Long Term Option – Green Belt or	Sites assessed as being unsuitable
Long Term Option	for housing, but allows for any future
	changes to the SHLAA assessment
	methodology or Local Plan policy,
	which could mean a site becomes
	suitable, and we know that there is a
	willing landowner.